ADDENDUM LA WAP—NOVEMBER 2019

Addendum 1. Modified components of Louisiana Wildlife Action Plan as part of minor revisions of 2019 to add 17 species of SGCN and update invasive species information.

revisions of 2017 to add 17 species of SOCIV and appeare invasive species information.		
Location in 2015	Modified Item	Addendum
Plan		Page Number
Chapter 4, pages	Species of Greatest Conservation Need: added 17	
62-74	SGCN, placed in tiers, amended research and survey	2
	needs, and amended conservation actions.	
Chapter 5, pages	Habitat Conservation: added newly listed SGCN to	23
103-403	associated habitat accounts.	
Chapter 6, pages	Invasive Species List: amended list and added a new	325
408-414	species.	
Chapter 6, pages	Tier 1 Invasive Species Accounts: updated maps and	336
416-456	nomenclature.	
Appendix I, pages	SGCN List: added 17 newly listed SGCN to list.	377
619-636		

6. Amphibians and Reptiles

One hundred thirty-nine species of amphibians and reptiles occur in Louisiana and its adjacent waters (Boundy and Carr 2017). However, Louisiana is unique among high-diversity states in that it has no endemic species. The greatest richness is in the Florida Parishes, east of the Mississippi River. St. Tammany Parish alone is home to 102 species. A secondary area of high richness is in the dissected uplands of central Louisiana. Areas with the lowest species richness include the coastal marshes and Mississippi River floodplain.

Twenty-two species of amphibians (14 salamanders, 8 anurans) and 46 species of reptiles (19 turtles, 6 lizards, 21 snakes) are considered SGCN by LDWF (2019). The Dusky Gopher Frog and the Ornate Chorus Frog are considered extirpated in Louisiana (last observed in 1967 and 1954, respectively), and follow-up surveys have been unable to relocate them at historical sites or potential sites (Siegel and Doody 1992, Thomas 1996, Leonard et al. 2003). All marine turtles occurring in Louisiana are federally and state listed: three of the five are endangered, and the Loggerhead Sea Turtle and Green Sea Turtle are threatened. U.S. Fish and Wildlife Service (USFWS) recovery plans have been developed for each (NMFS and USFWS 1991a, 1991b, 1992a, 1992b, 1993). Other federally-listed species include the Gopher Tortoise (USFWS 1990a), Ringed Map Turtle (USFWS 1986), Dusky Gopher Frog (USFWS 2001), Black Pinesnake (USFWS 2015), and the Louisiana Pinesnake (USFWS 2018).

a. Amphibian and Reptile SGCN

Common Name	Scientific Name	G-Rank	S-Rank		
Tier I	Tier I				
Louisiana Slimy Salamander	Plethodon kisatchie	G3G4	S1		
Four-toed Salamander	Hemidactylium scutatum	G5	S1		
Southern Crawfish Frog	Lithobates areolatus	G4	S1		
Tier II					
Small-mouthed Salamander	Ambystoma texanum	G5	S3		
Eastern Tiger Salamander	Ambystoma tigrinum	G5	S1		
Valentine's Southern Dusky Salamander	Desmognathus valentinei	G5	S1		
Webster's Salamander	Plethodon websteri	G3G4	S1		
Gulf Coast Mud Salamander	Pseudotriton montanus flavissimus	G5	S1		
Southern Red Salamander	Pseudotriton ruber vioscai	G5	S2		
Gulf Coast Waterdog	Necturus beyeri	G4	S3		
Ornate Chorus Frog	Pseudacris ornata	G5	SH		
Dusky Gopher Frog	Lithobates sevosus	G1	SH		
Tier III					
Spotted Dusky Salamander	Desmognathus conanti	G5	S4		

Southern Red-backed Salamander	Plethodon serratus	G5	S1
Southern Two-lined Salamander	Eurycea cirrigera	G5	S4
Three-lined Salamander	Eurycea guttolineata	G5	S4
Red River Mudpuppy	Necturus maculosus louisianensis	G5	S3
Strecker's Chorus Frog	Pseudacris streckeri	G5	S1
Eastern Spadefoot	Scaphiopus holbrookii	G5	S3
Hurter's Spadefoot	Scaphiopus hurterii	G5	S3
Southern Toad	Anaxyrus terrestris	G5	S3
Gray Treefrog	Hyla versicolor	G5	S4

Common Name	Scientific Name	G-Rank	S-Rank
Tier I			
Ringed Map Turtle	Graptemys oculifera	G2	S2
Pearl River Map Turtle	Graptemys pearlensis	G2G3	S3
Western Chicken Turtle	Deirochelys reticularia miaria	G5	S2
Ornate Box Turtle	Terrapene ornata	G5T5	S1
Black Pinesnake	Pituophis melanoleucus lodingi	G4T2T3	S1
Louisiana Pinesnake	Pituophis ruthveni	G2	S2
Eastern Diamond-backed Rattlesnake	Crotalus adamanteus	G4	S1
Texas Horned Lizard	Phrynosoma cornutum	G4G5	SX
Tier II			
Loggerhead Sea Turtle	Caretta caretta	G3	S1B, S3N
Green Sea Turtle	Chelonia mydas	G3T3	S1N
Kemp's Ridley Sea Turtle	Lepidochelys kempii	G1	S1B, S3N
Sabine Map Turtle	Graptemys sabinensis	G5T5	S3
Mississippi Diamond-backed Terrapin	Malaclemys terrapin pileata	G4T3Q	S3
Stripe-necked Musk Turtle	Sternotherus minor peltifer	G5	S1
Gopher Tortoise	Gopherus polyphemus	G3	S1
Common Rainbow Snake	Farancia erytrogramma	G4	S2
Northern Mole Kingsnake	Lampropeltis rhombomaculata	G5T5	S1S2
Gulf Saltmarsh Watersnake	Nerodia clarkii	G4	S3S4
Pine Woods Littersnake	Rhadinaea flavilata	G4	S1
Southeastern Crowned Snake	Tantilla coronata	G5	S1
Pygmy Rattlesnake	Sistrurus miliarius	G5	S2
Harlequin Coralsnake	Micrurus fulvius	G5	S2

Tier III			
Atlantic Hawksbill Sea Turtle	Eretmochelys imbricata	G3T3Q	SZ
Southern Painted Turtle	Chrysemys dorsalis	G5	S4
Gulf Coast Box Turtle	Terrapene carolina major	G5	S4
Alligator Snapping Turtle	Macrochelys temminckii	G3G4	S3
Smooth Softshell	Apalone mutica	G5	S3
Leatherback Sea Turtle	Dermochelys coriacea	G2	SZ
Ouachita Map Turtle	Graptemys ouachitensis	G5	S3
Razor-backed Musk Turtle	Sternotherus carinatus	G5	S4
Six-lined Racerunner	Aspidoscelis sexlineata	G5	S5
Western Slender Glass Lizard	Ophisaurus attenuatus	G5T5	S3
Eastern Glass Lizard	Ophisaurus ventralis	G5	S3
Southern Prairie Skink	Plestiodon septentrionalis obtusirostris	G5T5	S1
Coal Skink	Plestiodon anthracinus	G5	S3
Eastern Wormsnake	Carphophis amoenus	G5	S5
Western Wormsnake	Carphophis vermis	G5	S1
Common Watersnake	Nerodia sipedon	G5	S4
Eastern Ribbonsnake	Thamnophis saurita	G5	S4
Eastern Coachwhip	Coluber flagellum	G5	S4
Scarlet Kingsnake	Lampropeltis elapsoides	G5	S4
Eastern Milksnake	Lampropeltis triangulum	G5	S3
Scarletsnake	Cemophora coccinea	G5	S3
Flat-headed Snake	Tantilla gracilis	G5	S4
Timber Rattlesnake	Crotalus horridus	G4	S3S4
Eastern Hog-nosed Snake	Heterodon platirhinos	G5	S3
		·	

LDWF developed a set of ranking criteria that were applied to all SGCN. Once each SGCN had a total score, the interquartiles of the range of scores were determined and were used to separate the SGCN into three Tiers. Tier I SGCN should generally be prioritized over Tiers II and III.

b. Threats to Amphibians and Reptiles

As with other taxa, habitat fragmentation, degradation, and conversion resulting from development, agriculture, and transportation infrastructure serve as major stressors to many reptiles and amphibians. Magnitude of impact to these species is exacerbated by their limited mobility, which prevents escape to refugia. Annual movements undertaken between breeding and non-breeding habitats characteristic of some reptile and amphibian SGCN exposes individuals to vehicle strikes, Feral Cats, and other hazards. For those species associated with upland habitats, including open pine systems, incompatible habitat management practices such as fire suppression, roller-chopping, and bedding may be an issue. For coastal species, the impacts

of oil spills, SLR, and tropical cyclones may be locally devastating. Amphibians are vulnerable to many of the same threats that were discussed for other aquatic species (e.g., improper riparian zone management, climate change, etc.), with species in ephemeral wetlands and smaller streams most likely to be impacted. Over-collecting for the pet trade or for food has the potential to lead to or accelerate declines of long-lived turtle species. Wanton killing of snakes may be a significant source of mortality for some uncommon species such as Eastern Diamond-backed Rattlesnakes. So called "ghost traps" (i.e., derelict crab traps) are well known as a source of mortality for terrapins in some locations, and sea turtles are vulnerable to the impacts of by-catch in the absence of turtle-excluder devices (TEDs). Sandbar-nesting riverine turtles are vulnerable to human disturbance at nesting beaches, as well as nest flooding resulting from inopportune water releases upstream of such beaches. Red Imported Fire Ants (RIFA) are a serious threat to many terrestrial, adult amphibians and reptiles, as well as to the eggs and hatchlings of aquatic and terrestrial turtles. Some native species, such as Raccoons and Coyotes, are also a significant source of mortality for various life stages of some SGCN.

c. Amphibian Research and Survey Needs

- Determine population status and distribution in Louisiana via intensive, targeted surveys and conduct long-term monitoring of known populations to assess trends
- Investigate the use of eDNA technology to detect new locations and presence of imperiled amphibian species
- Investigate possible causes of declines, including monitoring for emerging diseases in Louisiana amphibian populations including, but not limited to, chytridiomycosis (via *Batrachochytrium dendrobatidis* or *B. salamandrivorans*), ranavirus, and Perkinsus-like organisms.

Small-mouthed Salamander

• Document breeding sites and survey historical sites.

Eastern Tiger Salamander

- Locate additional ephemeral ponds used for breeding.
- Conduct long-term monitoring of known breeding ponds.

Four-toed Salamander

• Locate additional sites with suitable habitat and ephemeral ponds used for breeding.

Valentine's Southern Dusky Salamander & Spotted Dusky Salamander

• Collect DNA samples to assess geographical boundaries between the two species.

Southern Red-backed Salamander

• Locate additional sites with suitable habitat.

Southern Two-lined Salamander & Three-lined Salamander

• Locate additional sites with suitable habitat.

Webster's Salamander

• Locate additional sites with suitable habitat.

Louisiana Slimy Salamander

• Locate additional sites with suitable habitat.

Gulf Coast Mud Salamander & Southern Red Salamander

• Locate additional sites with suitable habitat for these species.

Gulf Coast Waterdog & Red River Mudpuppy

• Locate additional sites with suitable habitat for these species.

Ornate Chorus Frog

• Conduct surveys of historical sites and suitable habitat to determine if the species is extirpated in Louisiana.

Strecker's Chorus Frog

• Conduct surveys of historical sites to clarify current status in Louisiana.

Eastern Spadefoot & Hurter's Spadefoot

• Locate additional breeding sites.

Southern Toad

• Locate additional sites with suitable habitat.

Gray Treefrog

• Collect DNA samples from unidentified frogs to determine geographical boundaries with Cope's Gray Treefrog.

Dusky Gopher Frog

• Locate suitable ponds for reintroduction or areas for the creation of ponds.

Southern Crawfish Frog

- Conduct long-term monitoring of known breeding ponds.
- Locate additional breeding ponds and potential reintroduction sites.

d. Amphibian Conservation Actions

- Implement habitat management recommendations of Partners in Amphibian and Reptile Conservation (PARC) (Bailey et al. 2006) to benefit amphibian SGCN whenever possible on LDWF managed lands, and promote the implementation of such recommendations on private property.
- Create and disseminate BMPs to land managers and private landowners.
- Implement and promote the use of BMPs and SMZs to maintain and restore habitat.
- Provide education and outreach to the general public, including land managers and private landowners.
- Develop BMPs for use in Environmental Permits, Scientific Research and Collecting Permits, and Section 7 Consultations.
- Address potential impacts to amphibians during Environmental Permit reviews.

Small-mouthed Salamander

• Work with partners and private landowners to conserve breeding habitat (Ephemeral Ponds).

Eastern Tiger Salamander

- Work with partners and private landowners to conserve breeding habitat (Ephemeral Ponds).
- Work with partners (DOTD, Parishes, etc.) to improve connectivity between breeding ponds (e.g., culverts and fences) to reduce mortality by vehicle strikes and facilitate gene flow.
- Investigate the creation of open-canopy ponds as a management tool.

Four-toed Salamander

• Work with partners and private landowners to conserve this species and suitable habitat.

Valentine's Southern Dusky Salamander & Spotted Dusky Salamander

- Limit or exclude livestock access to stream, spring, and seepage habitats.
- Avoid clearing or replacing natural vegetation along stream edges.
- Avoid altering flows and disturbing surrounding seepage areas.

Southern Red-backed Salamander

• Retain snags, logs, and other woody debris at known sites and in suitable habitat.

Southern Two-lined & Three-lined Salamander

- Promote connectivity among populations by restoring stream networks and terrestrial habitat conditions.
- Limit or exclude livestock access to stream, spring, and seepage habitats.
- Avoid clearing or replacing natural vegetation along stream edges.
- Avoid altering flows and disturbing surrounding seepage areas.

Webster's Salamander

• Work with partners and private landowners to conserve this species and suitable habitat.

Louisiana Slimy Salamander

• Retain snags, logs, and other woody debris at known sites and in suitable habitat.

Gulf Coast Mud Salamander & Southern Red Salamander

- Work with partners and private landowners to conserve this species and suitable habitat.
- Limit or exclude livestock access to stream, spring, and seepage habitats.
- Avoid clearing or replacing natural vegetation along stream edges.
- Avoid altering flows and disturbing surrounding seepage areas.

Gulf Coast Waterdog & Red River Mudpuppy

- Limit or exclude livestock access to stream, spring, and seepage habitats.
- Work with appropriate partners to address water quality issues in streams where occurrence is documented or suspected.
- Retain submerged, woody debris in occupied streams.

Ornate Chorus Frog

• Work with land managers and private landowners to conserve suitable habitat.

Strecker's Chorus Frog

• Work with land managers and private landowners to conserve this species and suitable habitat.

Eastern Spadefoot & Hurter's Spadefoot

• Work with land managers and private landowners to conserve this species and known breeding locations (Ephemeral Ponds).

Southern Toad

 Work with land managers and private landowners to conserve this species and suitable habitat

Gray Treefrog

• Work with land managers and private landowners to conserve this species and suitable habitat.

Dusky Gopher Frog

- Remove hardwoods from existing ponds in suitable habitat for reintroduction efforts.
- Investigate the creation of open-canopy ponds as a restoration tool.
- Explore opportunities with partners for propagation and reintroduction.

Southern Crawfish Frog

- Explore opportunities with partners for propagation and reintroduction.
- Work with land managers and private landowners to conserve this species and suitable habitat.

e. Reptile Research and Survey Needs

• Determine population status and distribution in Louisiana via intensive, targeted surveys and conduct long-term monitoring of known populations to assess trends.

 Investigate possible causes of decline, including monitoring for emerging diseases in Louisiana reptile populations including, but not limited to, snake fungal disease, upper respiratory tract disease (Gopher Tortoise), herpesvirus, etc.

Loggerhead Sea Turtle & Kemp's Ridley Sea Turtle

- Document occurrence and status of nesting activity.
- Assess beach habitat statewide for nesting suitability and prioritize areas for nesting surveys.
- Continue to collect and update data on the distribution of these species in state waters via coordination with WDP Biologists.
- Assess use and availability of vegetative habitat in coastal waters and near restored lands.

Green Sea Turtle, Atlantic Hawksbill Sea Turtle, & Leatherback Sea Turtle

• Continue to collect and update data on the distribution of these species in state waters via coordination with WDP Biologists, and incorporate sea turtle by-catch data into the WDP database to clarify status and distribution.

Southern Painted Turtle

• Determine nest site characteristics.

Gulf Coast Box Turtle

- Obtain DNA samples to compare species status with Three-toed Box Turtles.
- Conduct studies to determine population structure.

Riverine Turtles

- Determine the impact of submergence of sandbars due to water releases from upstream reservoirs on productivity of riverine turtles.
- Determine peak nesting times for riverine turtles in all major rivers to support efforts to minimize negative impacts to productivity from water releases.

Alligator Snapping Turtle

- Collect life history data necessary to construct life-history tables.
- Investigate impacts of commercial fisheries by-catch and continued recreational harvest on populations.

Smooth Softshell

• Conduct ecological studies of reproduction, nest success, and recruitment.

Ringed Map Turtle, Pearl River Map Turtle, Ouachita Map Turtle, & Sabine Map Turtle

- Generate population estimates via intensive mark-recapture (or mark-resight) surveys.
- Conduct ecological studies of reproduction, nest success, and recruitment.

Western Chicken Turtle

- Determine habitat preference and nesting ecology.
- Locate additional sites with suitable habitat.
- Determine habitat use, movements, and activity patterns via radio telemetry or other tracking technology.

Mississippi Diamond-Backed Terrapin

- Conduct nesting surveys and research to determine nesting ecology.
- Collect life history data necessary to construct life-history tables.
- Investigate active crab trap and ghost trap by-catch in areas known to have viable populations.
- Investigate methods to reduce capture in crab traps (i.e., By-catch Reduction Device (BRD) and/or to develop biodegradable panels to limit by-catch in ghost traps).

Ornate Box Turtle

- Conduct surveys of historical sites and suitable habitat to determine if the species is extirpated in Louisiana.
- Perform life history studies on extant populations, if rediscovered.
- Determine habitat use, movements, and activity patterns via radio telemetry.

Stripe-necked Musk Turtle

• Conduct surveys of historical sites and suitable habitat to determine current status and distribution in Louisiana.

Razor-backed Musk Turtle

• Determine the impacts of commercial harvest on populations.

Gopher Tortoise

- Investigate the feasibility of relocating isolated individuals to create and/or contribute to Minimum Viable and Support Populations.
- Determine the presence and distribution of Minimum Viable and Support Populations in Louisiana.
- Assess and monitor reproduction and recruitment.
- Assess nest depredation, including impacts of mammalian predators and RIFA.

Six-lined Racerunner

• Determine habitat use and requirements.

Western Slender Glass Lizard

• Determine habitat requirements and investigate the relationship between this species and grassy swales.

Eastern Glass Lizard

• Locate additional sites with suitable habitat.

Southern Prairie Skink

• Conduct surveys of historical sites and suitable habitat to clarify current status in Louisiana.

Coal Skink

• Determine habitat preferences.

Texas Horned Lizard

• Conduct surveys of historical sites and suitable habitat to determine if the species is extirpated in Louisiana.

Eastern Wormsnake

- Determine habitat use and requirements.
- Investigate and determine appropriate BMPs that would benefit this species.

Western Wormsnake

 Conduct surveys of historical sites and suitable habitat to determine current status and distribution in Louisiana.

Common Watersnake

• Locate additional sites with suitable habitat.

Eastern Ribbonsnake

• Locate additional sites with suitable habitat

Eastern Coachwhip

- Investigate movements, occupancy, and homerange size in fragmented versus large connected sites.
- Investigate occupancy in sites with various timber management regimes.
- Investigate and determine appropriate BMP's that would benefit this species.

Common Rainbow Snake

- Conduct surveys of historical sites and suitable habitat to determine current status and distribution in Louisiana.
- Conduct basic ecological studies.
- Determine best trapping methods for this species.

Eastern Hog-nosed Snake

• Determine limiting factors causing sharp declines for this species.

Scarlet Kingsnake

- Locate additional sites with suitable habitat.
- Determine best methods for detection and monitoring.

Eastern Milksnake

• Collect DNA samples to determine geographical boundaries with Western Milksnakes.

Northern Mole Kingsnake

• Conduct surveys of historical sites and suitable habitat, particularly in the eastern portion of the range, to clarify current status.

Gulf Saltmarsh Watersnake

• Conduct basic ecological studies for this species.

Scarletsnake

- Locate additional sites with suitable habitat.
- Determine best methods for detection and monitoring.

Flat-headed Snake

- Locate additional sites with suitable habitat.
- Determine best methods for detection and monitoring.

Black Pinesnake

• Conduct surveys of historical sites and suitable habitat to determine current status in Louisiana

Louisiana Pinesnake

- Research nesting ecology, nest success, and other basic life-history factors.
- Determine best methods for detection and monitoring.
- Determine the extent to which ROWs are used and the condition of snakes using ROWs.
- Investigate impacts of timber harvesting practices on this species, particularly roller chopping.
- Investigate the impacts of various land uses on this species.

Pine Woods Littersnake

- Conduct ecological studies to determine basic life-history traits.
- Determine best methods for detection and monitoring.

Southeastern Crowned Snake

- Conduct ecological studies to determine basic life-history traits.
- Determine limiting factors contributing to the range contraction observed for this species.

Harlequin Coral Snake

• Conduct surveys of historical sites and suitable habitat to determine current status of this species in Louisiana.

Eastern Diamond-backed Rattlesnake

• Conduct surveys of historical sites and suitable habitat to determine current status of this species in Louisiana.

Timber Rattlesnake

• Determine limiting factors contributing to documented declines for this species.

Pygmy Rattlesnake

• Locate additional sites with suitable habitat for this species.

f. Reptile Conservation Actions

- Implement habitat management recommendations of Partners in Amphibian and Reptile Conservation (PARC) (Bailey et al. 2006) to benefit reptile SGCN whenever possible on LDWF managed lands, and promote the implementation of such recommendations on private property.
- Create and disseminate BMPs to land managers and private landowners.
- Develop BMPs for use in Environmental Permits, Scientific Research and Collecting Permits, and Section 7 Consultations.
- Work with land managers, private landowners, and appropriate entities to use BMPs to conserve habitat.
- Provide education and outreach to the general public, including land managers and private landowners.
- Partner with DOTD to provide road crossings, where feasible and necessary, to limit road mortality.
- Address potential impacts to reptiles during Environmental Permit reviews.

<u>Loggerhead Sea Turtle, Kemp's Ridley Sea Turtle, Green Sea Turtle, Atlantic Hawksbill Sea Turtle, & Leatherback Sea Turtle</u>

- Promote the use of TEDs.
- Protect and restore Louisiana Beach habitat, especially documented and potential nesting beaches.

- Promote stewardship activities to improve and maintain habitat quality of Louisiana beaches.
- For Loggerhead Sea Turtles and Kemp's Ridley Sea Turtles, require mitigation measures during dredging operations near where females aggregate prior to breeding, particularly areas west of the mouth of the Mississippi River.
- Outlaw intentional release of helium-filled balloons.
- Promote the use of sea turtle-friendly lighting during the nesting season.

Southern Painted Turtle

- Retain emergent and submerged woody debris.
- Conserve suitable nesting areas around known populations.

Gulf Coast Box Turtle

• Work with land managers and private landowners to conserve habitat for this species.

Alligator Snapping Turtle

- Work with Government Agencies to supplement local populations through headstarting and restocking efforts as needed.
- Control nest predators, including RIFA, in known nesting areas.
- Retain riparian buffers as well as emergent and submerged woody debris.
- Discourage winter drawdowns to increase hatchling survival.
- Promote a recreational harvest check system and require commercial fishermen to report by-catch landings.

Smooth Softshell, Ringed Map Turtle, Pearl River Map Turtle, Ouachita Map Turtle, & Sabine Map Turtle

- Work with partners to protect/restore sandbars in Louisiana rivers.
- Control exotic plants and animals on sandbars.
- Restrict or outlaw the use of ORVs on sandbars and in streams, particularly the practice of "mud-riding" through streambeds.
- Partner with USACE to reduce the impacts of dredging and channelization on sandbarnesting turtles.
- Work with the Scenic Rivers Program and other partners to minimize the impacts of gravel mining on sandbar-nesting turtles.
- Work with appropriate entities to promote adequate water quality measures and address potential issues.
- Retain emergent and submerged woody debris (subsidize if warranted) and provide education and outreach regarding the importance of this habitat component.

- Work with USACE, Sabine River Authority (SRA), and other appropriate partners to time the regulation of water levels to minimize impacts to nesting turtles.
- For the Smooth Softshell and Sabine Map Turtle, work with Toledo Bend staff to manage water levels in a manner compatible with sandbar-nesting turtles.

Western Chicken Turtle

- Locate and protect ephemeral wetlands and surrounding suitable nesting areas.
- Incorporate adjacent uplands into wetland protection and restoration efforts.
- Implement BMPs to benefit this species, particularly the elimination of bedding during silvicultural operations.

Mississippi Diamond-backed Terrapin

- Conserve and restore Coastal Dune Grassland/Coastal Dune Shrub Thicket to ensure availability of adequate nesting sites.
- Remove derelict crab traps from coastal waters to limit incidental mortality.
- Promote, and if possible, require the use of TEDS on crab traps.

Ornate Box Turtle

• Conserve, restore, provide, and promote stewardship of Coastal Prairie.

Stripe-necked Musk Turtle

- Retain emergent and submerged woody debris.
- Work with appropriate entities to promote adequate water quality measures and address potential issues.

Razor-backed Musk Turtle

- Retain emergent and submerged woody debris.
- Work with appropriate entities to promote adequate water quality measure and address potential issues.

Gopher Tortoise

- Work with land managers and private landowners to manage habitat for the benefit of the species.
- Maintain and restore open pine habitat, especially through the use of prescribed fire.
- Continue to partner with the Rangewide Gopher Tortoise Working Group.
- Provide education and outreach on conserving upland pine habitats.

- Provide education and outreach on Gopher Tortoises and the importance of leaving individuals in native habitat.
- Develop a Gopher Tortoise Management Plan for Louisiana.
- Develop a comprehensive "waif" tortoise plan for the state.
- Translocate isolated individuals to known areas of lower concentrations to bolster reproduction; provide health assessments prior to translocations.
- Implement predator control and assess nest depredation in important areas as needed.

Six-lined Racerunner

• Work with land managers and private landowners to conserve habitat for this species.

Western Slender Glass Lizard

• Conserve and restore Longleaf Pine habitats, Coastal Prairies, and Cheniers, including restoration and management of native grasses.

Eastern Glass Lizard

• Manage for marsh-upland transitional ecotone with tall grass (especially at Grand Isle and Big Branch Marsh NWR).

Southern Prairie Skink

• Work with land managers and private landowners to conserve habitat for this species.

Coal Skink

• Work with land managers and private landowners to conserve habitat for this species.

Texas Horned Lizard

• Work with land managers and private landowners to conserve habitat for this species, if extant in Louisiana.

Eastern Wormsnake

• Conserve and restore Bottomland Hardwood Forests and other closed-canopy forested habitats.

Western Wormsnake

• Conserve and restore Bottomland Hardwood Forests and other closed-canopy forested habitats.

Common Watersnake

- Retain emergent and submerged woody debris.
- Work with appropriate entities to promote adequate water quality measures and address potential issues.

Eastern Ribbonsnake

• Work with land managers and private landowners to conserve habitat for this species.

Eastern Coachwhip

• Manage and restore open-pine habitats for this species.

Common Rainbow Snake

• Maintain riparian buffers near large streams and rivers.

Eastern Hog-nosed Snake

• Work with partners and private landowners to conserve corridors between fragmented forest tracts.

Scarlet Kingsnake

• Work with land managers and private landowners to conserve habitat for this species.

Eastern Milksnake

• Work with partners and private landowners to conserve corridors between fragmented forest tracts.

Northern Mole Kingsnake

• Manage and restore open-pine habitats, particularly within the eastern historical range of this species.

Gulf Saltmarsh Watersnake

• Conserve and restore Coastal Mangrove-Marsh Shrublands, Brackish Marsh, Salt Marsh, and Barrier Islands

Scarletsnake

• Work with land managers and private landowners to manage and restore open-pine habitat for this species.

Flat-headed Snake

• Work with land managers and private landowners to manage and restore open-pine habitat for this species.

Black Pinesnake

- Manage and restore open-pine habitat within the historical range of this species.
- Discourage bedding and stump removal during silvicultural operations.

Louisiana Pinesnake

- Maintain and restore open-pine habitat within the species' range especially through the use of prescribed fire.
- Continue to partner with the Louisiana Pinesnake Working Group.
- Work with zoos on reintroduction projects.
- Work with landowners to manage habitat for the benefit of the species.

Pine Woods Littersnake

• Work with land managers and private landowners to conserve habitat for this species.

Southeastern Crowned Snake

• Maintain hardwood areas within open-pine habitats within this species' range.

Harlequin Coral Snake

• Work with land managers and landowners to conserve habitat for this species, if extant in Louisiana.

Eastern Diamond-backed Rattlesnake

- Work with land managers and private landowners to manage and restore open-pine habitats
- Provide public education and outreach about rattlesnakes.

<u>Timber Rattlesnake</u>

- Provide public education and outreach about rattlesnakes.
- Promote corridors linking Bottomland Hardwood Forest fragments.
- Consider patch size needs of this species during development of timber prescriptions and construction of transportation infrastructure.

Pygmy Rattlesnake

- Provide public education and outreach about rattlesnakes.
- Work with land managers and private landowners to conserve habitat for this species.

This Page Intentionally Left Blank

B. Habitat Accounts

1. Forests


a. Barrier Island Live Oak Forest

Rarity Ranks: S1/G1Q **Synonyms:** Maritime Forest

Ecological Systems: CES203.513 Mississippi Delta Maritime Forest

General Description:

Grand Isle is Louisiana's only Barrier Island that supports a forested community. This forest is restricted to interior portions of Grand Isle, where it is sufficiently buffered from the harsh shoreline environment. Trees in Barrier Island Live Oak Forests can exhibit the effects of saltwater spray and wind, having a stunted appearance and leaning away from the prevailing wind (West 1938, Brown 1930). This community is impacted by development, invasive species, vehicle traffic, clearing of understory vegetation, and habitat fragmentation. Conservation of this system is imperative to the survival of Neotropical migratory birds, which use this habitat for stopover during migration.



Barrier Island Live Oak Forest: Characteristic Plant Species	
Live Oak Quercus virginiana	
Sugarberry	Celtis laevigata
Yaupon	Ilex vomitoria
Toothache Tree	Zanthoxylum clava-herculis

Current Extent and Status:

Barrier Island Live Oak Forest is restricted to Grand Isle where it occupies a small area (approximately 40 acres). This habitat probably occupied less than 1,000 acres, perhaps closer to 500 acres historically. Most of its historical extent has been destroyed by residential and commercial development. The Nature Conservancy's (TNC) Lafitte Woods Preserve protects approximately 40 acres of this forest type.



Barrier Island Live Oak Forest: SGCN (18)		
Non-crustacean Arthropods (1)		
Monarch	Danaus plexippus	
Reptiles (1)	•	
Eastern Glass Lizard	Ophisaurus ventralis	
	•	
Birds (16)		
Chuck-will's-widow	Antrostomus carolinensis	
Chimney Swift	Chaetura pelagica	
Yellow-Throated Vireo	Vireo flavifrons	
Warbling Vireo	Vireo gilvus	
Wood Thrush	Hylocichla mustelina	
Worm-eating Warbler	Helmitheros vermivorum	
Louisiana Waterthrush	Parkesia motacilla	
Golden-winged Warbler	Vermivora chrysoptera	
Prothonotary Warbler	Protonotaria citrea	
Swainson's Warbler	Limnothlypis swainsonii	
Kentucky Warbler	Geothlypis formosa	
American Redstart	Setophaga ruticilla	

Hooded Warbler	Setophaga citrina
Cerulean Warbler	Setophaga cerulea
Yellow-throated Warbler	Setophaga dominica
Painted Bunting	Passerina ciris

Threats Affecting Habitat:

Historically important threats such as residential and commercial development are of minor importance now as most of the remaining acreage is protected. Remaining examples of this habitat are threatened by disturbance by humans, invasive plants, subsidence, hurricanes, and sea level rise (SLR).

Barrier Island Live Oak Forest Threats Assessment:			
1st Level Threat	Scope	Severity	Impact
Residential/Commercial Development	Small	Extreme	Low
Agriculture/Aquaculture	N/A	N/A	N/A
Energy Production & Mining	Small	Extreme	Low
Transportation & Service Corridors	Small	Extreme	Low
Biological Resource Use	N/A	N/A	N/A
Human Intrusion/Disturbance	Pervasive	Serious	High
Natural System Modification	Pervasive	Serious	High
Invasive & other Problematic Species	Large	Moderate	Medium
Pollution	Large	Slight	Low
Geological Events	Pervasive	Moderate	Medium
Climate Change & Severe Weather	Pervasive	Slight	Low
Overall Calculated Threat Impact: Medium			

Habitat Research Needs/Conservation Actions:

- 1. Partner with Non-Governmental Organizations (NGOs), state and federal agencies, industry, and private landowners to promote conservation of remaining Barrier Island Live Oak Forest and to promote and facilitate removal of invasive plant and animal species.
- 2. Support reforestation on Grand Isle to expand this habitat type.
- 3. Promote propagation and planting of coastal ecotypes of Live Oak, Toothache Tree, and other native species on Grand Isle.
- 4. Support Coastal Protection and Restoration Authority (CPRA), Coastal Wetlands Planning, Protection, and Restoration Act (CWPPRA), Louisiana Coastal Area Program (LCA), U.S. Army Corps of Engineers (USACE), Louisiana Department of Natural Resources (LDNR), and other partner efforts for shoreline stabilization and habitat restoration.

HABITAT CONSERVATION LA WAP—NOVEMBER 2019

b. Batture Forest

Rarity Rank: S3/G4G5

Synonyms: Riverfront Pioneer Forest, Cottonwood-Willow Forest *Ecological Systems:* CES203.190 Mississippi River Riparian Forest

CES203.512 Lower Mississippi River Bottomland and Floodplain

Forest

CES203.489 East Gulf Coastal Plain Large River Floodplain Forest

CES203.065 Red River Large Floodplain Forest

CES203.488 West Gulf Coastal Plain Large River Floodplain Forest

General Description:

Batture Forest develops on the slope between the natural (or man-made) levee crest and major streams/rivers. Batture areas are periodically scoured when river levels rise, and depending on sediment particle size, new sediment may be deposited when river levels fall. Historically, meandering rivers naturally shifted laterally (a process now inhibited by man-made levees and water control structures) via sediment erosion. As a river shifted course, the distance between the Batture and river channel increased, allowing the Batture Forest to undergo succession into other Bottomland Hardwood Forest associations. In large rivers such as the Mississippi, the area between the man-made levee and the river channel remains unstable and thus supports a Batture Forest containing early successional plant species.



Batture Forest along the Mississippi River, West Feliciana Parish.

Batture Forest: Characteristic Plant Species	
Boxelder	Acer negundo
Silver Maple	Acer saccharinum
Lead Plant	Amorpha fruticosa
Buttonbush	Cephalanthus occidentalis
Swamp Privet	Forestiera acuminata
American Sycamore	Platanus occidentalis
Eastern Cottonwood	Populus deltoides
Sandbar Willow	Salix interior
Black Willow	Salix nigra

Current Extent and Status:

Batture Forest occurs primarily along the Mississippi River but also along the Atchafalaya, Red, Ouachita, Pearl, and other large rivers. The acreage and number of intact sites is unknown. Substantial portions of the Atchafalaya Basin may support forest that is referable to this habitat.



Batture Forest SGCN (41)	
Reptiles (11)	
Alligator Snapping Turtle	Macrochelys temminckii
Smooth Softshell	Apalone mutica
Ringed Map Turtle	Graptemys oculifera
Ouachita Map Turtle	Graptemys ouachitensis
Sabine Map Turtle	Graptemys sabinensis
Pearl River Map Turtle	Graptemys pearlensis
Southern Painted Turtle	Chrysemys dorsalis
Gulf Coast Box Turtle	Terrapene carolina major
Eastern Work Snake	Carphophis amoenus
Eastern Ribbonsnake	Thamnophis saurita
Eastern Milksnake	Lampropeltis triangulum
Amphibians (2)	

Small-mouthed Salamander	Ambystoma texanum
Gray treefrog	Hyla versicolor
Birds (19)	
Wood Stork	Mycteria americana
Little Blue Heron	Egretta caerulea
Swallow-tailed Kite	Elanoides forficatus
Bald Eagle	Haliaeetus leucocephalus
American Woodcock	Scolopax minor
Chuck-will's-widow	Antrostomus carolinensis
Chimney Swift	Chaetura pelagica
Yellow-throated Vireo	Vireo flavifrons
Warbling Vireo	Vireo gilvus
Wood Thrush	Hylocichla mustelina
Worm-eating Warbler	Helmitheros vermivorum
Louisiana Waterthrush	Parkesia motacilla
Prothonotary Warbler	Protonotaria citrea
Swainson's Warbler	Limnothlypis swainsonii
Kentucky Warbler	Geothlypis formosa
American Redstart	Setophaga ruticilla
Hooded Warbler	Setophaga citrina
Painted Bunting	Passerina ciris
Rusty Blackbird	Euphagus carolinus
Mammals (7)	
Southeastern Myotis	Myotis austroriparius
Big Brown Bat	Eptesicus fuscus
Rafinesque's Big-eared Bat	Corynorhinus rafinesquii
Eastern Pipistrelle	Perimyotis subflavus
Bachman's Fox Squirrel	Sciurus niger bachmani
Ringtail	Bassariscus astutus
Long-tailed Weasel	Mustela frenata
Plants (2)	
Square-stem Monkeyflower	Mimulus ringens
Western Umbrella Sedge	Fuirena simplex var. aristulata

Threats Affecting Habitat:

Batture Forests occurring along large rivers are restricted to narrow corridors by operation of man-made levees (natural system modification). This habitat is threatened by human-related disturbance from several sources, and by invasive plants and animals.

HABITAT CONSERVATION LA WAP—NOVEMBER 2019

Batture Forest Threats Assessment:			
1st Level Threat	Scope	Severity	Impact
Residential/Commercial Development	Small	Serious	Low
Agriculture/Aquaculture	Restricted	Extreme	Medium
Energy Production & Mining	Restricted	Moderate	Low
Transportation & Service Corridors	Restricted	Extreme	Medium
Biological Resource Use	Small	Serious	Low
Human Intrusion/Disturbance	Small	Slight	Low
Natural System Modification	Pervasive	Serious	High
Invasive & other Problematic Species	Pervasive	Moderate	Medium
Pollution	Slight	Pervasive	Low
Geological Events	N/A	N/A	N/A
Climate Change & Severe Weather	N/A	N/A	N/A
Overall Calculated Threat Impact: Medium			

Habitat Research Needs/Conservation Actions:

- 1. Conduct inventory of this habitat type, especially in the Atchafalaya Basin.
- 2. Work with USACE, local levee boards, city planning commissions and local conservation groups to promote development of Batture Forest reserves to retain natural qualities and to provide education on the importance of this habitat for both resident and migratory wildlife.
- 3. Work with the Louisiana Department of Environmental Quality (LDEQ), the Environmental Protection Agency (EPA), and other federal and state agencies to fill data gaps concerning ecological system processes and water quality/discharge impacts on this habitat.
- 4. Work with USACE to minimize impacts of dredging and water discharges in Batture Forest.
- 5. Promote the maintenance and restoration of natural hydrologic regimes.

c. Bayhead Swamp (Including Forested Seep)

Rarity Rank: S3/G3?


Synonyms: Baygall, Reed Brake, Acid Seep Forest, Spring-Head, Green-Head

Ecological Systems: CES203.505 Southern Coastal Plain Seepage Swamp and Baygall

CES203.372 West Gulf Coastal Plain Seepage Swamp and Baygall

General Description:

Bayhead Swamp and Forested Seep are described as distinct communities in LNHP (2009). In this treatment, Forested Seep is included within the concept of Bayhead Swamp. Bayhead Swamps are forested wetlands occupying acidic, often seepage-influenced, areas embedded in pine woodlands and savannas of the coastal plain ecoregions. Soils are often saturated and spongy even during dry periods. The flora of Bayhead Swamps includes several broad-leaved evergreen trees and shrubs such as Sweetbay Magnolia and Red Bay. Several ferns and living peat moss (*Sphagnum*) are often conspicuous in the understories of Bayhead Swamps. Landscape position can vary from broad depressions or small stream bottoms in flatwoods to narrow stream valleys in hilly terrain, sometimes even occurring on upper slopes. Bayhead Swamps are typically flanked by fire-dependent pine systems and often serve as natural fire breaks. The up-slope edges of Bayhead Swamps historically experienced fire and likely support species to which a fire-frequent edge is important. These forests naturally vary from a few acres to more than 100 acres in size (Brooks et al 1993, Smith 1996).



30

Bayhead Swamp: Characteristic Plants	
White Titi	Cyrilla racemiflora
Fetterbush	Lyonia lucida
Sweetbay Magnolia	Magnolia virginiana
Swamp Blackgum	Nyssa biflora
Cinnamon Fern	Osmunda cinnamomea
Royal Fern	Osmunda regalis
Red Bay	Persea palustris
Laurel Greenbrier	Smilax laurifolia
Pondcypress	Taxodium ascendens (EGCP)
Baldcypress*	Taxodium distichum
Poison Sumac	Toxicodendron vernix
Possumhaw	Viburnum nudum
Netted Chain Fern	Woodwardia areolata

^{*} Baldcypress is characteristic of Bayhead Swamps (Forested Seeps) in the Upper West Gulf Coastal Plain and northern portions of the West Gulf Coastal Plain, where it can occur with seepage on middle and upper slopes. Baldcypress is not a typical component of this habitat elsewhere in the state.

Current Extent and Status:

Bayhead Swamps are associated with geologically older landscapes generally supporting a pine-dominated matrix. Historically these forested wetlands are estimated to have occupied 100,000 to 500,000 acres, with 25-50% of the original cover currently remaining (Smith 1993). High-quality Bayhead Swamps are fairly easy to find on conservation areas and private lands rangewide.



Bayhead Swamp SGCN (54)	
Crustaceans (1)	•
Flatnose Crawfish	Procambarus planirostris
Non-crustacean Arthropods (12)	•
Texas Emerald	Somatochlora margarita
Texas Forestfly	Amphinemura texana
Louisiana Needlefly	Leuctra szczytkoi

Schoolhouse Springs Net-spinning Caddisfly	Diplectrona rossi
Morse's Net-spinning Caddisfly	Cheumatopsyche morsei
Holzenthal's Philopotamid Caddisfly	Chimarra holzenthali
Spring-loving Psiloneuran Caddisfly	Agarodes libalis
Schoolhouse Springs Purse Casemaker Caddisfly	Hydroptila ouachita
Hydroptilad Caddisfly	Hydroptila poirrieri
Pepper and Salt Skipper	Amblyscirtes hegon
Arogos Skipper	Atrytone arogos
Monarch	Danaus plexippus
Amphibians (2)	
Southern Dusky Salamander	Desmognathus auriculatus
Gulf Coast Mud Salamander	Pseudotriton montanus flavissimus
Reptiles (2)	
Gulf Coast Box Turtle	Terrapene carolina major
Eastern Ribbonsnake	Thamnophis saurita
Birds (9)	
American Woodcock	Scolopax minor
Yellow-throated Vireo	Vireo flavifrons
Wood Thrush	Hylocichla mustelina
Prothonotary Warbler	Protonotaria citrea
Swainson's Warbler	Limnothlypis swainsonii
Kentucky Warbler	Geothlypis formosa
Hooded Warbler	Setophaga citrina
Painted Bunting	Passerina ciris
Rusty Blackbird	Euphagus carolinus
Mammals (8)	
Southeastern Shrew	Sorex longirostris
Southeastern Myotis	Myotis austroriparius
Big Brown Bat	Eptesicus fuscus
Eastern Pipistrelle	Perimyotis subflavus
Rafinesque's Big-eared Bat	Corynorhinus rafinesquii
Bachman's Fox Squirrel	Sciurus niger bachmani
Golden Mouse	Ochrotomys nuttalli
Long-tailed Weasel	Mustela frenata
Plants (20)	
Baygall Caric Sedge	Carex venusta
Birdbill Spike Grass	Chasmanthium ornithorhynchum

Black Titi	Cliftonia monophylla
Bog Moss	Mayaca fluviatilis
Bog Spicebush	Lindera subcoriacea
Canby's Bulrush	Schoenoplectus etuberculatus
Louisiana Quillwort	Isoetes louisianensis
Millet Beak Sedge	Rhynchospora miliacea
Myrtle Holly	Ilex myrtifolia
Northern Burmannia	Burmannia biflora
Odorless Bayberry	Morella inodora
Rooted Spike Sedge	Eleocharis radicans
Sarvis Holly	Ilex amelanchier
Sessile-leaf Bellwort	Uvularia sessilifolia
Swamp-forest Beak Sedge	Rhynchospora decurrens
Texas Screwstem	Bartonia texana
Texas Trillium	Trillium texanum
Threeway Sedge	Dulichium arundinaceum
Tussock Sedge	Carex stricta
Yellowroot	Xanthorhiza simplicissima

Threats Affecting Habitat:

Soil and canopy disturbances associated with timber harvesting, mineral extraction, and other sources occasionally affect this habitat. The most serious threat comes from invasive species, especially Feral Hogs. Climate change is a potential threat to this habitat, if precipitation decreases, which could lead to drying of some occurrences.

Bayhead Swamp/Forested Seep Threats Assessment:			
1st Level Threat	Scope	Severity	Impact
Residential/Commercial Development	Small	Slight	Low
Agriculture/Aquaculture	Small	Extreme	Low
Energy Production & Mining	Restricted	Moderate	Low
Transportation & Service Corridors	Restricted	Moderate	Low
Biological Resource Use	Restricted	Serious	Medium
Human Intrusion/Disturbance	Small	Slight	Low
Natural System Modification	Restricted	Slight	Low
Invasive & other Problematic Species	Pervasive	Serious	High
Pollution	Small	Slight	Low
Geological Events	N/A	N/A	N/A
Climate Change & Severe Weather	Large	Slight	Low
Overall Calculated Threat Impact: Medium			

Habitat Research Needs/Conservation Actions:

1. Encourage landowners and managers to utilize Bayhead Swamps as fire breaks and to not install fire lines around them, to expose edges to fire.

2. Provide funding for control of Feral Hogs in Bayhead Swamps, and for control of invasive plants such as Chinese Privet (*Ligustrum sinense*) and Chinese Tallow Tree (*Triadica sebifera*).

d. Bottomland Hardwood Forest

Rarity Rank: S4/G4G5

Synonyms: Mixed Bottomland Hardwoods, Broad Stream Margins, Hardwood Bottoms *Ecological Systems:* CES203.512 Lower Mississippi River Bottomland and Floodplain

Forest

CES203.489 East Gulf Coastal Plain Large River Floodplain Forest

CES203.065 Red River Large Floodplain Forest

CES203.488 West Gulf Coastal Plain Large River Floodplain Forest

General Description:

Bottomland Hardwood Forests are forested alluvial wetlands occupying broad floodplain areas. These forests are found throughout Louisiana, and are the predominant natural community type of the Mississippi River Alluvial Plain (MRAP) ecoregion. Bottomland Hardwood Forests are characterized and maintained by a natural hydrologic regime of alternating wet and dry periods generally following seasonal flooding events. They are important natural communities for maintenance of water quality, providing a productive habitat for a variety of fish and wildlife species, and regulating flooding and stream recharge (LNHP 2009). Unlike many coastal stopover sites, Neotropical migratory birds utilize Bottomland Hardwood Forests as "full-service hotels", which provide food, water, and shelter during their perilous journey (Mehlman *et al.* 2005). In general, forested floodplain habitats are mixtures of broadleaf deciduous, needleleaf deciduous, and evergreen trees and shrubs. Bottomland Hardwood Forests contain a number of species which can be aggregated into specific associations based on environmental factors such as physiography, topography, soils, and moisture regime (Allen 1997, The Nature Conservancy 2004).



The following are three associations recognized by the Louisiana Natural Heritage Program (LNHP) in Bottomland Hardwood Forests of Louisiana (LNHP 2009):

1). Overcup Oak-Water Hickory Bottomland Hardwood Forest

Overcup Oak and Water Hickory are codominants of this floodplain forest which occurs on low-lying poorly drained flats, sloughs in backwater basins, and on low ridges with clay soils that are subject to inundation. Inundated or saturated soils are generally present for a major portion of the growing season. This community type has a long successional stage.

Overcup Oak-Water Hicko	ry Bottomland Hardwood Forest: Characteristic Plants
Water Hickory	Carya aquatica
Swamp Privet	Forestiera acuminata
Waterlocust	Gleditsia aquatica
Planertree	Planera aquatica
Overcup Oak	Quercus lyrata
Nuttall Oak	Quercus texana
Red Grape	Vitis palmata

2). Hackberry-American Elm-Green Ash Bottomland Hardwood Forest

This community occurs in floodplains of major rivers on low ridges, flats and sloughs in first bottoms (portions of floodplains nearest to rivers, immediately behind natural levees). Soils are seasonally inundated or saturated periodically for 1 to 2 months during the growing season.

Hackberry-American Elm-Green Ash Bottomland Hardwood Forest: Characteristic Plants	
Water Hickory	Carya aquatica
Sugarberry (Hackberry)	Celtis laevigata
Green Ash	Fraxinus pennsylvanica
Honeylocust	Gleditsia triacanthos
American Elm	Ulmus americana

3). Sweetgum-Water Oak Bottomland Hardwood Forest

This is the driest Bottomland Hardwood Forest association, occurring often on low ridges. Plant diversity generally increases with shorter hydroperiod, so this type is also the richest in plant species of the Bottomland Hardwood Forest types.

Sweetgum-Water Oak Bottomland Hardwood Forest: Characteristic Plants		
Cherokee Caric Sedge	Carex cherokeensis	
Caric Sedges	Carex spp.	

Green Hawthorn	Crataegus viridis
Deciduous Holly	Ilex decidua
Sweetgum	Liquidambar styraciflua
Red Mulberry	Morus rubra
Water Oak	Quercus nigra
Cherrybark Oak	Quercus pagoda
Southern Shield Fern	Thelypteris kunthii
Poison Ivy	Toxicodendron radicans

Bottomland Hardwood Forest is a large-scale habitat in Louisiana, having historically occupied an estimated 6 to 8 million acres (Smith 1993). On today's landscape, only 25 to 50% of this original acreage is thought to remain (Smith 1993). Old-growth examples of this habitat type are very rare. In the MRAP, clearing for agricultural production was the primary factor that led to decline of this habitat type. Large tracts of Bottomland Hardwood Forest remain, but most are either second or third growth stands. The USACE oversees the Atchafalaya Basin Spillway Diversion Project which is part of the largest remaining



block of floodplain forest and swamp in the U.S, along with Atchafalaya National Wildlife Refuge (NWR) and Sherburne Wildlife Management Area (WMA). Louisiana's East Gulf Coastal Plain (EGCP) still contains extensive areas of Bottomland Hardwood Forest primarily along the Pearl and Bogue Chitto Rivers in St. Tammany and Washington Parishes. Much of this acreage is contained within the Bogue Chitto NWR, managed by the U.S. Fish and Wildlife Service (USFWS), and Pearl River WMA, operated by the Louisiana Department of Wildlife and Fisheries (LDWF). While some sizeable blocks of bottomland hardwoods remain, altered hydrology is causing observable shifts in plant species composition (DeWeese et. al. 2007). Reconnecting fragmented forest blocks and restoration of wetland forest functions are the major challenges to reforestation efforts but are essential to providing adequate wildlife habitat in alluvial settings.

Bottomland Hardwood Forest SGCN (68)		
Mollusks (1)	•	
Flamed Tigersnail	Anguispira alternata	
	•	
Crustaceans (1)		
Javelin Crawfish	Procambarus jaculus	
	·	
Non-crustacean Arthropods (6)		

C ' T' D d	D 1 11 11 11
Cajun Tiger Beetle	Dromochorus pilatei
Six-banded Longhorn Beetle	Dryobius sexnotatus
Seminole Texan Crescent	Anthanassa texana seminole
Creole Pearly-eye	Lethe creola
Lace-winged Roadside-Skipper	Amblyscirtes aesculapius
Nutmeg Underwing	Catocala atocala
Amphibians (7)	
Southern Dusky Salamander	Desmognathus auriculatus
Louisiana Slimy Salamander	Plethodon kisatchie
Strecker's Chorus Frog	Pseudacris streckeri
Eastern Spadefoot	Scaphiopus holbrookii
Southern Crawfish Frog	Lithobates areolatus areolatus
Small-mouthed Salamander	Ambystoma texanum
Gray Treefrog	Hyla versicolor
Reptiles (9)	
Alligator Snapping Turtle	Macrochelys temminckii
Eastern Diamond-backed Rattlesnake	Crotalus adamanteus
Timber Rattlesnake	Crotalus horridus
Pygmy Rattlesnake	Sistrurus miliarius
Southern Painted Turtle	Chrysemys dorsalis
Gulf Coast Box Turtle	Terrapene carolina major
Eastern Wormsnake	Carphophis amoenus
Eastern Ribbonsnake	Thamnophis saurita
Eastern Milksnake	Lampropeltis triangulum
	, , , , , , , , , , , , , , , , , , ,
Birds (20)	·
Wood Stork	Mycteria americana
Roseate Spoonbill	Platalea ajaja
Osprey	Pandion haliaetus
Swallow-tailed Kite	Elanoides forficatus
Bald Eagle	Haliaeetus leucocephalus
American Woodcock	Scolopax minor
Chimney Swift	Chaetura pelagica
Yellow-throated Vireo	Vireo flavifrons
Wood Thrush	Hylocichla mustelina
Worm-eating Warbler	Helmitheros vermivorum
Louisiana Waterthrush	Parkesia motacilla
Golden-winged Warbler	Vermivora chrysoptera
Prothonotary Warbler	Protonotaria citrea
Swainson's Warbler	Limnothlypis swainsonii

Kentucky Warbler	Geothlypis formosa
American Redstart	Setophaga ruticilla
Hooded Warbler	Setophaga citrina
Cerulean Warbler	Setophaga cerulea
Painted Bunting	Passerina ciris
Rusty Blackbird	Euphagus carolinus
Mammals (10)	•
Southeastern Shrew	Sorex longirostris
Southeastern Myotis	Myotis austroriparius
Northern Long-eared Bat	Myotis septentrionalis
Eastern Pipistrelle	Perimyotis subflavus
Rafinesque's Big-eared Bat	Corynorhinus rafinesquii
Big Brown Bat	Eptesicus fuscus
Louisiana Black Bear	Ursus americanus luteolus
Long-tailed Weasel	Mustela frenata
Eastern Spotted Skunk	Spilogale putorius
Ringtail	Bassariscus astutus
Plants (14)	
Broad-leaved Spiderwort	Tradescantia subaspera
Bur Oak	Quercus macrocarpa
Climbing Bittersweet	Celastrus scandens
Cypress-knee Sedge	Carex decomposita
Fowl Manna Grass	Glyceria striata
Hairy Lipfern	Cheilanthes lanosa
Long-sepaled False Dragon Head	Physostegia longisepala
Low Erythrodes	Platythelys querceticola
Nodding Pogonia	Triphora trianthophora
Pondberry	Lindera melissifolia
Sink-hole Fern	Blechnum occidentale
Snow Melanthera	Melanthera nivea
Southern Shield Woodfern	Dryopteris ludoviciana
Swamp Thistle	Cirsium muticum

Threats Affecting Habitat:

Many Bottomland Hardwood Forests are experiencing drier site conditions due to modifications to hydrology, resulting in changes in species composition. Invasive plants and animals also seriously threaten this habitat. As with other forested wetlands, potential impacts of climate change related to reduced precipitation are of concern.

Bottomland Hardwood Forest Threats Assessment: 1st Level Threat Scope Severity **Impact** Residential/Commercial Development Small Slight Low Agriculture/Aquaculture Pervasive Moderate Medium Energy Production & Mining Restricted Slight Low Transportation & Service Corridors Slight Large Low Biological Resource Use Moderate Restricted Low Human Intrusion/Disturbance Restricted Slight Low Natural System Modification Pervasive Serious High Invasive & other Problematic Species Large Serious High Pollution Small Slight Low Geological Events N/A N/A N/A Climate Change & Severe Weather Slight Pervasive Low Overall Calculated Threat Impact: High

Habitat Research Needs/Conservation Actions:

HABITAT CONSERVATION

- 1. Promote use of appropriate silvicultural techniques and Best Management Practices (BMPs) (e.g., the Lower Mississippi Valley Joint Venture (LMVJV) desired forest conditions (DFCs) report, Restoration, Management, and Monitoring of Forest Resources in the Mississippi Alluvial Valley: Recommendations for Enhancing Wildlife Habitat) to restore and manage Bottomland Hardwood Forests for wildlife.
- 2. Work with adjoining states to address water management issues that affect Bottomland Hardwood Forest habitat in Louisiana.
- 3. Continue to work with partners to promote corridors of Bottomland Hardwood Forests for wildlife species.
- 4. Work with the Natural Resources Conservation Service (NRCS) to incorporate long-term planning for reforested Conservation Reserve Program (CRP) and Wetland Reserve Program (WRP) sites.
- 5. Implement floodplain reintroductions and diversions to restore natural hydrology to Bottomland Hardwood Forests.

e. Calcareous Forest

Rarity Rank: S2/G2?Q

Synonyms: Calcareous Hardwood Forest, Dry Calcareous Woodland, Blackland Hardwood


Forest, Upland Hardwood Forest, Circum-Neutral Forest

Ecological Systems: CES203.379 West Gulf Coastal Plain Southern Calcareous Prairie

CES203.378 West Gulf Coastal Plain Pine-Hardwood Forest

General Description.

This community occurs on calcareous soils in the uplands of central, western and northwest Louisiana. Most known examples occur on hills and slopes on either side of small creeks, downslope from Calcareous Prairies. Structure likely varies based on slope position, with more mesic examples on steep slopes and in stream valleys having a closed (or nearly so) canopy. Calcareous Forests on upper slopes and ridge tops were likely woodlands, where dry site conditions and fire maintained a more open canopy. Soils are stiff calcareous clays, not quite as alkaline as in the prairies (surface pH \sim 6.5-7.5), with high shrink-swell characteristics.



Calcareous Forest: Characteristic Plants	
Cherokee Caric Sedge	Carex cherokeensis
Nutmeg Hickory	Carya myristiciformis
Eastern Redbud	Cercis canadensis
White Ash	Fraxinus americana
Tuberous Puccoon	Lithospermum tuberosum
Chinquapin Oak	Quercus muehlenbergii
Shumard Oak	Quercus shumardii
Post Oak	Quercus stellata
Aromatic Sumac	Rhus aromatica
Rusty Blackhaw	Viburnum rufidulum

It is estimated that 50,000 to 100,000 acres of Calcareous Forest occurred in Louisiana in presettlement times, and that 25 to 50 percent of the original cover remain today (Smith 1993). There are several high quality occurrences on conservation areas such as Kisatchie National Forest (KNF; particularly the Winn Ranger District), Barksdale Air Force Base (AFB), Bodcau WMA, and TNC's Copenhagen Hills Preserve. Additional field survey work is needed to more accurately determine the status and extent of Calcareous Forest.



Non-crustacean Arthropods (4) Six-banded Longhorn Beetle Prosted Elfin Callophrys irus Wild Indigo Duskywing Erynnis baptisiae Nutmeg Underwing Catocala atocala Amphibians (1) Spotted Dusky Salamander Desmognathus conanti Reptiles (6) Western Wormsnake Carphophis vermis Timber Rattlesnake Crotalus horridus Six-lined Racerunner Aspidoscelis sexlineata	Calcareous Forest SGCN (50)	
Frosted Elfin Wild Indigo Duskywing Erynnis baptisiae Nutmeg Underwing Catocala atocala Amphibians (1) Spotted Dusky Salamander Desmognathus conanti Reptiles (6) Western Wormsnake Carphophis vermis Timber Rattlesnake Crotalus horridus Six-lined Racerunner Aspidoscelis sexlineata	Non-crustacean Arthropods (4)	•
Wild Indigo Duskywing Erynnis baptisiae Nutmeg Underwing Catocala atocala Amphibians (1) Spotted Dusky Salamander Desmognathus conanti Reptiles (6) Western Wormsnake Carphophis vermis Timber Rattlesnake Crotalus horridus Six-lined Racerunner Aspidoscelis sexlineata	Six-banded Longhorn Beetle	Dryobius sexnotatus
Nutmeg Underwing Catocala atocala Amphibians (1) Spotted Dusky Salamander Desmognathus conanti Reptiles (6) Western Wormsnake Carphophis vermis Timber Rattlesnake Crotalus horridus Six-lined Racerunner Aspidoscelis sexlineata	Frosted Elfin	Callophrys irus
Amphibians (1) Spotted Dusky Salamander Desmognathus conanti Reptiles (6) Western Wormsnake Carphophis vermis Timber Rattlesnake Crotalus horridus Six-lined Racerunner Aspidoscelis sexlineata	Wild Indigo Duskywing	Erynnis baptisiae
Spotted Dusky Salamander Reptiles (6) Western Wormsnake Carphophis vermis Timber Rattlesnake Crotalus horridus Six-lined Racerunner Aspidoscelis sexlineata	Nutmeg Underwing	Catocala atocala
Spotted Dusky Salamander Reptiles (6) Western Wormsnake Carphophis vermis Timber Rattlesnake Crotalus horridus Six-lined Racerunner Aspidoscelis sexlineata		•
Reptiles (6) Western Wormsnake Carphophis vermis Timber Rattlesnake Crotalus horridus Six-lined Racerunner Aspidoscelis sexlineata	Amphibians (1)	
Western Wormsnake Carphophis vermis Timber Rattlesnake Crotalus horridus Six-lined Racerunner Aspidoscelis sexlineata	Spotted Dusky Salamander	Desmognathus conanti
Western Wormsnake Carphophis vermis Timber Rattlesnake Crotalus horridus Six-lined Racerunner Aspidoscelis sexlineata		•
Timber Rattlesnake Crotalus horridus Six-lined Racerunner Aspidoscelis sexlineata	Reptiles (6)	
Six-lined Racerunner Aspidoscelis sexlineata	Western Wormsnake	Carphophis vermis
The second seminetrial	Timber Rattlesnake	Crotalus horridus
Fastern Coachwhin Colluber flacollium	Six-lined Racerunner	Aspidoscelis sexlineata
Cotaber stagettum	Eastern Coachwhip	Coluber flagellum

Scarletsnake	Cemophora coccinea
Flat-headed Snake	Tantilla gracilis
Birds (9)	
American Woodcock	Scolopax minor
Greater Roadrunner	Geococcyx californianus
Chuck-will's-widow	Antrostomus carolinensis
Chimney Swift	Chaetura pelagica
Wood Thrush	Hylocichla mustelina
Yellow-throated Vireo	Vireo flavifrons
Kentucky Warbler	Geothlypis formosa
American Redstart	Setophaga ruticilla
Hooded Warbler	Setophaga citrina
Mammals (11)	
Northern Long-eared Bat	Myotis septentrionalis
Big Brown Bat	Eptesicus fuscus
Eastern Pipistrelle	Perimyotis subflavus
Rafinesque's Big-eared Bat	Corynorhinus rafinesquii
Silver-haired Bat	Lasionycteris noctivagans
Southeastern Myotis	Myotis austroriparius
Bachman's Fox Squirrel	Sciurus niger bachmani
Golden Mouse	Ochrotomys nuttalli
Northern Pygmy Mouse	Baiomys taylori
Ringtail	Bassariscus astutus
Long-tailed Weasel	Mustela frenata
Plants (19)	
Atlantic Camas	Camassia scilloides
Downy Yellow Violet	Viola pubescens
Durand Oak	Quercus sinuata var. sinuata
Lanceleaved Buckthorn	Rhamnus lanceolata
Northern Prickly-ash	Zanthoxylum americanum
Northern Red Oak	Quercus rubra
Nuttall's Deathcamas	Zigadenus nuttallii
Oglethorpe's Oak	Quercus oglethorpensis
Purple Boneset	Eupatorium purpureum
Purple Milkweed	Asclepias purpurascens
Stiff Tickseed	Coreopsis palmata
Tall Bellflower	Campanulastrum americanum
Three-flowered Hawthorn	Crataegus triflora
Three-lobed Coneflower	Rudbeckia triloba

Virginia Strawberry	Fragaria virginiana
Wahoo	Euonymus atropurpureus
Whiteleaf Leatherflower	Clematis glaucophylla
Yellow Pimpernel	Taenidia integerrima
Yellow-wood	Cladrastis kentukea

Threats Affecting Habitat:

This habitat is threatened mainly by disturbance associated with timber harvesting and oil and gas extraction (including roads and infrastructure). Inadequate fire threatens Calcareous Forests on upper slopes and ridge tops.

Calcareous Forest Threats Assessment:			
1st Level Threat	Scope	Severity	Impact
Residential/Commercial Development	Restricted	Moderate	Low
Agriculture/Aquaculture	Restricted	Extreme	Medium
Energy Production & Mining	Large	Moderate	Medium
Transportation & Service Corridors	Large	Moderate	Medium
Biological Resource Use	Restricted	Moderate	Low
Human Intrusion/Disturbance	Small	Slight	Low
Natural System Modification	Restricted	Moderate	Low
Invasive & other Problematic Species	Large	Slight	Low
Pollution	Small	Slight	Low
Geological Events	N/A	N/A	N/A
Climate Change & Severe Weather	N/A	N/A	N/A
Overall Calculated Threat Impact: High			

Habitat Research Needs/Conservation Actions:

- 1. Conduct studies to relate vegetation to landscape position and soil characteristics to further understand processes accounting for and maintaining this habitat type.
- 2. Conduct zoological inventories to determine utilization of this habitat type.
- 3. Prioritize the development of management plans and recommendations for this habitat type.
- 4. Promote prescribed fire as management tool for Calcareous Forests occuring on higher landscape positions.

f. Coastal Live Oak-Hackberry Forest

Rarity Rank: S1/G2

Synonyms: Chenier, Maritime Forest, Chenier Maritime Forest

Ecological Systems: CES203.466 West Gulf Coastal Plain Chenier and Upper Texas

Coastal Fringe Forest and Woodland

CES203.503 East Gulf Coastal Plain Maritime Forest

General Description:

Coastal Live Oak-Hackberry Forests, also known as Cheniers (French for "place of oaks"), occur on abandoned beach ridges defining the Chenier Plain of southwest Louisiana and adjacent Texas. Cheniers occur on the Deltaic Plain as well, but are rare there. These ancient beaches were stranded via deltaic sedimentation by the constantly shifting Mississippi River. Composed primarily of fine sandy loams with sand and shell layers or deposits, these ridges are typically 4-5 feet above sea level. Cheniers are important storm barriers limiting saltwater intrusion into marshes. Typically, marshes north of Cheniers are fresher than those Gulf-ward. This community also provides important wildlife habitat and serves as vital resting and foraging habitat for migrating birds (Mueller 1990). Hundreds of thousands of birds (around 100 species) use Cheniers annually as stopover points during migration. Native American shell middens also support this habitat type, which is considered a distinct habitat by NatureServe (2015) called Gulf Coast Shell Midden Woodland (G2G3).



Coastal Live Oak-Hackberry Forest: Characteristic Plant Species		
Sugarberry (Hackberry)	Celtis laevigata	
Green Ash	Fraxinus pennsylvanica	
Hairy Gromwell	Onosmodium molle (shelly substrate)	
Texas Prickly Pear	Opuntia lindheimeri (deep sand)	
Live Oak	Quercus virginiana	
Palmetto	Sabal minor	
Heartleaf Skullcap	Scutellaria ovata	

Coastal Live Oak–Hackberry Forests occur in the Chenier Plain from Iberia Parish westward across Vermilion and Cameron parishes, and on a few true Cheniers in the Deltaic Plain. This habitat also occurs on Native American shell middens. Since this forest type is found on elevated sites, most examples were developed or highly altered relatively early during European expansion. Many shell middens have been mined for fill material. Of the original 100,000 to 500,000 acres in Louisiana, only 2,000 to 10,000 acres, or 1-5% of pre-settlement extent, are thought to remain today (Smith 1993). True remaining extent is likely much closer to the lower end of this range.



Few examples of this habitat are protected. TNC protects Hollister Chenier Preserve (ca. 50 acres) in Cameron Parish and the Baton Rouge Audubon Society (BRAS) owns and maintains the approximately 40 acre Peveto Woods Sanctuary, also in Cameron Parish. Although privately owned, the Evariste Nunez Woods and Bird Sanctuary (~ 42 acres) is maintained by LDWF through a lease agreement. Establishment of this habitat on an artificial ridge near Fourchon is being carried out by the Barataria-Terrebonne National Estuary Program (BTNEP) using plant materials propagated from nearby Grand Isle. Several Native American shell middens are protected on Jean Lafitte National Historical Park and Preserve.

Coastal Live Oak-Hackberry Forest SGCN (25)		
Non-crustacean Arthropods (2)		
Celia's Roadside-Skipper	Amblyscirtes celia	
Falcate Orangetip	Anthocharis midea	
Reptiles (4)		
Ornate Box Turtle	Terrapene ornata	
Western Slender Glass Lizard	Ophisaurus attenuatus attenuatus	
Timber Rattlesnake	Crotalus horridus	
Six-lined Racerunner	Aspidoscelis sexlineata	

Birds (16) Chuck-will's-widow Antrostomus carolinensis Chimney Swift Chaetura pelagica Vireo flavifrons Yellow-throated Vireo Warbling Vireo Vireo gilvus Hylocichla mustelina Wood Thrush Worm-eating Warbler Helmitheros vermivorum Louisiana Waterthrush Parkesia motacilla Golden-winged Warbler Vermivora chrysoptera Prothonotary Warbler Protonotaria citrea Swainson's Warbler Limnothlypis swainsonii Kentucky Warbler Geothlypis formosa American Redstart Setophaga ruticilla Hooded Warbler Setophaga citrina Cerulean Warbler Setophaga cerulea Yellow-throated Warbler Setophaga dominica Painted Bunting Passerina ciris Plants (3) Narrowleaved Puccoon Lithospermum incisum Saw Palmetto Serenoa repens Wedgeleaf Whitlow-grass Draba cuneifolia

Importance to Neotropical Migratory Landbirds:

It should be noted that the Chenier Plain Coastal Live Oak-Hackberry Forests are extremely important as stopover habitat for Neotropical migratory landbirds during spring and fall migration. The majority of migrants fly nonstop for more than 600 miles to cross the Gulf of Mexico each spring. At least 82 species of migratory birds regularly use these wooded habitats to replenish energy reserves necessary to successfully complete their migration. During fall migration Cheniers provide important corridors and staging areas for both trans-Gulf and circum-Gulf migrants, which move along the coast through Texas and around the Gulf of Mexico on their journey to Central and South America.

Threats Affecting Habitat:

This forest type is threatened by potential residential and commercial development, sand and shell mining, and invasive plants and animals. Erosion and subsidence of surrounding coastal marsh will increase the exposure of this habitat to wave action and storm surges.

^{*}Saw Palmetto occurs on several relict Barrier Islands on the Deltaic Plain of southeast Louisiana and on the North Shore of Lake Pontchartrain. The islands predate the formation of the St. Bernard Delta.

Coastal Live Oak-Hackberry Forest Threats Assessment:			
1st Level Threat	Scope	Severity	Impact
Residential/Commercial Development	Large	Extreme	High
Agriculture/Aquaculture	Large	Moderate	Medium
Energy Production & Mining	Large	Moderate	Medium
Transportation & Service Corridors	Large	Slight	Low
Biological Resource Use	N/A	N/A	N/A
Human Intrusion/Disturbance	Restricted	Slight	Low
Natural System Modification	N/A	N/A	N/A
Invasive & other Problematic Species	Large	Slight	Low
Pollution	N/A	N/A	N/A
Geological Events	Pervasive	Slight	Low
Climate Change & Severe Weather	Large	Moderate	Medium
Overall Calculated Threat Impact: Medium			

Habitat Research Needs/Conservation Actions:

- 1. Partner with state and federal agencies, NGOs, private landowners, and other stakeholders to restore Cheniers.
- 2. Support CPRA, CWPPRA, LCA, LDNR, USACE, and other partner efforts for shoreline stabilization and habitat restoration.
- 3. Work with USACE and NRCS to develop better strategies for the placement of dredged materials as a restoration method for this habitat type.
- 4. Review Texas tax exemption policies regarding livestock. Determine which of these policies may apply to conservation of Cheniers in Louisiana, and work with the legislature to incorporate these policies into the tax code.
- 5. Develop methods to encourage landowners to remove cattle from Cheniers or promote rotational grazing and manage the land for wildlife conservation.
- 6. Support protection of high quality examples of this habitat that have the potential for long term sustainability through cooperative agreements or purchase from willing sellers.
- 7. Construct coastal hammocks by partnering with CPRA, USACE, and other partners to use sediment pipeline delivery or other sediment delivery methods to build land sufficient to support Coastal Live Oak-Hackberry Forests in both the Chenier and Deltaic Plains.
- 8. Conduct habitat inventories and assessments on Native American shell middens; work with Native American tribes and managers of lands supporting shell middens to accomplish protection of shell middens and enhancement of associated habitat.
- 9. Support invasive plant and animal control on all expressions of Coastal Live Oak-Hackberry Forest by providing funding for direct control of these species.

g. Cypress-Tupelo-Blackgum Swamp

Rarity Rank: S4/G3G5

Synonyms: Freshwater Swamp, Brake, Swamp Forest

Ecological Systems: CES203.490 Lower Mississippi River Bottomland Depression

CES203.065 Red River Large Floodplain Forest

CES203.384 Southern Coastal Plain Nonriverine Basin Swamp

CES203.459 West Gulf Coastal Plain Near Coast Large River Swamp

General Description:

Baldcypress Swamp (S4), Baldcypress-Tupelo Swamp (S4), Tupelo-Blackgum Swamp (S4), Scrub/Shrub Swamp (S4S5), and Shrub Swamp (S4S5) are described as distinct communities in Natural Communities of Louisiana (LNHP 2009). They are combined here due to their similarity and common conservation needs.

Cypress-Tupelo-Blackgum Swamps are forested, alluvial swamps occurring on intermittently exposed soils, most commonly along rivers and streams but also in backswamp depressions and swales. The soils are inundated or saturated by surface water or ground water on a nearly permanent basis throughout the growing season, except during periods of drought. Even deepwater swamps with almost continuous flooding experience seasonal fluctuations in water levels (LNHP 2009). Baldcypress Swamps generally occur on mucks and clays, but also on silts and sands with underlying clay layers (Conner and Buford 1998). Cypress-Tupelo-Blackgum Swamps have relatively low floristic diversity. The composition of associate species may vary widely from site to site. Undergrowth is often sparse because of low light intensity and a long hydroperiod. Neither Baldcypress nor Tupelo seeds germinate underwater, nor can young seedlings of these trees survive long submergence. Seedling recruitment can only occur during draw-down periods.



This probably explains why these species tend to occur in even-aged stands since the environmental conditions favorable for germination and establishment of saplings occur infrequently. Near-permanent impoundment of Cypress-Tupelo-Blackgum Swamps is a major threat affecting sustainability of these forests. Those areas dominated by Tupelo and Blackgum are also alluvial but occur on higher topographic positions than Baldcypress dominated swamps.

Cypress-Tupelo-Blackgum Swamp: Characteristic Plants	
Common Name	Scientific Name
Drummond Red Maple	Acer rubrum var. drummondii
Buttonbush	Cephalanthus occidentalis
Carolina Ash	Fraxinus caroliniana
Virginia-willow	Itea virginica
Tupelogum	Nyssa aquatica
Swamp Blackgum	Nyssa biflora
Savanna Panicum	Phanopyrum gymnocarpon
Lizard's Tail	Saururus cernuus
Baldcypress	Taxodium distichum

Current Extent and Status:

Cypress-Tupelo-Blackgum Swamps may be found throughout Louisiana, and sizeable areas of swamp still remain, even though the historic extent is considerably reduced. Of the original 2 to 4 million acres, 500,000 to 1 million acres are thought to remain today (50–75% loss). While old individual Baldcypress trees are not that difficult to find, old-growth examples of Cypress-Tupelo-Blackgum Swamps are very rare (Smith 1993, The Nature Conservancy 2004). The Atchafalaya Basin Floodway contains the greatest remaining contiguous acreage in the United States with an estimated 595,000 acres of collective Cypress-Tupelo-Blackgum Swamp



and Bottomland Hardwood Forest. Large tracts can also be found in the EGCP in areas of the Amite, Tickfaw, and lower Tangipahoa rivers and lands surrounding Lakes Pontchartrain and Maurepas (Governor's Science Working Group on Coastal Wetland Forest Conservation and Use 2005).

All of Louisiana's swamps are threatened by altered hydrology, land loss and encroaching commercial interests; however, the swamps of the lower MRAP in south central and southeastern Louisiana face additional peril from subsidence, coastal erosion, and saltwater intrusion. All of these factors combine to promote rapid loss and prevent adequate regeneration of these swamps.

Cypress-Tupelo-Blackgum Swamp	SGCN (41)	
Non-crustacean Arthropods (4)		
Creole Pearly-eye	Lethe creola	
Seminole Texan Crescent	Anthanassa texana seminole	
King's Hairstreak	Satyrium kingi	
Appalachian Brown	Lethe appalachia	
Amphibians (5)		
Four-toed Salamander	Hemidactylium scutatum	
Southern Dusky Salamander	Desmognathus auriculatus	
Ornate Chorus Frog	Pseudacris ornata	
Small-mouthed Salamander	Ambystoma texanum	
Gray Treefrog	Hyla versicolor	
Reptiles (5)		
Alligator Snapping Turtle	Macrochelys temminckii	
Western Chicken Turtle	Deirochelys reticularia miaria	
Eastern Diamond-backed Rattlesnake	Crotalus adamanteus	
Southern Painted Turtle	Chrysemys dorsalis	
Gulf Coast Box Turtle	Terrepene carolina major	
Birds (9)		
Wood Stork	Mycteria americana	
Roseate Spoonbill	Platalea ajaja	
Osprey	Pandion haliaetus	
Swallow-tailed Kite	Elanoides forficatus	
Bald Eagle	Haliaeetus leucocephalus	
Chimney Swift	Chaetura pelagica	
Yellow-throated Vireo	Vireo flavifrons	
Prothonotary Warbler	Protonotaria citrea	
Yellow-throated Warbler	Setophaga dominica	
Mammals (6)		
Southeastern Shrew	Sorex longirostris	
Southeastern Myotis	Myotis austroriparius	
Big Brown Bat	Eptesicus fuscus	
Rafinesque's Big-eared Bat	Corynorhinus rafinesquii	
Louisiana Black Bear	Ursus americanus luteolus	
Long-tailed Weasel	Mustela frenata	
Plants (12)		
Abbeville Red Iris	Iris X nelsonii	

Apalachicola Doll's-daisy	Boltonia apalachicolensis
Cypress-knee Sedge	Carex decomposita
Floating Antler Fern	Ceratopteris pteridoides
Fowl Manna Grass	Glyceria striata
Hall's Pocket Moss	Fissidens hallii
Hemlock Water-parsnip	Sium suave
Little Floatingheart	Nymphoides cordata
Log Fern	Dryopteris celsa
Pondspice	Litsea aestivalis
Willdenow's Maiden Fern	Thelypteris interrupta
Yellow Water-crowfoot	Ranunculus flabellaris

Threats Affecting Habitat:

Cypress-Tupelo-Blackgum Swamps are threatened by altered hydrology, specifically complete or partial impoundment which limits tree seedling recruitment. Coastal swamps are also affected by subsidence, resulting in conversion to marsh.

Cypress-Tupelo-Blackgum Swamp Threats Assessment:			
1st Level Threat	Scope	Severity	Impact
Residential/Commercial Development	Small	Serious	Low
Agriculture/Aquaculture	N/A	N/A	N/A
Energy Production & Mining	Restricted	Slight	Low
Transportation & Service Corridors	Restricted	Slight	Low
Biological Resource Use	N/A	N/A	N/A
Human Intrusion/Disturbance	Restricted	Slight	Low
Natural System Modification	Large	Moderate	Medium
Invasive & other Problematic Species	Pervasive	Moderate	Medium
Pollution	Large	Moderate	Medium
Geological Events	Restricted	Moderate	Low
Climate Change & Severe Weather	Pervasive	Moderate	Medium
Overall Calculated Threat Impact: Medium			

Habitat Research Needs/Conservation Actions:

- 1. Establish and maintain long-term monitoring sites within coastal wetland forests.
- 2. Promote use of LMVJV DFCs to restore/manage swamps for wildlife.
- 3. Continue to work with Louisiana Purchase Cypress Legacy Program and other environmental groups to identify old-growth areas where conservation actions can be implemented.
- 4. Work with adjoining states to address water management issues that affect Cypress-Tupelo-Blackgum swamps in Louisiana.
- 5. Work with USACE to manage water levels in the Atchafalaya Basin to benefit this habitat type.

h. Hardwood Flatwoods

Rarity Ranks: Mesic Hardwood Flatwoods: S2S3/G2G3

Wet Hardwood Flatwoods: S2S3G2G3 Prairie Terrace Loess Forest: S1/G2?

Synonyms: Willow Oak Flats, Pin Oak Flats

Ecological Systems: CES203.548 West Gulf Coastal Plain Nonriverine Wet Hardwood

Flatwoods

CES203.193 Lower Mississippi River Flatwoods

CES203.476 Southern Coastal Plain Mesic Slope Forest

General Description:

Wet Hardwood Flatwoods and Mesic Hardwood Flatwoods are described as two distinct communities in the LNHP community classification system but are combined here. Also included in this habitat is Prairie Terrace Loess Forest, a mesic flatwoods type which is restricted to East Baton Rouge Parish.

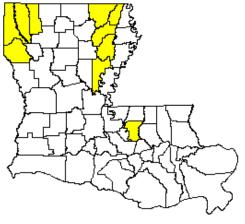
Hardwood Flatwoods occur on flat, poorly drained settings on older (Pleistocene) landscapes. Mesic Hardwood Flatwoods and Prairie Terrace Loess Forest, also a mesic type, occur on slightly higher and better drained sites. While species composition may overlap substantially with various types of Bottomland Hardwood Forest, Hardwood Flatwoods do not occupy floodplains. Hardwood Flatwoods are also found on sodic (alkali) soils.



53

Hardwood Flatwoods: Characteristic Plants (* wet, ** mesic, + both)		
Devil's Walking Stick	Aralia spinosa **	
Giant Cane	Arundinaria gigantea **	
Cherokee Caric Sedge	Carex cherokeensis **	
Mockernut Hickory	Carya alba **	
Shagbark hickory	Carya ovata *	
Sugarberry	Celtis laevigata +	
Leather Flower	Clematis crispa *	
Flowering Dogwood	Cornus florida **	
Green Ash	Fraxinus pennsylvanica *	
Eastern Hophornbeam	Ostrya virginiana **	
White Oak	Quercus alba **	
Cherrybark Oak	Quercus pagoda **	
Willow Oak	Quercus phellos *	
Delta Post Oak	Quercus similis *	
Palmetto	Sabal minor +	
Cedar Elm	Ulmus crassifolia *	

Most known occurrences of Hardwood Flatwoods are on the Macon Ridge in northeast Louisiana and on the Prairie Terrace in the northwest part of the state. A small amount of this habitat is captured by Bodcau WMA in Bossier Parish. The Louisiana Army Ammunition Plant in Bossier and Webster Parishes supports high quality Hardwood Flatwoods (McInnis and Martin 1995). In addition to East Baton Rouge, Prairie Terrace Loess Forest may have been present in the adjacent parishes of East Feliciana and Livingston. The historical extent of all types of Hardwood Flatwoods is not known. Prairie Terrace



Loess Forest is estimated to have occupied 500,000 to 1,000,000 acres historically, with 1-5 % remaining today (Smith 1993). Ecology of Hardwood Flatwoods is a major knowledge gap in Louisiana.

Hardwood Flatwoods SGCN (47)	
Non-crustacean Arthropods (2)	
Monarch	Danaus plexippus
Nutmeg Underwing	Catocala atocala

Amphibians (6)	
Southern Dusky Salamander	Desmognathus auriculatus
Eastern Spadefoot	Scaphiopus holbrookii
Small-mouthed Salamander	Ambystoma texanum
Spotted Dusky Salamander	Desmognathus conanti
Three-lined Salamander	Eurycea guttolineata
Southern Two-lined Salamander	Eurycea cirrigera
	3
Reptiles (9)	·
Western Wormsnake	Carphophis vermis
Eastern Hog-nosed Snake	Heterodon platirhinos
Timber Rattlesnake	Crotalus horridus
Pygmy Rattlesnake	Sistrurus miliarius
Southern Painted Turtle	Chrysemys dorsalis
Gulf Coast Box Turtle	Terrapene carolina major
Six-lined Racerunner	Aspidoscelis sexlineata
Eastern Wormsnake	Carphophis amoenus
Eastern Milksnake	Lampropeltis triangulum
Birds (10)	
American Woodcock	Scolopax minor
Chuck-will's-widow	Antrostomus carolinensis
Yellow-throated Vireo	Vireo flavifrons
Wood Thrush	Hylocichla mustelina
Prothonotary Warbler	Protonotaria citrea
Swainson's Warbler	Limnothlypis swainsonii
Kentucky Warbler	Geothlypis formosa
American Redstart	Setophaga ruticilla
Hooded Warbler	Setophaga citrina
Painted Bunting	Passerina ciris
Mammals (11)	
Southeastern Shrew	Sorex longirostris
Big Brown Bat	Eptesicus fuscus
Eastern Pipistrelle	Perimyotis subflavus
Rafinesque's Big-eared Bat	Corynorhinus rafinesquii
Southeastern Myotis	Myotis austroriparius
Eastern Chipmunk	Tamias striatus
Golden Mouse	Ochrotomys nuttalli
Louisiana Black Bear	Ursus americanus luteolus
Long-tailed Weasel	Mustela frenata

Eastern Spotted Skunk Spilogale putorius Ringtail Bassariscus astutus Plants (9) Arkansas Caric Sedge Carex arkansana Canada Enchanter's-nightshade Circaea lutetiana ssp. canadensis Floating Manna Grass Glyceria septentrionalis Prairie Evening Primrose Oenothera pilosella ssp. sessilis Three-lobed Coneflower Rudbeckia triloba Upland Swamp Privet Forestiera ligustrina Virginia Anemone Anemone virginiana Wolf's Spike Sedge Eleocharis wolfii Yellowleaf Tinker's-weed Triosteum angustifolium

Threats Affecting Habitat:

This habitat faces potential residential and commercial development and conversion to anthropogenic habitat types. Disturbance associated with increased human interface, and invasive plants and animals also threaten this habitat.

Hardwood Flatwoods Threats Assessment:			
1st Level Threat	Scope	Severity	Impact
Residential/Commercial Development	Restricted	Serious	Medium
Agriculture/Aquaculture	Restricted	Extreme	Medium
Energy Production & Mining	Small	Moderate	Low
Transportation & Service Corridors	Restricted	Slight	Low
Biological Resource Use	Restricted	Serious	Medium
Human Intrusion/Disturbance	N/A	N/A	N/A
Natural System Modification	N/A	N/A	N/A
Invasive & other Problematic Species	Large	Moderate	Medium
Pollution	Large	Slight	Low
Geological Events	N/A	N/A	N/A
Climate Change & Severe Weather	Pervasive	Slight	Low
Overall Calculated Threat Impact: Medium			

Habitat Research Needs/Conservation Actions:

- 1. Implement research on ecology, classification, and extent of this habitat type.
- 2. Designate this habitat as a high priority for inventory.
- 3. Seek habitat protection opportunities through conservation easements and land acquisition.

i. Live Oak Natural Levee Forest

Rarity Rank: S1/G2

Synonyms: Natural Levee Forest, Frontland Forest

Ecological Systems: CES203.190 Mississippi River Riparian Forest

CES203.196 Mississippi River High Floodplain (Bottomland)

Forest

General Description:

This community occurs principally in southeastern Louisiana on natural levees or frontlands and on islands within marshes and swamps. It is similar in some respects to Coastal Live Oak-Hackberry Forest in that both develop on natural ridges in the coastal zone and overstory dominants are comparable. Palmetto is usually the most conspicuous midstory and understory shrub, often attaining heights of over 13 feet, but a number of other shrubs may be present. The herbaceous layer is often poorly developed. Vines are usually prominent, and epiphytes are significant community members. Several introduced species have become serious invaders of this habitat, including Japanese Climbing Fern (Lygodium japonicum), Chinese Tallow Tree, Chinaberry (Melia azedarach), and Japanese Honeysuckle (Lonicera japonica).



Live Oak Natural Levee Forest: Characteristic Plants		
Sugarberry	Celtis laevigata	
Deciduous Holly	Ilex decidua	
Sweetgum	Liquidambar styraciflua	
Red Bay	Persea palustris	
Water Oak	Quercus nigra	
Live Oak	Quercus virginiana	
Palmetto	Sabal minor	

Muscadine	Vitis rotundifolia
White Crownbeard	Verbesina virginica

Louisiana's Live Oak Natural Levee Forests occur in the Deltaic Plain of the southeastern parishes from Orleans and St. Bernard Parishes westward to St. Mary Parish. Since this forest type is found only on natural levees, which are higher and drier than the surrounding swamps and marshes, they were among the first areas to be cleared for agriculture and residential development. Of the original 500,000 to 1,000,000 acres in Louisiana, currently, only 10,000 to 50,000 acres remain, which is 1-5% of pre-settlement extent (Smith 1993). The majority of Live Oak Natural Levee forests are in private ownership. A portion of the extant acreage is protected within Jean Lafitte National



Historical Park and Preserve and Bayou Sauvage NWR. There are also a few remnant strips of this habitat on Pointe-aux-Chenes and Salvador WMAs. Numerous spoil banks occur within the Live Oak Natural Levee Forest range, and some of these have recruited Live Oak and are supporting habitat referable to this type.

Live Oak Natural Levee Forest SGCN (29)		
Reptiles (6)	•	
Western Slender Glass Lizard	Ophisaurus attenuatus attenuatus	
Eastern Glass Lizard	Ophisaurus ventralis	
Eastern Hog-nosed Snake	Heterodon platirhinos	
Timber Rattlesnake	Crotalus horridus	
Pygmy Rattlesnake	Sistrurus miliarius	
Gulf Coast Box Turtle	Terrapene carolina major	
	•	
Birds (18)	·	
Wood Stork	Mycteria americana	
Roseate Spoonbill	Platalea ajaja	
Swallow-tailed Kite	Elanoides forficatus	
Bald Eagle	Haliaeetus leucocephalus	
American Woodcock	Scolopax minor	
Chimney Swift	Chaetura pelagica	
Yellow-throated Vireo	Vireo flavifrons	
Wood Thrush	Hylocichla mustelina	
Worm-eating Warbler	Helmitheros vermivorum	
Louisiana Waterthrush	Parkesia motacilla	

Golden-winged Warbler	Vermivora chrysoptera	
Prothonotary Warbler	Protonotaria citrea	
Swainson's Warbler	Limnothlypis swainsonii	
Kentucky Warbler	Geothlypis formosa	
American Redstart	Setophaga ruticilla	
Hooded Warbler	Setophaga citrina	
Cerulean Warbler	Setophaga cerulea	
Yellow-throated Warbler	Setophaga dominica	
Mammals (5)	-	
Southeastern Myotis	Myotis austroriparius	
Big Brown Bat	Eptesicus fuscus	
Eastern Pipistrelle	Perimyotis subflavus	
Rafinesque's Big-eared Bat	Corynorhinus rafinesquii	
Long-tailed Weasel	Mustela frenata	

Threats Affecting Habitat:

The majority of remnant Live Oak Natural Levee Forests are altered and fragmented, and destruction and habitat disturbance continues from residential development, and road and utility installation. Invasive plants and animals also threaten this habitat. Subsidence of natural levees results in wetter site conditions which alters forest species composition. Subsidence of surrounding wetlands exposes Live Oak Natural Levee Forests to greater storm impacts.

Live Oak Natural Levee Forest Threats Assessment:			_
1st Level Threat	Scope	Severity	Impact
Residential/Commercial Development	Restricted	Extreme	Medium
Agriculture/Aquaculture	N/A	N/A	N/A
Energy Production & Mining	N/A	N/A	N/A
Transportation & Service Corridors	Restricted	Slight	Low
Biological Resource Use	N/A	N/A	N/A
Human Intrusion/Disturbance	Large	Slight	Low
Natural System Modification	N/A	N/A	N/A
Invasive & other Problematic Species	Pervasive	Serious	High
Pollution	Restricted	Slight	Low
Geological Events	Pervasive	Moderate	Medium
Climate Change & Severe Weather	Pervasive	Serious	High
Overall Calculated Threat Impact: Medium			

Habitat Research Needs/Conservation Actions:

1. Support CPRA, CWPPRA, LCA, LDNR, USACE, and other partner efforts for shoreline stabilization and habitat restoration.

2. Work with LCA, LDNR and CPRA to broaden coastal restoration priorities to include Live Oak Natural Levee Forests.

- 3. Work with local parish planning commissions and LDNR to change zoning classifications to reduce development within this habitat type.
- 4. Make this community type a priority for land acquisition, protection, and management efforts.
- 5. Prioritize surveys for this community type to determine current extent and status.
- 6. Establish this habitat on artificial elevated land surfaces such as spoil banks.
- 7. Assess quality of habitats forming on artificial surfaces such as spoil banks; work with managing authorities to preserve high quality forests on spoil banks.
- 8. Provide funding for control of invasive plants (especially Chinese Tallow Tree and Chinaberry) and Feral Hogs in Live Oak Natural Levee Forests, including examples of this habitat that have developed on dredged materials (spoil banks).

j. Live Oak-Pine-Magnolia Forest

Rarity Rank: S1/G2G3

Synonyms: Maritime Forest, Maritime Mesophytic Forest

Ecological Systems: CES203.503 East Gulf Coastal Plain Maritime Forest

General Description:

This community is known in Louisiana from southern St. Tammany Parish within 2 miles of Lake Pontchartrain where the Pleistocene Prairie Terrace meets the lake. Soils typically are sandy and are apparently relatively fertile. The community may exhibit site-to-site variation in species composition and physiognomy depending on soil moisture regime, time since canopy disturbance (e.g., from tropical storms), fire history, local relief, proximity to drains, and salt water inundation during very high tides (such as those associated with hurricanes). A number of these factors are related to distance from Lake Pontchartrain. The canopy structure of natural stands is believed to be more open than present-day stands. This natural community may in reality be a transitional type between mesic Mixed Hardwood-Loblolly Forest and/or Beech-Magnolia Forest and more typical maritime forests that occur in coastal states east of Louisiana. Alternatively, this forest type may be an artificial aggregation, with the original species complement disproportionately represented in extant occurrences. Further field inventories are needed to more fully understand and define this community. Fire, although uncommon, may play an important role in Live Oak-Pine-Magnolia Forest.



Live Oak-Pine-Magnolia Forest, Fontainebleau State Park, St. Tammany Parish

Live Oak-Pine-Magnolia Forest: Characteristic Plants	
Live Oak	Quercus virginiana
Yaupon	Ilex vomitoria
Longleaf Pine	Pinus palustris
Slash Pine	Pinus elliottii
Loblolly Pine	Pinus taeda
Southern Magnolia	Magnolia grandiflora
Willdenow's Sedge	Carex basiantha
White Ash	Fraxinus americana

This community is very restricted in its occurrence in Louisiana, and is known only from St. Tammany Parish along the northshore of Lake Pontchartrain. Estimated pre-settlement of this habitat type is from 10,000 to 50,000 acres, with only 10-25% of the original extent remaining today (Smith 1993). Small examples of this habitat are protected at Big Branch Marsh NWR, Fontainebleau State Park, and Northlake Nature Center.



Live Oak-Pine-Magnolia Forest SGCN (29)	
Crustaceans (2)	
Flatwoods Digger	Fallicambarus oryktes
Flatnose Crawfish	Procambarus planirostris
Reptiles (9)	
Eastern Glass Lizard	Ophisaurus ventralis
Eastern Hog-nosed Snake	Heterodon platirhinos
Pine Woods Littersnake	Rhadinaea flavilata
Southeastern Crowned Snake	Tantilla coronata
Harlequin Coralsnake	Micrurus fulvius
Timber Rattlesnake	Crotalus horridus
Pygmy Rattlesnake	Sistrurus miliarius
Gulf Coast Box Turtle	Terrapene carolina major
Eastern Ribbonsnake	Thamnophis saurita
Birds (9)	
Chuck-will's-widow	Antrostomus carolinensis

HABITAT CONSERVATION LA WAP—NOVEMBER 2019

Chimney Swift Chaetura pelagica Yellow-throated Vireo Vireo flavifrons Wood Thrush Hylocichla mustelina Swainson's Warbler Limnothlypis swainsonii Kentucky Warbler Geothlypis formosa Setophaga ruticilla American Redstart Hooded Warbler Setophaga citrina Rusty Blackbird Euphagus carolinus Mammals (7) Southeastern Myotis Myotis austroriparius Big Brown Bat Eptesicus fuscus Eastern Pipistrelle Perimyotis subflavus Rafinesque's Big-eared Bat Corynorhinus rafinesquii Bachman's Fox Squirrel Sciurus niger bachmani Long-tailed Weasel Mustela frenata Eastern Spotted Skunk Spilogale putorius Plants (2) **Gulf Spikemoss** Selaginella ludoviciana Silky Camellia Stewartia malacodendron

Threats Affecting Habitat:

This habitat occurs in a rapidly developing part of the state and is threatened by this development and disturbance associated with increased human interface. Potential increased tropical storm frequency and severity associated with climate change may also threaten this habitat.

Live Oak-Pine-Magnolia Forest Threats Assessment: 1st Level Threat Scope Severity **Impact** Restricted Residential/Commercial Development Medium Serious Agriculture/Aquaculture N/A N/A N/A Energy Production & Mining Small Moderate Low Transportation & Service Corridors Restricted Moderate Low Biological Resource Use N/A N/A N/A Human Intrusion/Disturbance Restricted Slight Low Natural System Modification N/A N/A N/A Medium Invasive & other Problematic Species Large Moderate Pollution N/A N/A N/A Geological Events N/A N/A N/A Climate Change & Severe Weather Serious Large High **Overall Calculated Threat Impact:** Medium

Habitat Research Needs/Conservation Actions:

- 1. Support and conduct inventory and research to identify general ecological characteristics and processes of this habitat.
- 2. Support invasive species control in this habitat.

k. Mixed Hardwood-Loblolly Pine/Hardwood Slope Forest

Rarity Rank: Mixed Hardwood-Loblolly Pine Forest- S3/G3G4

Hardwood Slope Forest - S3/G2G3

Synonyms: Mixed Pine Hardwood, Loblolly Pine-Hardwood, Beech-Magnolia Forest,

Mixed Hardwood Forest, Hammock, Mixed Mesic Hardwood Forest

Ecological Systems: CES203.476 East Gulf Coastal Plain Southern Mesic Slope Forest

CES203.280 West Gulf Coastal Plain Mesic Hardwood Forest CES203.378 West Gulf Coastal Plain Pine-Hardwood Forest

General Description:

Hardwood Slope Forests and Mixed Hardwood-Loblolly Pine Forests are described as distinct communities in the Natural Communities of Louisiana (LNHP 2009). They are combined here due to their often close spatial proximity, floristic similarity, and similar conservation needs. These two communities differ in topographic position and soil moisture, with Hardwood Slope Forests being more mesic. Both communities are more or less, evenly distributed in uplands statewide.



Hardwood Slope Forests occur on slopes (often steep) rising out of stream floodplains. Mixed Hardwood-Loblolly Pine Forests are found upslope and, depending on moisture regime, on low ridge tops. Loblolly Pine may be present but infrequent in a Hardwood Slope Forest, but comprises 20% or more of the overstory, associated with various hardwood species, in a Mixed Hardwood-Loblolly Pine Forest. Without fire, Mixed Hardwood-Loblolly Pine Forest succession is toward hardwood dominance. Given the available pine needle fuel, regular fire was a process maintaining a significant pine component. Other types of disturbances may also allow Loblolly Pine to remain a component of the forest. Fire may have occurred very rarely in Hardwood Slope Forests, but is not a process required to maintain this community. In Hardwood Slope Forests, American Beech and Southern Magnolia are typically conspicuous. However, in north Louisiana, Southern Magnolia may be infrequent or absent. Loblolly Pine may be present sporadically in the overstory, and Spruce Pine (*Pinus glabra*) is an occasional associate in the Florida Parishes.

Mixed Hardwood-Loblolly Pine/Hardwo	ood Slope Forest: Characteristic Plants
Caric Sedges	Carex spp.
Woods Oats	Chasmanthium laxum ssp. laxum
American Holly	Ilex opaca
Sweetgum	Liquidambar styraciflua
Blackgum	Nyssa sylvatica
Loblolly Pine	Pinus taeda
White Oak	Quercus alba
Poison Ivy	Toxicodendron radicans
Elliott's Blueberry	Vaccinium elliottii
Pawpaw	Asimina triloba
American Beech	Fagus grandifolia
Southern Magnolia	Magnolia grandiflora
Christmas Fern	Polystichum acrostichoides

Mixed Hardwood-Loblolly Pine Forest is estimated to have occupied 500,000 to 1,000,000 acres historically, with an estimated 25-50% still remaining (Smith 1993). Hardwood Slope Forest is estimated to have occupied 100,000 to 500,000 acres historically, with 25-50% estimated to remain today (Smith 1993). Occurrences are scattered in the West Gulf Coastal Plain (WGCP) of central Louisiana and EGCP in the eastern Florida Parishes. There are a few occurrences known from Macon Ridge in the MRAP. Mixed Hardwood-Loblolly Pine Forest was probably historically more extensive on the Macon Ridge. A number of occurrences are protected on KNF and Fort Polk



Military Reservation and WMA. Hardwood Slope Forests are sometimes completely contained within streamside management zones (SMZs) on industrial forest lands.

Mixed Hardwood-Loblolly Pine/Hardwood Slope Forest SGCN (96)		
Non-crustacean Arthropods (1)	•	
Lace-winged Roadside-Skipper	Amblyscirtes aesculapius	
Amphibians (8)	•	
Louisiana Slimy Salamander	Plethodon kisatchie	
Southern Red-backed Salamander	Plethodon serratus	

Southern Red Salamander Pseudotriton ruber vioscai Eastern Spadefoot Scaphiopus holbrookii Spotted Dusky Salamander Desmognathus conanti Three-lined Salamander Eurycea guttolineata Southern Two-lined Salamander Eurycea cirrigera Southern Toad Anaxyrus terrestris Reptiles (13) Coal Skink Plestiodon anthracinus Western Wormsnake Carphophis vermis Eastern Hog-nosed Snake Heterodon platirhinos Harlequin Coralsnake Micrurus fulvius Eastern Diamond-backed Rattlesnake Crotalus adamanteus Timber Rattlesnake Crotalus horridus Pygmy Rattlesnake Sistrurus miliarius Eastern Wormsnake Carphophis amoenus Eastern Ribbonsnake Thamnophis saurita Eastern Coachwhip Coluber flagellum Scarlet Kingsnake Lampropeltis elapsoides Scarletsnake Cemophora coccinea Flat-headed Snake Tantilla gracilis **Birds** (18) American Woodcock Scolopax minor Chuck-will's-widow Antrostomus carolinensis Chimney Swift Chaetura pelagica Swallow-tailed Kite Elanoides forficatus Bell's Vireo Vireo bellii Yellow-throated Vireo Vireo flavifrons Warbling Vireo Vireo gilvus White-breasted Nuthatch Sitta carolinensis Brown-headed Nuthatch Sitta pusilla Wood Thrush Hylocichla mustelina Worm-eating Warbler Helmitheros vermivorum Louisiana Waterthrush Parkesia motacilla Swainson's Warbler Limnothlypis swainsonii Kentucky Warbler Geothlypis formosa American Redstart Setophaga ruticilla Hooded Warbler Setophaga citrina Prairie Warbler Setophaga discolor Yellow-throated Warbler Setophaga dominica

Mammals (12)	
Southeastern Shrew	Sorex longirostris
Southeastern Myotis	Myotis austroriparius
Northern Long-eared Bat	Myotis septentrionalis
Big Brown Bat	Eptesicus fuscus
Rafinesque's Big-eared Bat	Corynorhinus rafinesquii
Bachman's Fox Squirrel	Sciurus niger bachmani
Eastern Chipmunk	Tamias striatus
Golden Mouse	Ochrotomys nuttalli
Louisiana Black Bear	Ursus americanus luteolus
Long-tailed Weasel	Mustela frenata
Eastern Spotted Skunk	Spilogale putorius
Ringtail	Bassariscus astutus
Plants (AA)	
Plants (44) American Alumroot	Heuchera americana
American Alumroot American Hazelnut	
	Corylus americana
American Pinesap Autumn Coralroot	Monotropa hypopithys Corallorhiza odontorhiza
Barbed Rattlesnake-root	Prenanthes barbata
Bay Starvine	Schisandra glabra
Bloodroot	Sanguinaria canadensis
Canada Enchanter's-nightshade	Circaea lutetiana ssp. canadensis
Canada Horse-balm	Collinsonia canadensis
Carpenter's Ground-cherry	Physalis carpenteri
Common Shootingstar	Dodecatheon meadia
Crested Coralroot	Hexalectris spicata
Devil's-bit	Chamaelirium luteum
Downy Yellow Violet	Viola pubescens
Eastern Leatherwood	Dirca palustris
Fire Pink	Silene virginica
Granite Gooseberry	Ribes curvatum
Green-fringe Orchid	Platanthera lacera
Indian Cucumber-root	Medeola virginiana
Long-horned Habenaria	Habenaria quinqueseta
Louisiana Bluestar	Amsonia ludoviciana
Mullein Foxglove	Dasistoma macrophylla
Northern Red Oak	Quercus rubra
Ozark Chinquapin	Castanea pumila var. ozarkensis
Panicled Indigobush	Amorpha paniculata
Perfoliate Tinker's-weed	Triosteum perfoliatum
Purple Boneset	Eupatorium purpureum

Reflexed Trillium	Trillium recurvatum
Shadow-witch Orchid	Ponthieva racemosa
Sicklepod	Arabis canadensis
Silky Camellia	Stewartia malacodendron
Single-head Pussytoes	Antennaria solitaria
Solomon's-plume	Maianthemum racemosum ssp. racemosum
Southern Hairy Woodrush	Luzula acuminata var. carolinae
Southern Horse-balm	Collinsonia serotina
Southern Lady's-slipper	Cypripedium kentuckiense
Staggerbush	Lyonia mariana
Starry Campion	Silene stellata
Turk's-Cap Lily	Lilium superbum
Upland Swamp Privet	Forestiera ligustrina
Virginia Saxifrage	Saxifraga virginiensis
White Trout-lily	Erythronium albidum
Wild Crane's-bill	Geranium maculatum
Zigzag Goldenrod	Solidago flexicaulis

Threats Affecting Habitat:

Conversion to other forest types, disturbance from human activities, and invasive plants and animals pose substantial threats to these habitats.

Mixed Hardwood-Loblolly Pine Forest	Threats Asse	ssment:	
1st Level Threat	Scope	Severity	Impact
Residential/Commercial Development	Small	Slight	Low
Agriculture/Aquaculture	Restricted	Extreme	Medium
Energy Production & Mining	Restricted	Moderate	Low
Transportation & Service Corridors	Restricted	Moderate	Low
Biological Resource Use	Restricted	Moderate	Low
Human Intrusion/Disturbance	Small	Slight	Low
Natural System Modification	Large	Moderate	Medium
Invasive & other Problematic Species	Pervasive	Serious	High
Pollution	Small	Slight	Low
Geological Events	N/A	N/A	N/A
Climate Change & Severe Weather	N/A	N/A	N/A
Overall Calculated Threat Impact: Medium			

Hardwood Slope Forest Threats Assessment: 1st Level Threat Scope Severity **Impact** Residential/Commercial Development N/A N/A N/A Agriculture/Aquaculture Small Extreme Low Energy Production & Mining N/A N/A N/A Transportation & Service Corridors Small Moderate Low Biological Resource Use Serious Restricted Medium Human Intrusion/Disturbance N/A N/A N/A N/A N/A N/A Natural System Modification Invasive & other Problematic Species Restricted Moderate Low Pollution Small Slight Low N/A Geological Events N/A N/A N/A Climate Change & Severe Weather N/A N/A **Overall Calculated Threat Impact:** Low

Habitat Research Needs/Conservation Actions:

- 1. Develop and implement DFCs for restoration of these habitat types including appropriate herbicide treatments.
- 2. Encourage use of broader SMZs to protect these habitats.
- 3. Promote use of fire in Mixed Hardwood-Loblolly Pine Forests, to include discouraging the practice of placing fire lines along stream valleys, allowing prescribed fire to burn into riparian habitats.


l. Pondcypress-Blackgum Swamp

Rarity Rank: \$1/G1?

Synonyms: Pondcypress Flooded Woodland

Ecological Systems: CES203.489 East Gulf Coastal Plain Large River Floodplain Forest

Pondcypress-Blackgum Swamps occupy the backwater portions of larger swamplands, in places well removed from active stream channels. This habitat can also occupy isolated depressions in EGCP flatwoods embedded within a matrix of Eastern Longleaf Pine Flatwoods Savanna. This swamp type may grade into Baldcypress-Tupelo-Blackgum Swamps which are more influenced by river flooding. Pondcypress-Blackgum Swamps are acidic and nutrient poor. Floristic diversity is higher than that of Cypress-Tupelo-Blackgum swamps.



Pondcypress-Blackgum Swamp: Characteristic Plants	
Carolina Ash	Fraxinus caroliniana
Drummond Red Maple	Acer rubrum var. drummondii
Fringed Yellow-eyed-grass	Xyris fimbriata
Lizard's Tail	Saururus cernuus
Marsh St. John's Wort	Triadenum walteri
Pondcypress	Taxodium ascendens
Purple Bladderwort	Utricularia purpurea
Royal Fern	Osmunda regalis var. spectabilis
Swamp Blackgum	Nyssa biflora
Virginia-willow	Itea virginica
Walter's Greenbrier	Smilax walteri
White Titi	Cyrilla racemiflora

Pondcypress-Blackgum Swamps are restricted in Louisiana to the eastern Florida Parishes. No estimates of historical areal extent have been made.



Pondcypress-Blackgum Swamp SGCN (34)	
Non-crustacean Arthropods (4)	·
Creole Pearly-eye	Lethe creola
Seminole Texan Crescent	Anthanassa texana seminole
King's Hairstreak	Satyrium kingi
Appalachian Brown	Lethe appalachia
Amphibians (6)	
Four-toed Salamander	Hemidactylium scutatum
Southern Dusky Salamander	Desmognathus auriculatus
Ornate Chorus Frog	Pseudacris ornata

Small-mouthed Salamander Ambystoma texanum Three-lined Salamander Eurycea guttolineata Southern Two-lined Salamander Eurycea cirrigera Reptiles (4) Alligator Snapping Turtle Macrochelys temminckii Western Chicken Turtle Deirochelys reticularia miaria Eastern Diamond-backed Rattlesnake Crotalus adamanteus Eastern Ribbonsnake Thamnophis saurita Birds (9) Wood Stork Mycteria americana Roseate Spoonbill Platalea ajaja Pandion haliaetus Osprey Swallow-tailed Kite Elanoides forficatus Bald Eagle Haliaeetus leucocephalus Chimney Swift Chaetura pelagica Yellow-throated Vireo Vireo flavifrons Prothonotary Warbler Protonotaria citrea Yellow-throated Warbler Setophaga dominica Mammals (6) Southeastern Shrew Sorex longirostris Southeastern Myotis Myotis austroriparius Big Brown Bat Eptesicus fuscus Rafinesque's Big-eared Bat Corynorhinus rafinesquii Louisiana Black Bear Ursus americanus luteolus Long-tailed Weasel Mustela frenata Plants (5) Cypress-knee Sedge Carex decomposita Pondspice Litsea aestivalis **Bog Moss** Mayaca fluviatilis Sarvis Holly Ilex amelanchier Myrtle Holly Ilex myrtifolia

Threats Assessment:

Pondcypress-Blackgum Swamps are threatened by introduction of excessive nutrients, which alters species composition of this acidic and oligotrophic habitat.

Pondcypress-Blackgum Swamp Threats Assessment:			
1st Level Threat	Scope	Severity	Impact
Residential/Commercial Development	Small	Slight	Low
Agriculture/Aquaculture	N/A	N/A	N/A
Energy Production & Mining	N/A	N/A	N/A
Transportation & Service Corridors	Restricted	Moderate	Low
Biological Resource Use	Small	Moderate	Low
Human Intrusion/Disturbance	N/A	N/A	N/A
Natural System Modification	Small	Moderate	Low
Invasive & other Problematic Species	Large	Slight	Low
Pollution	Large	Moderate	Medium
Geological Events	N/A	N/A	N/A
Climate Change & Severe Weather	Pervasive	Slight	Low
Overall Calculated Threat Impact: Low	W		

- 1. Conduct field inventories to gain a better understanding of the conservation status of and variation within this habitat.
- 2. Discourage introduction of partially treated municipal waste water into Pondcypress-Blackgum Swamps; this swamp type is acidic and oligotrophic and can be degraded by nutrient input.

m. Salt Dome Hardwood Forest

Rarity Rank: S1/G1 Synonyms: None

Ecological Systems: CES203.466 West Gulf Coastal Plain Chenier and Upper Texas

Coastal Fringe Forest and Woodland

CES203.513 Mississippi Delta Maritime Forest

General Description:

In the Mississippi Interior Salt Basin, salt domes occur where large, underground salt deposits (deposited by evaporating seas in the Jurassic Period) have risen to or near to the surface (Stern et. al. 2011). Louisiana contains approximately 425 salt domes on the mainland and offshore, varying in depth from the Earth's surface (Beckman and Williamson 1990). In cases such as coastal Louisiana's "Five Islands" (Jefferson Island, Avery Island, Weeks Island, Cote Blanche Island, and Belle Isle), the salt domes have raised the surface, creating ridges that rise up from the surrounding marsh habitat. Soils covering most of the islands are very fertile and loess-derived. The hardwood forests of these islands are hilly with deep, shaded ravines, up to 60 feet deep in some places. Ravines are dominated by ferns and in many areas the canopy supports lianas (woody vine species that utilize trees for support and as a means to reach the canopy), giving these forests a tropical appearance (Reese and Thieret 1966). Typically, the herbaceous layer is sparse and consists of several Caric sedges (*Carex* spp.) and other shade loving herbs.



Salt Dome Hardwood Forest: Characteristic Plants		
Pawpaw	Asimina triloba	
Thicket Caric Sedge	Carex abscondita	
Bitternut Hickory	Carya cordiformis	
Sweetgum	Liquidambar styraciflua	
Southern Magnolia	Magnolia grandiflora	
Cherrylaurel	Prunus caroliniana	
Water Oak	Quercus nigra	
Cherrybark Oak	Quercus pagoda	
Live Oak	Quercus virginiana	
Palmetto	Sabal minor	

Salt Dome Hardwood Forests are only known from five salt domes having surface expression which are located in Iberia and St. Mary parishes. The "Five Islands" are situated in a line extending northwest to southeast. Currently, Cote Blanche and Weeks Islands support some high quality forest. Belle Isle is much smaller with less topographic variation. Habitat on Belle Isle is intact, but is not really comparable to forest on the other islands. Only a small tract of forest remains on Jefferson Island. Avery Island has lost much forest habitat and has issues with exotic invasive species. Remaining forest on Avery Island is in need of survey and evaluation.



Salt Dome Hardwood Forest SGCN (35)	
Non-crustacean Arthropods (2)	
Celia's Roadside-Skipper	Amblyscirtes celia
Wild Indigo Duskywing	Erynnis baptisiae
Reptiles (3)	
Eastern Hog-nosed Snake	Heterodon platirhinos
Timber Rattlesnake	Crotalus horridus
Pygmy Rattlesnake	Sistrurus miliarius
Birds (18)	
Bald Eagle	Haliaeetus leucocephalus
American Woodcock	Scolopax minor

Chuck-will's-widow	Antrostomus carolinensis
Chimney Swift	Chaetura pelagica
Yellow-throated Vireo	Vireo flavifrons
Warbling Vireo	Vireo gilvus
Wood Thrush	Hylocichla mustelina
Worm-eating Warbler	Helmitheros vermivorum
Louisiana Waterthrush	Parkesia motacilla
Golden-winged Warbler	Vermivora chrysoptera
Prothonotary Warbler	Protonotaria citrea
Swainson's Warbler	Limnothlypis swainsonii
Kentucky Warbler	Geothlypis formosa
American Redstart	Setophaga ruticilla
Hooded Warbler	Setophaga citrina
Cerulean Warbler	Setophaga cerulea
Yellow-throated Warbler	Setophaga dominica
Painted Bunting	Passerina ciris
Mammals (3)	
Southeastern Myotis	Myotis austroriparius
Rafinesque's Big-eared Bat	Corynorhinus rafinesquii
Louisiana Black Bear	Ursus americanus luteolus
Plants (9)	
Bay Starvine	Schisandra glabra
Broad-leaved Spiderwort	Tradescantia subaspera
Climbing Bittersweet	Celastrus scandens
Croomia	Croomia pauciflora
Lanceleaved Glade Fern	Diplazium lonchophyllum
Snow Melanthera	Melanthera nivea
Southern Shield Woodfern	Dryopteris ludoviciana
Three-lobed Coneflower	Rudbeckia triloba
Woodland Bluegrass	Poa sylvestris

At present, invasive plants and animals pose the most serious threat to this habitat. Disturbance from mineral extraction and other aspects of human intrusion are also of concern.

Salt Dome Hardwood Forest Threats Assessment:			
1st Level Threat	Scope	Severity	Impact
Residential/Commercial Development	Pervasive	Slight	Low
Agriculture/Aquaculture	N/A	N/A	N/A
Energy Production & Mining	Pervasive	Moderate	Medium
Transportation & Service Corridors	N/A	N/A	N/A
Biological Resource Use	N/A	N/A	N/A
Human Intrusion/Disturbance	Pervasive	Slight	Low
Natural System Modification	N/A	N/A	N/A
Invasive & other Problematic Species	Pervasive	Serious	High
Pollution	Restricted	Moderate	Low
Geological Events	N/A	N/A	N/A
Climate Change & Severe Weather	N/A	N/A	N/A
Overall Calculated Threat Impact: Low			

- 1. Continue field inventory work for this habitat.
- 2. Establish conservation servitudes protecting Salt Dome Hardwood Forest.
- 3. Support aggressive control of invasive species in this habitat, including problematic plants and Feral Hogs.

n. Small Stream Forest

Rarity Rank: S2/G3

Synonyms: Riparian Forest, Small Stream Floodplain Forest, Creek Bottom Forest,

Sandy Branch Bottom, Upland Stream Forest, Hammock


Ecological Systems: CES203.559 East Gulf Coastal Plain Small Stream and River

Forest

CES203.487 West Gulf Coastal Plain Small Stream and River Forest

General Description:

Small Stream Forests are relatively narrow wetland forests occurring along rivers and streams in central, western, southeastern, and northern Louisiana. These forests are seasonally flooded for brief periods. The percentage of sand, silt, calcareous clay, acidic clay, and organic material in the soil is highly variable (depending on local geology) and has a significant effect on species composition. Soils are typically classified as silt loams. At times, the community is quite similar in species composition to Hardwood Slope Forests (Beech-Magnolia Forests). These forested wetlands are critical components of the landscape, filtering surface and subsurface flows, improving water quality, and storing sediment and nutrients (Rummer 2004). Spruce Pine (*Pinus glabra*) is a common associate in the Florida Parishes, and Baldcypress (*Taxodium distichum*) and Loblolly Pine (*Pinus taeda*) are occasional associates statewide.



79

Small Stream Forest: Characteristic Plants	
Slender Caric Sedge	Carex debilis
Bluebeech	Carpinus caroliniana
American Beech	Fagus grandifolia
Silverbell	Halesia diptera
Sweetgum	Liquidambar styraciflua
Southern Magnolia	Magnolia grandiflora
Laurel Oak	Quercus laurifolia
Cow Oak	Quercus michauxii
Water Oak	Quercus nigra
Cherrybark Oak	Quercus pagoda
Candle Berry	Sebastiania fruticosa

Small Stream Forests are widely distributed in broad uplands. An estimated 25 to 50% of Louisiana's original Small Stream Forest, which is estimated to have been 1 to 2 million acres, is thought to remain intact (Smith 1993). A number of high-quality occurrences are captured by KNF and Fort Polk Military Reservation and WMA.



Small Stream Forest SGCN (107	7)	
Mollusks (8)		
Rayed Creekshell	Anodontoides radiatus	
White Heelsplitter	Lasmigona complanata	
Louisiana Pearlshell	Margaritifera hembeli	
Southern Hickorynut	Obovaria jacksoniana	
Louisiana Pigtoe	Pleurobema riddellii	
Southern Creekmussel	Strophitus subvexus	
Creeper	Strophitus undulatus	
Southern Rainbow	Villosa vibex	
Crustaceans (10)		
Teche Painted Crawfish	Orconectes hathawayi	

Colonia Drived Com Col	0 11 1:
Calcasieu Painted Crawfish	Orconectes blacki
Kisatchie Painted Crawfish	Orconectes maletae
Ribbon Crawfish	Procambarus bivittatus
Twin Crawfish	Procambarus geminus
Ouachita Fencing Crawfish	Faxonella creaseri
Caddo Chimney Crawfish	Procambarus machardyi
Pearl Blackwater Crawfish	Procambarus penni
Calcasieu Creek Crawfish	Procambarus pentastylus
Southwestern Creek Crawfish	Procambarus dupratzi
Non-crustacean Arthropods (9)	
Yellow Brachycercus Mayfly	Sparbarus flavus
Hodges' Clubtail	Gomphus hodgesi
Southern Snaketail	Ophiogomphus australis
Cajun Tiger Beetle	Dromochorus pilatei
Little Dubiraphian Riffle Beetle	Dubiraphia parva
Masked Springfly	Helopicus bogaloosa
Ceraclean Caddisfly	Ceraclea spongillovorax
Molson's Microcaddisfly	Hydroptila molsonae
Pepper and Salt Skipper	Amblyscirtes hegon
	•
Inland Fishes (11)	
American Eel	Anguilla rostrata
Central Stoneroller	Campostoma anomalum
Ironcolor Shiner	Notropis chalybaeus
Bluenose Shiner	Pteronotropis welaka
Flagfin Shiner	Pteronotropis signipinnis
Bluehead Shiner	Pteronotropis hubbsi
Rainbow Darter	Etheostoma caeruleum
Gumbo Darter	Etheostoma thompsoni
Channel Darter	Percina copelandi
Redspot Darter	Etheostoma artesiae
Clear Chub	Hybopsis winchelli
Amphibians (11)	·
Southern Dusky Salamander	Desmognathus auriculatus
Southern Red-backed Salamander	Plethodon serratus
Webster's Salamander	Plethodon websteri
Louisiana Slimy Salamander	Plethodon kisatchie
Red River Mudpuppy	Necturus louisianensis
Eastern Spadefoot	Scaphiopus holbrookii
Small-mouthed Salamander	Ambystoma texanum
	11110 you man to mitter

Spotted Dusky Salamander Desmognathus conanti Three-lined Salamander Eurycea guttolineata Southern Two-lined Salamander Eurycea cirrigera Southern Toad Anaxyrus terrestris Reptiles (12) Alligator Snapping Turtle Macrochelys temminckii Stripe-necked Musk Turtle Sternotherus minor peltifer Razor-backed Musk Turtle Sternotherus carinatus Plestiodon anthracinus Coal Skink Western Wormsnake Carphophis vermis Common Rainbow Snake Farancia erytrogramma erytrogramma Eastern Hog-nosed Snake Heterodon platirhinos Harlequin Coralsnake Micrurus fulvius Timber Rattlesnake Crotalus horridus Pygmy Rattlesnake Sistrurus miliarius Eastern Wormsnake Carphophis amoenus Eastern Ribbonsnake Thamnophis saurita **Birds (16)** American Woodcock Scolopax minor Chuck-will's-widow Antrostomus carolinensis Chimney Swift Chaetura pelagica Bell's Vireo Vireo bellii Yellow-throated Vireo Vireo flavifrons Warbling Vireo Vireo gilvus Wood Thrush Hylocichla mustelina Worm-eating Warbler Helmitheros vermivorum Louisiana Waterthrush Parkesia motacilla Prothonotary Warbler Protonotaria citrea Swainson's Warbler Limnothlypis swainsonii Kentucky Warbler Geothlypis formosa American Redstart Setophaga ruticilla Hooded Warbler Setophaga citrina Yellow-throated Warbler Setophaga dominica Rusty Blackbird Euphagus carolinus Mammals (13) Southeastern Shrew Sorex longirostris Big Brown Bat Eptesicus fuscus Eastern Pipistrelle Perimyotis subflavus Rafinesque's Big-eared Bat Corynorhinus rafinesquii

Silver-haired Bat	Lasionycteris noctivagans
Southeastern Myotis	Myotis austroriparius
Northern Long-eared Bat	Myotis septentrionalis
Bachman's Fox Squirrel	Sciurus niger bachmani
Eastern Chipmunk	Tamias striatus
Golden Mouse	Ochrotomys nuttalli
Long-tailed Weasel	Mustela frenata
Eastern Spotted Skunk	Spilogale putorius
Ringtail	Bassariscus astutus
Plants (17)	
American Bladdernut	Staphylea trifolia
Broadleaf Barbaras-buttons	Marshallia trinervia
Canby's Bulrush	Schoenoplectus etuberculatus
Dwarf Filmy Fern	Trichomanes petersii
Florida Hedge-hyssop	Gratiola floridana
Green-fringe Orchid	Platanthera lacera
Indian Cucumber-root	Medeola virginiana
Louisiana Bluestar	Amsonia ludoviciana
Louisiana Quillwort	Isoetes louisianensis
Mountain Laurel	Kalmia latifolia
New York Fern	Thelypteris noveboracensis
Nodding Pogonia	Triphora trianthophora
Pyramid Magnolia	Magnolia pyramidata
Riverweed	Podostemum ceratophyllum
White Trout-lily	Erythronium albidum
Waxyleaf Meadowrue	Thalictrum revolutum
Yellowroot	Xanthorhiza simplicissima

The most impactful threat to this habitat is invasive species. Smaller-scale threats include impoundment of streams for reservoirs as well as natural system modification.

Small Stream Forest Threats Assessment: 1st Level Threat Scope Severity **Impact** Residential/Commercial Development N/A N/A N/A Agriculture/Aquaculture Small Extreme Low **Energy Production & Mining** Restricted Moderate Low Transportation & Service Corridors Small Moderate Low Biological Resource Use Moderate Restricted Low Human Intrusion/Disturbance N/A N/A N/A Low Natural System Modification Restricted Moderate Invasive & other Problematic Species Large Serious High N/A N/A Pollution N/A Geological Events N/A N/A N/A Climate Change & Severe Weather Pervasive Slight Low **Overall Calculated Threat Impact:** Low

- 1. Conduct a comprehensive statewide inventory on the status and condition of Louisiana's streams, including ownership patterns, landscape context, and uses.
- 2. Work with partners to develop guidelines and funding mechanisms for restoration of abandoned gravel mines.
- 3. Form a committee composed of gravel mining interests, LDEQ, LDNR, and other interested groups to develop BMPs for current and proposed gravel mines to prevent or reduce the impacts to streams and the surrounding forest habitat.
- 4. Support control of invasive species in this community type.
- 5. Discourage reservoirs whose footprint would destroy this habitat type, especially those that would affect high-quality streams.

o. Southern Mesophytic Hardwood Forest

Rarity Rank: S2/G1G2

Synonyms: Relict Northern Hardwood Forest, Bluffland Forest, Beech-Magnolia


Forest, Upland Hardwood Forest, Mixed Mesophytic Forest

Ecological Systems: CES203.556 East Gulf Coastal Plain Southern Loess Bluff Forest

CES203.476 East Gulf Coastal Plain Southern Mesic Slope Forest

General Description:

Southern Mesophytic Hardwood Forest is currently recognized in Louisiana only in the northwestern Florida Parishes, primarily in the Tunica Hills area. This hardwood forest develops on deep, fertile, circum-neutral to slightly alkaline loessial deposits that have eroded over thousands of years to form a characteristic highly-dissected landscape of high, narrow ridges, steep slopes, and deep ravines (usually with intermittent to permanent streams). These topographic characteristics create a relatively cool, moist micro-climate on the slopes and in the ravines. Thus, these dissected hills have sustained localized populations of some characteristic Appalachian species, principally herbaceous, thought to have originally migrated south ahead of advancing glaciers in the last ice-age.



Southern Mesophytic Hardwood Forest: Characteristic Plants		
Switchcane	Arundinaria gigantea	
Pawpaw	Asimina triloba	
Cherokee Caric Sedge	Carex cherokeensis	
American Beech	Fagus grandifolia	
American Holly	Ilex opaca	
Yellow Poplar	Liriodendron tulipifera	
Southern Magnolia	Magnolia grandiflora	
Red Mulberry	Morus rubra	
Cherrybark Oak	Quercus pagoda	
Foetid Trillium	Trillium foetidissimum	

Currently only about 25-50% of Louisiana's original 100,000 to 500,000 acres of Southern Mesophytic Forests is thought to remain intact (Smith 1993). Clearing for agriculture, forest type conversion, and development in West Feliciana Parish brought about loss, degradation, and fragmentation of these forests. Southern Mesophytic Forest is extremely susceptible to soil damage, particularly erosion stemming from any form of disturbance, such as logging or road building. In such cases, the very steep slopes and loess-derived soil experience frequent landslides (Quigley and Platt 1996). The largest protected tract of this habitat is found on Tunica Hills WMA which is 5,231 acres.



Southern Mesophytic Hardwood Forest SGCN (56)		
Non-crustacean Arthropods (3)		
Southern Unstriped Scorpion	Vaejovis carolinianus	
Yellow Brachycercus Mayfly	Sparbarus flavus	
Yucca Giant-Skipper	Megathymus yuccae	
Amphibians (5)		
Webster's Salamander	Plethodon websteri	
Eastern Spadefoot	Scaphiopus holbrookii	
Spotted Dusky Salamander	Desmognathus conanti	
Three-lined Salamander	Eurycea guttolineata	
Southern Two-lined Salamander	Eurycea cirregera	

Reptiles (7)	
Coal Skink	Plestiodon anthracinus
Eastern Hog-nosed Snake	Heterodon platirhinos
Timber Rattlesnake	Crotalus horridus
Pygmy Rattlesnake	Sistrurus miliarius
Gulf Coast Box Turtle	Terrapene carolina major
Eastern Wormsnake	Carphophis amoenus
Six-lined Racerunner	Aspidoscelis sexlineata
Birds (12)	
American Woodcock	Scolopax minor
Chuck-will's-widow	Antrostomus carolinensis
Chimney Swift	Chaetura pelagica
Yellow-throated Vireo	Vireo flavifrons
Wood Thrush	Hylocichla mustelina
Worm-eating Warbler	Helmitheros vermivorum
Louisiana Waterthrush	Parkesia motacilla
Swainson's Warbler	Limnothlypis swainsonii
Kentucky Warbler	Geothlypis formosa
American Redstart	Setophaga ruticilla
Hooded Warbler	Setophaga citrina
Yellow-throated Warbler	Setophaga dominica
Mammals (11)	•
Southeastern Shrew	Sorex longirostris
Big Brown Bat	Eptesicus fuscus
Eastern Pipistrelle	Perimyotis subflavus
Rafinesque's Big-eared Bat	Corynorhinus rafinesquii
Southeastern Myotis	Myotis austroriparius
Bachman's Fox Squirrel	Sciurus niger bachmani
Eastern Chipmunk	Tamias striatus
Golden Mouse	Ochrotomys nuttalli
Louisiana Black Bear	Ursus americanus luteolus
Long-tailed Weasel	Mustela frenata
Eastern Spotted Skunk	Spilogale putorius
Plants (18)	
Allegheny-spurge	Pachysandra procumbens
American Alumroot	Heuchera americana
American Ginseng	Panax quinquefolius
Bay Starvine	Schisandra glabra

Canada Enchanter's-nightshade	Circaea lutetiana ssp. canadensis
Canada Wild Ginger	Asarum canadense
Carolina Gentian	Frasera caroliniensis
Carpenter's Ground-cherry	Physalis carpenteri
Climbing Bittersweet	Celastrus scandens
Crested Coralroot	Hexalectris spicata
Glade Fern	Diplazium pycnocarpon
Low Erythrodes	Platythelys querceticola
Pyramid Magnolia	Magnolia pyramidata
Shadow-witch Orchid	Ponthieva racemosa
Silver False Spleenwort	Deparia acrostichoides
Virginia Saxifrage	Saxifraga virginiensis
White Baneberry	Actaea pachypoda
Woodland Bluegrass	Poa sylvestris

Conversion of this habitat to anthropogenic forests is expected to continue. Disturbance from several human sources, as well as invasive species, also threaten this habitat.

Southern Mesophytic Forest Threats Assessment:			
1st Level Threat	Scope	Severity	Impact
Residential/Commercial Development	Restricted	Extreme	Medium
Agriculture/Aquaculture	Restricted	Extreme	Medium
Energy Production & Mining Restricted Moderate Low		Low	
Transportation & Service Corridors	Restricted	Moderate	Low
Biological Resource Use	Restricted	Serious	Medium
Human Intrusion/Disturbance	Restricted	Moderate	Low
Natural System Modification	N/A	N/A	N/A
Invasive & other Problematic Species Large Slight Low		Low	
Pollution	N/A	N/A	N/A
Geological Events	N/A	N/A	N/A
Climate Change & Severe Weather N/A N/A N/A		N/A	
Overall Calculated Threat Impact: Medium			

- 1. Invest in protection of this habitat through land acquisition and conservation servitudes.
- 2. Partner with the Louisiana Office of State Parks (LOSP) to manage this habitat type on Tunica Hills State Preservation Area.
- 3. Provide funding for the control of invasive species in this habitat type.

p. Spruce Pine-Hardwood Flatwoods

Rarity Rank: S1/G1G2


Synonyms: Pine-Hardwood Flatwoods

Ecological Systems: CES203.557 East Gulf Coastal Plain Southern Loblolly-Hardwood

Flatwoods

General Description:

This flatwoods type is a natural mixed forest community endemic to the western Florida Parishes. A wetland variant of this community occupies poorly drained flats, depressional areas and small drainages (sometimes called "slashes") that occur in a mosaic with higher, non-wetland areas. Such higher areas support a mesic Spruce Pine-Hardwood Flatwood forest. Both variants are distinguished by the prevalence of Spruce Pine (*Pinus glabra*) over Loblolly Pine (*Pinus taeda*), although Loblolly Pine is usually present at some level. Hardwoods usually dominate the forest, but Spruce Pine can dominate areas within a stand. Soils are hydric, acidic silt loams including the Encrow, Gilbert and Springfield series. These soils are significantly higher in nutrient levels than those historically supporting the Longleaf Pine (*Pinus palustris*) communities occupying similar hydrologic settings in the eastern Florida Parishes (Smith 1996). This edaphic factor may have precluded Longleaf Pine from this community type. Historically, fire was likely not a major component in this community as the constituent plant species are not fire adapted and fuel conditions are not conducive to fire. Spruce Pine-Hardwood Flatwoods typically have a dense canopy resulting in heavy shading and, usually, a sparse understory. Palmetto is often an understory dominant.



89

Spruce Pine-Hardwood Flatwoods: Characteristic Plants		
Switchcane	Arundinaria gigantea	
Pignut Hickory	Carya glabra	
Sweetgum	Liquidambar styraciflua	
Spruce Pine	Pinus glabra	
Laurel Oak	Quercus laurifolia	
Cow Oak	Quercus michauxii	
Cherrybark Oak	Quercus pagoda	
Willow Oak	Quercus phellos	
Palmetto	Sabal minor	

Spruce Pine-Hardwood Flatwoods are restricted to Louisiana, occupying a narrow range in Livingston, East Baton Rouge and, potentially, Ascension Parishes. Pre-settlement acreage is estimated to have been 50,000 to 100,000 acres, with 10-25% currently remaining (Smith 1993). Protected occurrences of this habitat occur on Tickfaw State Park and Frenchtown Road Conservation Area.



Spruce Pine-Hardwood Flatwoods SGCN (35)		
Crustaceans (1)		
Flatnose Crawfish	Procambarus planirostris	
Amphibians (6)		
Four-toed Salamander	Hemidactylium scutatum	
Southern Dusky Salamander	Desmognathus auriculatus	
Gulf Coast Mud Salamander	Pseudotriton montanus flavissimus	
Spotted Dusky Salamander	Desmognathus conanti	
Three-lined Salamander	Eurycea guttolineata	
Southern Two-lined Salamander	Eurycea cirrigera	
Reptiles (8)		
Coal Skink	Plestiodon anthracinus	
Eastern Hog-nosed Snake	Heterodon platirhinos	

Pine Woods Littersnake	Rhadinaea flavilata
Timber Rattlesnake	Crotalus horridus
Pygmy Rattlesnake	Sistrurus miliarius
Gulf Coast Box Turtle	Terrapene carolina major
Eastern Wormsnake	Carphophis amoenus
Scarlet Kingsnake	Lampropeltis elapsoides
Birds (11)	
American Woodcock	Scolopax minor
Chuck-will's-widow	Antrostomus carolinensis
Chimney Swift	Chaetura pelagica
Yellow-throated Vireo	Vireo flavifrons
Wood Thrush	Hylocichla mustelina
Prothonotary Warbler	Protonotaria citrea
Swainson's Warbler	Limnothlypis swainsonii
Kentucky Warbler	Geothlypis formosa
American Redstart	Setophaga ruticilla
Hooded Warbler	Setophaga citrina
Rusty Blackbird	Euphagus carolinus
Mammals (9)	
Southeastern Shrew	Sorex longirostris
Southeastern Myotis	Myotis austroriparius
Big Brown Bat	Eptesicus fuscus
Eastern Pipistrelle	Perimyotis subflavus
Rafinesque's Big-eared Bat	Corynorhinus rafinesquii
Bachman's Fox Squirrel	Sciurus niger bachmani
Golden Mouse	Ochrotomys nuttalli
Long-tailed Weasel	Mustela frenata
Eastern Spotted Skunk	Spilogale putorius

The predominant threat to this habitat type is conversion to commercial and residential developments due to the rapid expansion of urbanization along the Interstate 12 corridor in the Florida Parishes. Other major factors threatening this association include conversion to commercial pine plantations and hydrological alterations. Invasive species further threaten this habitat.

Spruce Pine-Hardwood Flatwoods Threats Assessment:			
1st Level Threat	Scope	Severity	Impact
			Very
Residential/Commercial Development	Pervasive	Extreme	High
Agriculture/Aquaculture	Large	Extreme	High
Energy Production & Mining	Restricted	Slight	Low
Transportation & Service Corridors	Large	Moderate	Medium
Biological Resource Use	Restricted	Slight	Low
Human Intrusion/Disturbance	Restricted	Slight	Low
Natural System Modification	N/A	N/A	N/A
Invasive & other Problematic Species	Pervasive	Serious	High
Pollution	N/A	N/A	N/A
Geological Events	N/A	N/A	N/A
Climate Change & Severe Weather	N/A	N/A	N/A
Overall Calculated Threat Impact: High			

- 1. Continue surveys to determine the current extent and condition of this habitat type.
- 2. Elevate this habitat as a priority for protection efforts such as conservation servitudes and land acquisition.
- 3. Provide resources to public and private landowners for invasive species control in this habitat (especially for Chinese Tallow Tree and Chinese Privet).
- 4. Support production of Spruce Pine seedlings for distribution to landowners interested in restoring this habitat type.

El Will No FEMBER 2017

2. SAVANNAS AND WOODLANDS

a. Eastern Longleaf Pine Flatwoods Savanna

Rarity Rank: S1/G1

Synonyms: Pine Savanna, Pine Flatwood, Grass-Sedge Bog, Pitcher-Plant Prairie,

Pitcher-Plant Meadow, Pitcher-Plant Bog, Herbaceous Bog, Flatwood Bog

Ecological Systems: CES203.375 East Gulf Coastal Plain Near-Coast Pine Flatwoods


General Description:

Eastern Longleaf Pine Flatwood Savannas (Pine Savannas) are herb-dominated wetlands that are naturally sparsely stocked with Longleaf Pine. This community is most often dominated by numerous grasses and sedges in the understory, and is noted for very high plant diversity, including insectivorous plants and showy orchids and lilies. Pine Savannas historically dominated the Gulf Coastal Plain flatwoods regions of southeast and southwest Louisiana (Smith 1996).

Pine Savannas are found naturally on broad "flats" occupying poorly drained and seasonally saturated/flooded depressional areas. These communities are subject to a highly fluctuating water table, from surface saturation and shallow flooding in late fall/winter/early spring to growing-season drought. In the EGCP, Pine Savannas are commonly associated with mesic upland pine flatwoods intermingled on low ridges, and typically transition downslope to Slash Pine-Pondcypress/Hardwood Forest, Bayhead Swamp and/or Small Stream Forest (LNHP 2009). Soils in Eastern Longleaf Pine Flatwoods Savannas are hydric, very strongly acidic, nutrient-poor, fine sandy loams and silt loams that are low in organic matter. The surface soils may be underlain by an impeding, slowly permeable subsoil.

Fire, soil conditions, and a seasonally high water table work in concert to control community structure in Eastern Longleaf Pine Flatwood Savannas; however fire is considered the critical element in their maintenance. All of the species indigenous to pine savannas have evolved over millennia within a regime of frequent (once every 1 to 4 years) surface fires, and most depend on fire for perpetuation. Fire stimulates flowering and fruit/seed production of savanna herbs and shrubs, deters invasion by fire-intolerant woody vegetation, and exposes mineral soil for herb and Longleaf Pine seedlings to become established. In the absence of frequent burning, Pine Savannas quickly succeed into shrub/tree thickets, and sun-loving herbs are reduced and eventually eliminated (Smith 1996).

HABITAT CONSERVATION LA WAP—NOVEMBER 2019



Eastern Longleaf Pine Flatwoods Savanna: Characteristic Plants		
Bristleleaf Chaffhead	Carphephorus pseudoliatris	
Toothache Grass	Ctenium aromaticum	
Cutover Muhly	Muhlenbergia expansa	
Switch Grass	Panicum virgatum	
Longleaf Pine	Pinus palustris	
Savanna Meadow Beauty	Rhexia alifanus	
Yellow Meadow Beauty	Rhexia lutea	
Beak Sedges	Rhynchospora spp.	
Yellow Trumpet Pitcher Plant	Sarracenia alata	
Little Bluestem	Schizachyrium scoparium	
Coastal Plain Yellow-eyed-grass	Xyris ambigua	
Kral's Yellow-eyed Grass	Xyris stricta var. obscura	

Today, Eastern Longleaf Pine Flatwoods Savanna remnants are limited in size compared to the broad expanses that once existed. Historically, the eastern Florida Parishes of Louisiana were dominated by extensive stands of this habitat. Now barely 1% of the original estimated 100,000 to 500,000 acres of Eastern Longleaf Pine Flatwoods Savanna remains (Smith 1993). Habitat conversion, development, and timber production were initial factors in this habitat loss. Today there are a few thousand acres in small blocks scattered across this area. TNC protects and manages Eastern Longleaf Pine Flatwoods Savanna on portions of their Abita Creek, Lake Ramsey and Talisheek Pine



Wetlands Preserves. LDWF owns and manages Lake Ramsey WMA with 796 acres of savanna. This WMA is adjacent to TNC's Lake Ramsey Preserve. Big Branch NWR, Bogue Chitto NWR, and Pearl River WMA collectively contain "pine flatwoods" with remnants of savanna herbaceous flora, and some of these sites are in the process of being restored to Longleaf Pine systems. Wetland mitigation banking has become a valuable tool for restoring Eastern Longleaf Pine Flatwoods Savannas. Several mitigation banks located in close proximity to TNC preserves are protecting and restoring this habitat.

Eastern Longleaf Pine Flatwoods Savanna SGCN (89)		
Crustaceans (3)		
Gulf Crawfish	Procambarus shermani	
Flatwoods Digger	Fallicambarus oryktes	
Flatnose Crawfish	Procambarus planirostris	
Non-crustacean Arthropods (9)	<u>.</u>	
American Bumble Bee	Bombus pensylvanicus	
Little Metalmark	Calephelis virginiensis	
Georgia Satyr	Neonympha areolatus	
Lace-winged Roadside-Skipper	Amblyscirtes aesculapius	
Arogos Skipper	Atrytone arogos	
Yucca Giant-Skipper	Megathymus yuccae	
Monarch	Danaus plexippus	
Gulf Pine Sphinx	Lapara phaeobrachycerous	
Brou's Mallow Moth	Bagisara brouana	
Amphibians (7)		
Eastern Tiger Salamander	Ambystoma tigrinum tigrinum	
Four-toed Salamander	Hemidactylium scutatum	
Southern Dusky Salamander	Desmognathus auriculatus	

Ornate Chorus Frog Pseudacris ornata Eastern Spadefoot Scaphiopus holbrookii **Dusky Gopher Frog** Lithobates sevosus Southern Toad Anaxyrus terrestris Reptiles (11) Eastern Glass Lizard Ophisaurus ventralis Eastern Hog-nosed Snake Heterodon platirhinos Northern Mole Kingsnake Lampropeltis rhombomaculata Pine Woods Littersnake Rhadinaea flavilata Southeastern Crowned Snake Tantilla coronata Harlequin Coralsnake Micrurus fulvius Six-lined Racerunner Aspidoscelis sexlineata Eastern Ribbonsnake Thamnophis saurita Eastern Coachship Coluber flagellum Scarlet Kingsnake Lampropeltis elapsoides Scarletsnake Cemophora coccinea **Birds (18)** Colinus virginianus Northern Bobwhite Yellow Rail Coturnicops noveboracensis American Woodcock Scolopax minor Common Ground-Dove Columbina passerina Chuck-will's-widow Antrostomus carolinensis Chimney Swift Chaetura pelagica Red-headed Woodpecker Melanerpes erythrocephalus Red-cockaded Woodpecker Picoides borealis Southeastern American Kestrel Falco sparverius paulus Loggerhead Shrike Lanius ludovicianus Brown-headed Nuthatch Sitta pusilla Sedge Wren Cistothorus platensis Prairie Warbler Setophaga discolor Bachman's Sparrow Peucaea aestivalis Field Sparrow Spizella pusilla Grasshopper Sparrow Ammodramus savannarum Ammodramus henslowii Henslow's Sparrow Ammodramus leconteii Le Conte's Sparrow Mammals (5) Southeastern Shrew Sorex longirostris Bachman's Fox Squirrel Sciurus niger bachmani Eastern Harvest Mouse Reithrodontomys humulis

Long-tailed Weasel	Mustela frenata
Eastern Spotted Skunk	Spilogale putorius
Plants (36)	
Bog Flame Flower	Macranthera flammea
Boykin's Milkwort	Polygala boykinii
Branched Hedge-hyssop	Gratiola ramosa
Chapman's Beak Sedge	Rhynchospora chapmanii
Chapman's Milkwort	Polygala chapmanii
Ciliate Beak Sedge	Rhynchospora ciliaris
Coastal False Asphodel	Triantha racemosa
Coastal Plain False Foxglove	Agalinis aphylla
Death Camas	Zigadenus leimanthoides
Flat-fruit Beak Sedge	Rhynchospora compressa
Flax-leaf False Foxglove	Agalinis linifolia
Goldencrest	Lophiola aurea
Hooker's Milkwort	Polygala hookeri
Le Conte's Thistle	Cirsium lecontei
Leggett's Pinweed	Lechea pulchella
Littleleaf Milkwort	Polygala brevifolia
Low Nut Sedge	Scleria verticillata
Many-flowered Grass-pink	Calopogon multiflorus
Michaux's Milkweed	Asclepias michauxii
Night-flowering Wild Petunia	Ruellia noctiflora
Pale Grass-pink	Calopogon pallidus
Parrot Pitcher Plant	Sarracenia psittacina
Rough-hair Witchgrass	Dichanthelium strigosum var. glabrescens
Savanna Beak Sedge	Rhynchospora debilis
Scalloped Milkwort	Polygala crenata
Short-beard Plumegrass	Saccharum brevibarbe var. brevibarbe
Shortleaf Sneezeweed	Helenium brevifolium
Southern Red Lily	Lilium catesbaei
Sprawling Hoary-pea	Tephrosia hispidula
Spreading Pogonia	Cleistes bifaria
Spring Hill Flax	Linum macrocarpum
Staghorn Clubmoss	Lycopodiella cernua var. cernua
Thread-stem False Foxglove	Agalinis filicaulis
Tracy's Sundew	Drosera tracyi
Yellow Butterwort	Pinguicula lutea
Yellow Fringeless Orchid	Platanthera integra

This habitat occurs in a rapidly developing part of the state, and is threatened by residential and commercial development and disturbance from human interface. This habitat is fire-dependent, and is threatened by fire exclusion and inadequate fire. Invasive species also pose a threat.

Eastern Longleaf Pine Flatwoods Savanna Threats Assessment:			
1st Level Threat	Scope	Severity	Impact
Residential/Commercial Development	Restricted	Extreme	Medium
Agriculture/Aquaculture	Restricted	Extreme	Medium
Energy Production & Mining Large Moderate Medi		Medium	
Transportation & Service Corridors	Restricted	Slight	Low
Biological Resource Use	N/A	N/A	N/A
Human Intrusion/Disturbance	Small	Slight	Low
Natural System Modification	Large	Serious	High
Invasive & other Problematic Species	Pervasive	Moderate	Medium
Pollution	Restricted	Serious	Medium
Geological Events	N/A	N/A	N/A
Climate Change & Severe Weather	N/A	N/A	N/A
Overall Calculated Threat Impact: High			

- 1. Prioritize this habitat type for inventory to determine extent and condition with a focus on identifying the surrounding landscape context (e.g., residential developments, etc.) that might be affected by prescribed burning.
- 2. Carry out habitat assessments and botanical and zoological surveys on mitigation banks supporting this habitat; work with USACE and mitigation bank sponsors to maximize ecological value of this habitat on mitigation banks.
- 3. Educate landowners, adjacent residents, developers, parishes, and the general public about the crucial role of prescribed burning in the management of Longleaf Pine systems and promote the advantages of growing Longleaf Pine and associated herbaceous ground cover.
- 4. Work with the Longleaf Alliance to incorporate their strategies for Longleaf Pine management and restoration into current restoration efforts.
- 5. Target this habitat for acquisition from willing sellers, protection (e.g., servitudes), and stewardship implementation. This includes pursuing tracts that are degraded but restorable with timber harvesting and prescribed fire, i.e. recoverable with management, and not requiring re-establishment of herbaceous ground cover plants "from scratch".

b. Eastern Upland Longleaf Pine Woodland

Rarity Rank: S1/G1G2

Synonyms: Sandhill Pine Forest

Ecological Systems: CES203.496 East Gulf Coastal Plain Interior Upland Longleaf Pine

Woodland

General Description:

This community type occurs in the hilly uplands of the central and eastern Florida Parishes of Louisiana. It occurs on acidic sandy loams, loamy sands, and acidic clays associated with Pleistocene terraces. This community is characteristically dissected by small to large creek bottoms. Longleaf Pine is the dominant overstory species, and where fire has frequently occurred, it is often the only canopy species. Where fire is less frequent or suppressed, a number of overstory associates may occur. The herbaceous flora may be exceedingly diverse if fire has frequently occurred. Grasses, composites, legumes, and mints are predominant in the ground cover. This community is home to the Gopher Tortoise (*Gopherus polyphemus*), a federally-listed threatened species, which depends on the sandy soils and open herbaceous understory for survival.



Eastern Upland Longleaf Pine Woodland: Characteristic Plants		
Split-Beard Bluestem	Andropogon ternarius	
Arrowfeather Threeawn	Aristida purpurascens var. virgata	
Roundhead Lespedeza	Lespedeza capitata	
Blazing Stars	Liatris spp.	
Longleaf Pine	Pinus palustris	
Bracken Fern	Pteridium aquilinum	
Southern Red Oak	Quercus falcata	
Blackjack Oak	Quercus marilandica	
Post Oak	Quercus stellata	
Little Bluestem	Schizachyrium scoparium	
Slender Bluestem	Schizachyrium tenerum	
Pineywoods Dropseed	Sporobolus junceus	
Goat's Rue	Tephrosia virginiana	

Historically, the eastern Florida Parishes of Louisiana were dominated by extensive stands of Longleaf Pine. Now only 1-5% of the original estimated 1 to 2 million acres of Eastern Upland Longleaf Pine Woodland remain (Smith 1993, 1999). Habitat conversion, development, and fire exclusion are factors in this habitat loss. Today there are a few thousand acres in small blocks scattered across this area. LDWF owns and manages Sandy Hollow WMA which is the largest tract of Eastern Upland Longleaf Pine Woodland remaining in Louisiana. LDWF also manages an Eastern Upland Longleaf Pine tract owned by the Tangipahoa Parish School Board. Other areas



containing high quality Eastern Upland Longleaf Pine Woodland include Camp Whispering Pines, owned by the Girl Scout Council of Southeast Louisiana, and Louisiana State University's (LSU) Lee Memorial Forest. There are several tracts of recoverable habitat on private lands scattered in the eastern Florida Parishes, some of which are enrolled in the NRCS Longleaf Pine Initiative which provides funding for habitat restoration, and some properties have and may continue to receive assistance with prescribed fire through LDWF programs.

Eastern Upland Longleaf Pine Woodland SGCN (64)		
Crustaceans (1)		
Flatwoods Digger	Fallicambarus oryktes	
	·	
Non-crustacean Arthropods (6)		

Florida Harvester Ant Pogonomyrmex badius American Bumble Bee Bombus pensylvanicus Mottled Duskywing Erynnis martialis Dusky Roadside-Skipper Amblyscirtes alternata Yucca Giant-Skipper Megathymus yuccae Monarch Danaus plexippus Amphibians (4) Ornate Chorus Frog Pseudacris ornata Eastern Spadefoot Scaphiopus holbrookii **Dusky Gopher Frog** Lithobates sevosus Southern Toad Anaxyrus terrestris Reptiles (13) Gopher Tortoise Gopherus polyphemus Eastern Glass Lizard Ophisaurus ventralis Eastern Hog-nosed Snake Heterodon platirhinos Lampropeltis rhombomaculata Northern Mole Kingsnake Black Pinesnake Pituophis melanoleucus lodingi Southeastern Crowned Snake Tantilla coronata Harlequin Coralsnake Micrurus fulvius Eastern Diamond-backed Rattlesnake Crotalus adamanteus Pygmy Rattlesnake Sistrurus miliarius Six-lined Racerunner Aspidoscelis sexlineata Eastern Coachwhip Coluber flagellum Scarlet Kingsnake Lampropeltis elapsoides Scarletsnake Cemophora coccinea **Birds (18)** Northern Bobwhite Colinus virginianus American Woodcock Scolopax minor Common Ground-Dove Columbina passerina Chuck-will's-widow Antrostomus carolinensis Chimney Swift Chaetura pelagica Red-headed Woodpecker Melanerpes erythrocephalus Red-cockaded Woodpecker Picoides borealis Southeastern American Kestrel Falco sparverius paulus Loggerhead Shrike Lanius ludovicianus Brown-headed Nuthatch Sitta pusilla Sedge Wren Cistothorus platensis Prairie Warbler Setophaga discolor Bachman's Sparrow Peucaea aestivalis

Field Sparrow	Spizella pusilla
Grasshopper Sparrow	Ammodramus savannarum
Henslow's Sparrow	Ammodramus henslowii
Le Conte's Sparrow	Ammodramus leconteii
Eastern Meadowlark	Sturnella magna
Mammals (6)	
Bachman's Fox Squirrel	Sciurus niger bachmani
Southeastern Shrew	Sorex longirostris
Big Brown Bat	Eptesicus fuscus
Eastern Pipistrelle	Perimyotis subflavus
Long-tailed Weasel	Mustela frenata
Eastern Spotted Skunk	Spilogale putorius
Plants (16)	-
Alabama Grape Fern	Botrychium jenmanii
Boykin's Milkwort	Polygala boykinii
Carolina Fluff Grass	Tridens carolinianus
Dwarf Gray Willow	Salix humilis var. tristis
Fly-poison	Amianthium muscitoxicum
Illinois Pinweed	Lechea racemulosa
Incised Groovebur	Agrimonia incisa
Lady Lupine	Lupinus villosus
Michaux's Milkweed	Asclepias michauxii
Narrowleaf Whitetop Aster	Sericocarpus linifolius
One-flowered Broomrape	Orobanche uniflora
Rough-hair Witch Grass	Dichanthelium strigosum var. leucoblepharis
Sand Hickory	Carya pallida
Scarlet Oak	Quercus coccinea
Thymeleaf Pinweed	Lechea minor
Wild Coco Orchid	Pteroglossaspis ecristata

Most of the historical extent of this habitat has already been converted to anthropogenic forests, and much has been lost to residential and commercial development. The most pressing threats to remaining occurrences are inadequate fire and invasive species.

HABITAT CONSERVATION LA WAP—NOVEMBER 2019

Eastern Upland Longleaf Pine Woodland Threats Assessment: 1st Level Threat Scope Severity **Impact** Residential/Commercial Development Restricted Moderate Low Agriculture/Aquaculture Small Extreme Low **Energy Production & Mining** Small Moderate Low Transportation & Service Corridors Restricted Moderate Low Biological Resource Use Small Moderate Low Human Intrusion/Disturbance Small Low Slight Natural System Modification Large Serious High Invasive & other Problematic Species Large Moderate Medium Pollution Small Slight Low Geological Events N/A N/A N/A N/A Climate Change & Severe Weather N/A N/A **Overall Calculated Threat Impact:** Medium

- 1. Educate landowners, adjacent residents, developers, and the general public about the crucial role of prescribed burning in the management of Longleaf Pine systems, the advantages of growing Longleaf Pine and associated herbaceous ground cover, and promote value-added products produced from Longleaf Pine to encourage landowners to replant Longleaf Pine instead of Loblolly Pine.
- 2. Continue to provide cost share funds through programs such as Prescribed Burn Initiatives (PBI) to reduce or eliminate landowners' costs associated with conducting prescribed burns on their property.
- 3. Work with the Longleaf Alliance to incorporate their strategies for Longleaf Pine management and restoration into current restoration efforts.
- 4. Target this habitat for acquisition from willing sellers, protection (e.g., servitudes), and stewardship implementation. This includes pursuing tracts that are degraded but restorable with timber harvesting and prescribed fire, i.e. recoverable with management, and not requiring re-establishment of herbaceous ground cover plants "from scratch".

c. Shortleaf Pine/Oak-Hickory Woodland

Rarity Rank: S1/G2G3

Synonyms: Shortleaf Pine-Oak, Oak-Hickory Forest

Ecological Systems: CES203.378 West Gulf Coastal Plain Pine-Hardwood Forest

CES203.506 East Gulf Coastal Plain Interior Shortleaf Pine-Oak

Forest

General Description:

The Shortleaf Pine/Oak-Hickory Woodland community occurs on dry hills, principally in central and northern Louisiana, as well as in the Florida Parishes. In the Upper West Gulf Coastal Plain (UWGCP), this was the most prevalent habitat on the landscape (i.e., it was the matrix community). The overstory is composed of a combination of Shortleaf Pine and various dry-sited hardwood species. The ground cover was historically grassy and similar to that of Longleaf Pine systems. However, the ground cover in Shortleaf Pine/Oak-Hickory Woodlands was likely variable and possessed some shaded areas with associated shade-loving plants, versus large continuous stands of sun-loving plants found in Longleaf Pine grasslands. Fire is an important process in this community, and historical fire frequency is thought to have been 5 to 15 years (Martin and Smith 1993).



Shortleaf Pine/Oak-Hickory Woodland: Characteristic Plants				
Mockernut Hickory	Carya alba			
Black Hickory	Carya texana			
Woods Oats	Chasmanthium laxum var. sessiliflorum			
Rattlesnake Master	Eryngium yuccifolium			
Shortleaf Pine	Pinus echinata			
Southern Red Oak	Quercus falcata			
Bluejack Oak	Quercus incana			
Post Oak	Quercus stellata			
Little Bluestem	Schizachyrium scoparium			
Tree Huckleberry	Vaccinium arboreum			

There was an estimated 4-6 million acres of Shortleaf Pine/Oak-Hickory Forest in Louisiana and, of this original extent, 5-10% is thought to remain today (Smith 1993). Most of this acreage was in northwestern Louisiana in the UWGCP. Shortleaf Pine/Oak-Hickory Forests possessing both the overstory and characteristic herbaceous ground cover are extremely rare.



Shortleaf Pine-Oak-Hickory Woodland SGCN (57)				
Crustaceans (2)	•			
Flatwoods Digger	Fallicambarus oryktes			
Pine Hills Digger	Fallicambarus dissitus			
Non-crustacean Arthropods (1)				
Lace-winged Roadside-Skipper	Amblyscirtes aesculapius			
Amphibians (5)				
Southern Red-backed Salamander	Plethodon serratus			
Louisiana Slimy Salamander	Plethodon kisatchie			
Strecker's Chorus Frog	Pseudacris streckeri			
Southern Crawfish Frog	Lithobates areolatus areolatus			
Southern Toad	Anaxyrus terrestris			
Reptiles (15)				
Western Slender Glass Lizard	Ophisaurus attenuatus attenuatus			

Eastern Glass Lizard Ophisaurus ventralis Southern Prairie Skink Plestiodon septentrionalis obtusirostris Coal Skink Plestiodon anthracinus Western Wormsnake Carphophis vermis Eastern Hog-nosed Snake Heterodon platirhinos Northern Mole Kingsnake Lampropeltis rhombomaculata Crotalus horridus Timber Rattlesnake Sistrurus miliarius Pygmy Rattlesnake Six-lined Racerunner Aspidoscelis sexlineata Eastern Wormsnake Carphophis amoenus Eastern Ribbonsnake Thamnophis suarita Eastern Coachwhip Coluber flagellum Scarlet Kingsnake Lampropeltis elapsoides Scarletsnake Cemophora coccinea **Birds (21)** American Woodcock Scolopax minor Columbina passerina Common Ground-Dove Greater Roadrunner Geococcyx californianus Chuck-will's-widow Antrostomus carolinensis Chimney Swift Chaetura pelagica Red-headed Woodpecker Melanerpes erythrocephalus Red-cockaded Woodpecker Picoides borealis Yellow-throated Vireo Vireo flavifrons White-breasted Nuthatch Sitta carolinensis Brown-headed Nuthatch Sitta pusilla Wood Thrush Hylocichla mustelina Worm-eating Warbler Helmitheros vermivorum Swainson's Warbler Limnothlypis swainsonii Kentucky Warbler Geothlypis formosa Hooded Warbler Setophaga citrina Bachman's Sparrow Peucaea aestivalis Spizella pusilla Field Sparrow Grasshopper Sparrow Ammodramus savannarum Henslow's Sparrow Ammodramus henslowii Painted Bunting Passerina ciris Rusty Blackbird Euphagus carolinus Mammals (13) Sorex longirostris Southeastern Shrew Big Brown Bat Eptesicus fuscus Eastern Pipistrelle Perimyotis subflavus

Rafinesque's Big-eared Bat	Corynorhinus rafinesquii		
Bachman's Fox Squirrel	Sciurus niger bachmani		
Eastern Chipmunk	Tamias striatus		
Oak Ridge Pocket Gopher	Geomys breviceps breviceps		
Baird's Pocket Gopher	Geomys breviceps sagittatus		
Golden Mouse	Ochrotomys nuttalli		
Louisiana Black Bear	Ursus americanus luteolus		
Long-tailed Weasel	Mustela frenata		
Eastern Spotted Skunk	Spilogale putorius		
Ringtail	Bassariscus astutus		

Due to prior conversion to anthropogenic forests and fire exclusion, this habitat is extremely rare today. Habitat conversion and inadequate fire continue to threaten remaining occurrences. Habitat destruction, disturbance, and fragmentation from mineral extraction operations also impact this habitat.

Shortleaf Pine/Oak Hickory Woodland Threats Assessment:						
1st Level Threat	Scope	Severity	Impact			
Residential/Commercial Development	Restricted	Serious	Medium			
Agriculture/Aquaculture	Restricted	Extreme	Medium			
Energy Production & Mining	Large	Serious	High			
Transportation & Service Corridors	Large	Slight	Low			
Biological Resource Use	Restricted	Moderate	Low			
Human Intrusion/Disturbance	N/A	N/A	N/A			
Natural System Modification	Large	Moderate	Medium			
Invasive & other Problematic Species	Large	Slight	Low			
Pollution	N/A	N/A	N/A			
Geological Events	N/A	N/A	N/A			
Climate Change & Severe Weather	N/A	N/A	N/A			
Overall Calculated Threat Impact: Medium						

- 1. Continue surveys to determine the current extent and condition of this habitat type.
- 2. Develop DFCs for restoration of this habitat type including appropriate fire regimes and herbicide uses.
- 3. Work with the U.S. Forest Service (USFS), Department of Defense (DOD), and Office of State Lands (LOSL) to encourage the conservation and restoration of this habitat where it exists on public lands.

- 4. Support the production and planting of locally adapted Shortleaf Pine seedlings for restoration efforts.
- 5. Develop partnerships with federal and state agencies, NGO's, and others to form a Shortleaf Pine Initiative.
- 6. Prioritize this habitat type for stewardship efforts on private lands; include this habitat in future prescribed burn initiatives.
- 7. Prioritize this community type for protection efforts such as cooperative agreements and acquisition from willing sellers; in addition to high-quality examples of this habitat, these efforts should target large blocks of land currently not supporting identifiable examples which can then be restored by aggressive harvesting of off-site pine species, replanting of Shortleaf Pine, and prescribed burning.

HABITAT CONSERVATION LA WAP—NOVEMBER 2019

d. Slash Pine-Pondcypress/Hardwood Woodland

Rarity Rank: S2/G2?

Synonyms: Slash Pine-Hardwood

Ecological Systems: CES203.375 East Gulf Coastal Plain Near-Coast Pine Flatwoods


General Description:

This wetland habitat is restricted to the wet, acidic flatwoods on the far eastern Pleistocene Prairie Terrace of Louisiana's EGCP. Slash Pine-Pondcypress/Hardwood Woodlands are situated in a hydrologic/topographic transitional zone between the higher, "drier" Eastern Longleaf Pine Flatwoods Savannas and the lower, wetter Bayhead Swamps. This habitat may also be present on broad flats that were historically partially protected from frequent surface fires by surrounding Bayhead Swamps. Soils of the Slash Pine-Pondcypress Woodlands are hydric, strongly acidic, and nutrient poor silt loams and fine sandy loams. Two principal soils are Myatt fine sandy loam and Guyton silt loam. Surface soils are typically saturated for much of the year, and shallow water may be present in the late fall, winter, and early spring, and after rains during the growing season.

This habitat seems to vary considerably in structure and somewhat in composition from one site to another, apparently as a consequence of minor variations in topography, soil conditions, hydrology, and fire regimes (LNHP 2009; Teague et al. 1995). Existing examples of this habitat encompass both dense-canopied forested wetlands as well as open sunny savanna-like areas supporting lush grass and sedge dominated understories. Whether woodland or savanna conditions prevail is dependent on fire, disturbance, or other factors that impact tree recruitment and growth.

Slash Pine-Pondcypress/Hardwood Woodlands evolved with recurrent lightning-season ground fires, and regular light surface fire appears critical in maintaining this community. Both Slash Pine and Pondcypress are fire-adapted species and can survive fires once they attain a certain size; however, neither is as fire resistant as Longleaf Pine. The natural fire return interval of this community is difficult to estimate but is tentatively believed to have averaged between 5 and 20 years. This frequency would periodically allow for the regeneration of Slash Pine, Pondcypress, and associated hardwoods during the longer fire return intervals, as well as preclude complete dominance of the site by hardwoods (Smith 1996).

HABITAT CONSERVATION LA WAP—NOVEMBER 2019



Slash Pine-Pondcypress/Hardwood Woodland: Characteristic Plants		
White Titi	Cyrilla racemiflora	
Big Gallberry	Ilex coriacea	
Myrtle Holly	Ilex myrtifolia	
Foxtail Clubmoss	Lycopodiella alopecuroides	
Sweetbay Magnolia	Magnolia virginiana	
Swamp Blackgum	Nyssa biflora	
Slash Pine	Pinus elliotii	
Broadfruit Horned Beak Sedge	Rhynchospora careyana	
Yellow Trumpet Pitcher Plant	Sarracenia alata	
Pondcypress	Taxodium ascendens	
Fringed Yellow-eyed-grass	Xyris fimbriata	
Pineland Yellow-eyed-grass	Xyris stricta var. stricta	

In the EGCP of Louisiana, Slash Pine-Pondcypress/Hardwood Woodland is primarily associated with Eastern Longleaf Pine Flatwoods Savanna and Bayhead Swamp. Pre-settlement extent of this habitat is estimated at 50,000 to 100,000 acres, with 10-25% currently remaining (Smith 1993, Smith 1999). Protected examples occur on TNC's Talisheek Pine Wetlands and Abita Creek Flatwoods Preserves, as well as several nearby mitigation banks.



Slash Pine-Pondcypress-Hardwood	Woodland SGCN (50)
Crustaceans (1)	
Flatnose Crawfish	Procambarus planirostris
Non-crustacean Arthropods (2)	
Arogos Skipper	Atrytone arogos
Brou's Mallow Moth	Bagisara brouana
Amphibians (12)	
Eastern Tiger Salamander	Ambystoma tigrinum tigrinum
Four-toed Salamander	Hemidactylium scutatum
Southern Dusky Salamander	Desmognathus auriculatus
Gulf Coast Mud Salamander	Pseudotriton montanus flavissimus
Ornate Chorus Frog	Pseudacris ornata
Eastern Spadefoot	Scaphiopus holbrookii
Dusky Gopher Frog	Lithobates sevosus
Small-mouthed Salamander	Ambystoma texanum
Spotted Dusky Salamander	Desmognathus conanti
Three-lined Salamander	Eurycea guttolineata
Southern Two-lined Salamander	Eurycea cirrigera
Gray Treefrog	Hyla versicolor
Reptiles (10)	
Eastern Glass Lizard	Ophisaurus ventralis
Coal Skink	Plestiodon anthracinus
Eastern Hog-nosed Snake	Heterodon platirhinos
Pine Woods Littersnake	Rhadinaea flavilata
Eastern Diamond-backed Rattlesnake	Crotalus adamanteus
Pygmy Rattlesnake	Sistrurus miliarius

Gulf Coast Box Turtle	Terrapene carolina major		
Eastern Ribbonsnake	Thamnophis saurita		
Scarlet Kingsnake	Lampropeltis elapsoides		
Scarletsnake	Cemophora coccinea		
Birds (10)			
Swallow-tailed Kite	Elanoides forficatus		
American Woodcock	Scolopax minor		
Chuck-will's-widow	Antrostomus carolinensis		
Chimney Swift	Chaetura pelagica		
Yellow-throated Vireo	Vireo flavifrons		
Prothonotary Warbler	Protonotaria citrea		
Kentucky Warbler	Geothlypis formosa		
American Redstart	Setophaga ruticilla		
Hooded Warbler	Setophaga citrina		
Yellow-throated Warbler	Setophaga dominica		
Mammals (9)			
Southeastern Shrew	Sorex longirostris		
Southeastern Myotis	Myotis austroriparius		
Big Brown Bat	Eptesicus fuscus		
Eastern Pipistrelle	Perimyotis subflavus		
Rafinesque's Big-eared Bat	Corynorhinus rafinesquii		
Bachman's Fox Squirrel	Sciurus niger bachmani		
Golden Mouse	Ochrotomys nuttalli		
Long-tailed Weasel	Mustela frenata		
Eastern Spotted Skunk	Spilogale putorius		
Plants (6)			
Acid-swamp Yellow-eyed-grass	Xyris serotina		
Georgia Tickseed	Coreopsis nudata		
Parrot Pitcher Plant	Sarracenia psittacina		
Pineland Yellow-eyed-grass	Xyris stricta var. stricta		
Pink Bog Button	Sclerolepis uniflora		
Spoonleaf Sundew	Drosera intermedia		

Threats Affecting Habitat:

Conversion to anthropogenic habitats has affected this habitat and is expected to continue, along with fire exclusion and disturbance from human activities.

HABITAT CONSERVATION LA WAP-NOVEMBER 2019

Slash Pine-Pondcypress/Hardwood Woodland Threats Assessment: 1st Level Threat Scope **Severity Impact** Slight Residential/Commercial Development Small Low Agriculture/Aquaculture Restricted Serious Medium **Energy Production & Mining** Restricted Moderate Low Transportation & Service Corridors Restricted Moderate Low Biological Resource Use Small Moderate Low Human Intrusion/Disturbance Small Slight Low Natural System Modification Restricted Moderate Low Invasive & other Problematic Species Large Moderate Medium Restricted Pollution Slight Low Geological Events N/A N/A N/A Climate Change & Severe Weather Pervasive Slight Low **Overall Calculated Threat Impact:** Medium

- 1. Conduct surveys to determine the extent and condition of this habitat type with a focus on identifying the surrounding landscape context (e.g., residential developments, etc.) that might affect prescribed burning.
- 2. Continue to provide cost share funds for landowners to reduce or eliminate costs associated with conducting prescribed burns on their property.
- 3. Continue to work with USACE, other mitigation bank regulatory bodies, and mitigation bank sponsors to ensure correct identification and maximal ecological value of this habitat.
- 4. Create opportunities for acquisition and stewardship of this habitat type, including targeting occurrences that are degraded but recoverable with timber harvesting and prescribed fire.

INDIAN CONSERVATION

e. Western Longleaf Pine Flatwoods Savanna

Rarity Rank: Acidic - S2/G2G3; Saline - S1/G1

Synonyms: Open Savanna, Pine Flatwoods, Coastal Meadow, Pine Meadow,

Pine Barren

Ecological Systems: CES203.191 West Gulf Coastal Plain Wet Longleaf Pine Savanna

and Flatwoods

General Description:

Western Longleaf Pine Flatwoods Savanna includes both acidic (S1S2) and saline (sodic) types (S1). Saline Western Longleaf Pine Flatwoods Savannas occur mainly on Brimstone Silt Loam, which is a sodic or alkali soil. Pine savannas are floristically rich, herb-dominated wetlands that are naturally sparsely stocked with Longleaf Pine (*Pinus palustris*). Pine Savannas historically dominated the Gulf Coastal Plain flatwood regions of southeast and southwest Louisiana. The term "savanna" is classically used to describe expansive grassland areas possessing scattered trees. Wet savannas in the WGCP occupy the poorly drained and seasonally saturated/flooded depressional areas and low flats, whereas the non-wetland flatwoods occupy better drained low ridges. Essentially, Western Upland Longleaf Pine Woodland is found on pimple mounds within the flatwoods. Pimple mounds are small soil mounds resulting from wind deposition of soil during historical droughts (Siefert et al. 2009). Pine Savannas experience a highly fluctuating water table, ranging from surface saturation/shallow flooding in late fall/winter/early spring to growing season drought. Soils are hydric, very strongly acidic, nutrient poor, fine sandy loams and silt loams, and are low in organic matter. The surface soils for both eastern and western types may be underlain by slowly permeable subsoil through which air and water move slowly.

The only known extant Louisiana occurrences of *Schwalbea americana* (American Chaffseed), which is federally-listed as endangered, are found on pimple mounds in Western Longleaf Pine Flatwoods Savannas in Allen and Beauregard Parishes. This species is also known historically from Calcasieu and Rapides Parishes. Various species belonging to the lily family (Liliaceae), sunflower family (Asteraceae), and orchid family (Orchidaceae) are also prominent. Club-mosses (*Lycopodium* spp.) and peat moss (*Sphagnum* spp.) are often conspicuous. Frequent fire is a major factor controlling species occurrence and community structure. Without frequent fire (particularly growing season burns which more accurately mimic historical fire regimes), shrubs and trees, especially Loblolly and Slash Pines, will gain dominance and eventually eliminate the herbaceous flora.

HABITAT CONSERVATION LA WAP—NOVEMBER 2019



Western Longleaf Pine Flatwoods Savanna: Characteristic Plants			
Acidic			
Cutover Muhly	Muhlenbergia expansa		
Savanna Meadow Beauty	Rhexia alifanus		
Yellow Meadow Beauty	Rhexia lutea		
Beak Sedges	Rhynchospora spp.		
Little Bluestem	Schizachyrium scoparium		
Slender Bluestem	Schizachyrium tenerum (pimple mounds)		
Coastal Plain Yellow-eyed-grass	Xyris ambigua		
Carolina Yellow-eyed-grass	Xyris caroliniana (pimple mounds)		
Saline (Sodic/Alkali)			
Rayless Goldenrod	Bigelowia nuttallii		
Yellow Puff	Neptunia lutea		
Silveus Dropseed	Sporobolus silveanus		
Gulf Cordgrass	Spartina spartinae		

Western Longleaf Pine Flatwoods Savannas and embedded habitats are highly threatened and much reduced from their original extent. This habitat is estimated to have occupied 1,000,000 to 2,000,000 acres in pre-settlement times with an estimated 1-5% remaining (Smith 1993).

Most extant Western Longleaf Pine Flatwoods Savannas occur on private land. A combination of factors has favored them during the last 100 years, including utilization as rangeland (involving frequent burning). Several examples are captured by conservation lands owned by TNC, and several sites are



protected in wetland mitigation banks. Wetland mitigation banking is emerging as an important tool for conservation of this habitat. Habitat restoration on mitigation banks involves harvesting off-site pine species and prescribed burning. Recovery potential in degraded examples varies depending on the site history. In some cases, much of the diverse herbaceous ground cover has returned with reintroduction of fire.

Western Longleaf Pine Flatwoods Savanna SGCN (57)		
Crustaceans (1)	. ,	
Pine Hills Digger	Fallicambarus dissitus	
Non-crustacean Arthropods (5)		
Texas Brown Tarantula	Aphonopelma hentzi	
American Bumble Bee	Bombus pensylvanicus	
Little Metalmark	Calephelis virginiensis	
Monarch	Danaus plexippus	
Gulf Pine Sphinx	Lapara phaeobrachycerous	
Amphibians (3)		
Eastern Tiger Salamander	Ambystoma tigrinum tigrinum	
Southern Crawfish Frog	Lithobates areolatus areolatus	
Gray Treefrog	Hyla versicolor	
Reptiles (5)	.	
Western Slender Glass Lizard	Ophisaurus attenuatus attenuatus	
Eastern Hog-nosed Snake	Heterodon platirhinos	
Western Chicken Turtle	Deirochelys reticularia miaria	
Eastern Coachwhip	Coluber flagellum	
Scarletsnake	Cemophora coccinea	
71. L. (10)		
Birds (18)		

Northern Bobwhite Colinus virginianus Yellow Rail Coturnicops noveboracensis American Woodcock Scolopax minor Common Ground-Dove Columbina passerina Greater Roadrunner Geococcyx californianus Chuck-will's-widow Antrostomus carolinensis Red-headed Woodpecker Melanerpes erythrocephalus Red-cockaded Woodpecker Picoides borealis White-breasted Nuthatch Sitta carolinensis Brown-headed Nuthatch Sitta pusilla Sedge Wren Cistothorus platensis Loggerhead Shrike Lanius ludovicianus Prairie Warbler Setophaga discolor Peucaea aestivalis Bachman's Sparrow Spizella pusilla Field Sparrow Grasshopper Sparrow Ammodramus savannarum Henslow's Sparrow Ammodramus henslowii Ammodramus leconteii Le Conte's Sparrow Mammals (3) Eastern Harvest Mouse Reithrodontomys humulis Long-tailed Weasel Mustela frenata Eastern Spotted Skunk Spilogale putorius Plants (22) American Chaffseed Schwalbea americana Arkansas Leastdaisy Chaetopappa asteroides Boykin's Milkwort Polygala boykinii Chapman's Milkwort Polygala chapmanii Coastal Plain Lobelia Lobelia flaccidifolia **Dotted Gayfeather** Liatris punctata Flat-fruit Beak Sedge Rhynchospora compressa Rough-hair Witch Grass Dichanthelium strigosum var. leucoblepharis Branched Hedge-hyssop Gratiola ramosa Oklahoma Grass-pink Calopogon oklahomensis Thread-stem False Foxglove Agalinis filicaulis Rosinweed Sunflower Helianthus silphioides Rough-hair Witch Grass Dichanthelium strigosum var. leucoblepharis Savanna Beak Sedge Rhynchospora debilis Scalloped Milkwort Polygala crenata Silveus Dropseed Sporobolus silveanus Pale False Foxglove Agalinis skinneriana

Prairie Evening Primrose	Oenothera pilosella ssp. sessilis	
Small-fruit Seedbox	Ludwigia microcarpa	
Spreading Beak Sedge	Rhynchospora divergens	
Wand Blackroot	Pterocaulon virgatum	
Wild Coco Orchid	Pteroglossaspis ecristata	

Threats Affecting Habitat:

Threats include conversion to Slash or Loblolly Pine plantations, residential/commercial development, fire exclusion or inappropriate fire regime, hydrological alterations, contamination by chemicals (herbicides, fertilizers), and physical damage from timber harvesting/planting activities (Smith 1996). Invasive species also threaten this habitat.

Western Longleaf Pine Flatwoods Savanna Threats Assessment:			
1st Level Threat	Scope	Severity	Impact
Residential/Commercial Development	Large	Moderate	Medium
Agriculture/Aquaculture	Large	Extreme	High
Energy Production & Mining	Large	Moderate	Medium
Transportation & Service Corridors	Large	Moderate	Medium
Biological Resource Use	N/A	N/A	N/A
Human Intrusion/Disturbance	Small	Slight	Low
Natural System Modification	Large	Serious	High
Invasive & other Problematic Species	Pervasive	Serious	High
Pollution	N/A	N/A	N/A
Geological Events	N/A	N/A	N/A
Climate Change & Severe Weather	N/A	N/A	N/A
Overall Calculated Threat Impact: Very High			

- 1. Continue surveys to determine the extent and condition of this habitat type.
- 2. Educate landowners, adjacent residents, developers, and the general public about the crucial role of prescribed burning in the management of Longleaf Pine ecosystems.
- 3. Target this habitat for acquisition from willing sellers, protection (e.g., servitudes), and stewardship implementation. This includes pursuing tracts that are degraded but restorable with timber harvesting and prescribed fire, i.e. recoverable with management, and not requiring re-establishment of herbaceous ground cover plants "from scratch".
- 4. Continue to promote advantages of growing Longleaf Pine and associated herbaceous ground cover by working with the Longleaf Alliance and incorporate their strategies for Longleaf Pine management and restoration into restoration efforts.
- 5. Continue to work with USACE, other mitigation bank regulatory bodies, and mitigation bank sponsors to ensure correct identification and maximal ecological value of this habitat. This

includes discouraging establishment of inappropriate vegetation types on the flatwoods landscape such as Bottomland Hardwood Forest.

HABITAT CONSERVATION EA WAI —NOVEMBER 2017

f. Western Upland Longleaf Pine Woodland

Rarity Rank: S3/G2G3


Synonyms: Sandhill Pine Forest, Clayhill Pine Forest

Ecological Systems: CES203.293 West Gulf Coastal Plain Upland Longleaf Pine Forest

and Woodland

General Description:

This habitat occurs in the hilly uplands in western and central Louisiana. It occurs on acidic sandy loams to acidic clays associated with Pleistocene or Tertiary formations. Soil moisture regimes range from dry-mesic to xeric. The community is characteristically dissected by small to large creek bottoms. Longleaf Pine (*Pinus palustris*) is the dominant overstory species, and in locations where fire has frequently occurred, it is often the only canopy species. Where fire is less frequent or suppressed, a number of overstory associates may occur. The herbaceous flora may be exceedingly diverse if fire has frequently occurred. Grasses, composites, and legumes are predominant in the ground layer.



120

Dry-Mesic	•
•	
Big Bluestem	Andropogon gerardii
Split-beard Bluestem	Andropogon ternarius
Roundhead Lespedeza	Lespedeza capitata
Blazing Stars	Liatris spp.
Pitchfork Crown Grass	Paspalum bifidum
Grassleaf Golden Aster	Pityopsis graminifolia
Bracken Fern	Pteridium aquilinum
Little Bluestem	Schizachyrium scoparium
Slender Bluestem	Schizachyrium tenerum
Fragrant Goldenrod	Solidago odora
Pineywoods Dropseed	Sporobolus junceus
Goat's Rue	Tephrosia virginiana
Texas Ironweed	Vernonia texana
Xeric Sandy Soils	
Curly Threeawn	Aristida desmantha
Texas Bullnettle	Cnidoscolus texana
Scratch Daisy	Croptilon divaricatum
Bristly Flat Sedge	Cyperus hystricinus
Plukenet's Flat Sedge	Cyperus plukenetii
Illinois Flat Sedge	Cyperus grayoides
Plains Snakecotton	Froelichia floridana
Camphorweed	Heterotheca subaxillaris
Prickly Pear	Opuntia sp.
Bluejack Oak	Quercus incana
Downy Spiderwort	Tradescantia reverchonii

Western Upland Longleaf Pine Woodlands historically dominated large areas in the West Gulf Coastal Plain (WGCP). However, much of this area has been converted to other forest types or developed. The estimated pre-settlement acreage of this habitat is 2,000,000 to 4,000,000 acres with an estimated 10-25% remaining (Smith 1993). Currently, the largest tracts of this community are found on KNF and Fort Polk Military Reservation and WMA.



Western Upland Longleaf Pine Wo	oodland SGCN (77)
Crustaceans (1)	
Pine Hills Digger	Fallicambarus dissitus
Non-crustacean Arthropods (17)	
Texas Brown Tarantula	Aphonopelma hentzi
American Bumble Bee	Bombus pensylvanicus
Little Metalmark	Calephelis virginiensis
Monarch	Danaus plexippus
Texas Emerald	Somatochlora margarita
Comanche Harvester Ant	Pogonomyrmex comanche
Frosted Elfin	Callophrys irus
Little Metalmark	Calephelis virginiensis
Georgia Satyr	Neonympha areolatus
Mottled Duskywing	Erynnis martialis
Wild Indigo Duskywing	Erynnis baptisiae
Dusky Roadside-Skipper	Amblyscirtes alternata
Dusted Skipper	Atrytonopsis hianna
Meske's Skipper	Hesperia meskei
Yucca Giant-Skipper	Megathymus yuccae
Strecker's Giant-Skipper	Megathymus streckeri
Falcate Orangetip	Anthocharis midea
Amphibians (5)	
Eastern Tiger Salamander	Ambystoma tigrinum tigrinum
Southern Crawfish Frog	Lithobates areolatus areolatus
Southern Red-backed Salamander	Plethodon serratus
Hurter's Spadefoot	Scaphiopus hurterii
Gray Treefrog	Hyla versicolor

Reptiles (10)			
Western Slender Glass Lizard	Ophisaurus attenuatus attenuatus		
Eastern Hog-nosed Snake	Heterodon platirhinos		
Coal Skink	Plestiodon anthracinus		
Louisiana Pinesnake	Pituophis ruthveni		
Timber Rattlesnake	Crotalus horridus		
Pygmy Rattlesnake	Sistrurus miliarius		
Six-lined Racerunner	Aspidoscelis sexlineata		
Eastern Coachwhip	Coluber flagellum		
Scarletsnake	Cemophora coccinea		
Flat-headed Snake	Tantilla gracilis		
Birds (17)	_		
Northern Bobwhite	Colinus virginianus		
American Woodcock	Scolopax minor		
Common Ground-Dove	Columbina passerina		
Greater Roadrunner	Geococcyx californianus		
Red-headed Woodpecker	Melanerpes erythrocephalus		
Red-cockaded Woodpecker	Picoides borealis		
White-breasted Nuthatch	Sitta carolinensis		
Brown-headed Nuthatch	Sitta pusilla		
Sedge Wren	Cistothorus platensis		
Loggerhead Shrike	Lanius ludovicianus		
Prairie Warbler	Setophaga discolor		
Bachman's Sparrow	Peucaea aestivalis		
Field Sparrow	Spizella pusilla		
Grasshopper Sparrow	Ammodramus savannarum		
Henslow's Sparrow	Ammodramus henslowii		
Le Conte's Sparrow	Ammodramus leconteii		
Eastern Meadowlark	Sturnella magna		
Mammals (8)			
Northern Long-eared Bat	Myotis septentrionalis		
Big Brown Bat	Eptesicus fuscus		
Eastern Pipistrelle	Perimyotis subflavus		
Baird's Pocket Gopher	Geomys breviceps sagittatus		
Hispid Pocket Mouse	Chaetodipus hispidus		
Golden Mouse	Ochrotomys nuttalli		
Ringtail	Bassariscus astutus		
Long-tailed Weasel	Mustela frenata		
Plants (19)			

American Chaffseed	Schwalbea americana
American Jointweed	Polygonella americana
Culver's-root	Veronicastrum virginicum
Dwarf Gray Willow	Salix humilis var. tristis
Illinois Flat Sedge	Cyperus grayoides
Louisiana Squarehead	Tetragonotheca ludoviciana
Many-flowered Wild-buckwheat	Eriogonum multiflorum
October-flower	Polygonella polygama
Oklahoma Grass-pink	Calopogon oklahomensis
One-flowered Broomrape	Orobanche uniflora
Pale False Foxglove	Agalinis skinneriana
Rosinweed Sunflower	Helianthus silphioides
Sand Spikemoss	Selaginella arenicola ssp. riddellii
Silver Croton	Croton argyranthemus
Slender Gayfeather	Liatris tenuis
Smooth Twistflower	Streptanthus hyacinthoides
Soxman's Milkvetch	Astragalus soxmaniorum
Thymeleaf Pinweed	Lechea minor
Wild Coco Orchid	Pteroglossaspis ecristata

Threats Affecting Habitat:

Most of the historical acreage of this habitat now supports anthropogenic forests. Due to rarity and limited opportunity, habitat conversion is expected to be infrequent but to have severe consequences where it does occur. This habitat is mainly threatened by inadequate fire. Several sources of human disturbance also degrade this habitat.

Western Upland Longleaf Pine Woodland Threats Assessment:				
1st Level Threat	Scope	Severity	Impact	
Residential/Commercial Development	Restricted	Moderate	Low	
Agriculture/Aquaculture	Restricted	Extreme	Medium	
Energy Production & Mining	Restricted	Moderate	Low	
Transportation & Service Corridors	Restricted	Moderate	Low	
Biological Resource Use	N/A	N/A	N/A	
Human Intrusion/Disturbance	Small	Slight	Low	
Natural System Modification	Large	Serious	High	
Invasive & other Problematic Species	Pervasive	Slight	Low	
Pollution	N/A	N/A	N/A	
Geological Events	N/A	N/A	N/A	
Climate Change & Severe Weather	N/A	N/A	N/A	
Overall Calculated Threat Impact: Medium				

HABITAT CONSERVATION LA WAP—NOVEMBER 2019

- 1. Continue surveys to determine the extent and condition of this habitat.
- 2. Educate landowners, adjacent residents, developers, and the general public about the crucial role of prescribed burning in the management of Longleaf Pine.
- 3. Continue to promote advantages of growing Longleaf Pine and associated herbaceous ground cover in cooperation with the Longleaf Alliance and incorporate their strategies for restoration into new and ongoing restoration efforts.
- 4. Promote value-added products produced from Longleaf Pine to encourage landowners to replant Longleaf Pine instead of off-site pine species.
- 5. Support and provide cost-share opportunities to offset costs to landowners for management activities such as prescribed burning, brush control, and invasive species control in this habitat.
- 6. Target this habitat for acquisition, protection (e.g., conservation servitudes), and stewardship implementation. This includes pursuing tracts that are degraded but restorable with timber harvesting and prescribed fire, i.e., recoverable with management, and not requiring reestablishment of herbaceous ground cover plants "from scratch".

g. Xeric Sandhill Woodland

Rarity Rank: S1/G2G3

Synonyms: Oak-Farkleberry Sandy Lands

Ecological Systems: CES203.056 West Gulf Coastal Plain Sandhill Oak and Shortleaf

Pine Forest and Woodland

General Description:

Xeric Sandhill Woodlands develop on deep sandy soils on Tertiary uplands and Pleistocene stream terraces. Most occurrences are in the latter setting. Soils are nutrient-poor, excessively well-drained loamy fine sands. Fire may be an important process maintaining some examples of this community. However, some Xeric Sandhill Woodlands may be isolated by landscape features such as stream bottoms which naturally protect them from fire, or may have sparse fine fuels which will not carry fire well. Drought-related tree and shrub mortality may play a role in creating canopy gaps that allow light-loving herbaceous plants to persist. The vegetation composition of Xeric Sandhill Woodlands overlaps considerably with that of Upland Longleaf Pine Woodlands that occur on deep xeric sandy soils. However, vegetation structure often differs between these two habitats, with Xeric Sandhill Woodlands appearing more "scrub-like". Xeric Sandhill Woodlands tend to be small-scale, inclusional habitats, while the xeric phase of Upland Longleaf Pine Woodlands is typically more expansive.



Xeric Sandhill Woodland: Characteristic Plants

Curly Threeawn Aristida desmantha

Texas Bullnettle	Cnidoscolus texana
Bristly Flat Sedge	Cyperus hystricinus
Plukenet's Flat Sedge	Cyperus plukenetii
Slender Crabgrass	Digitaria filiformis
Plains Snakecotton	Froelichia floridana
Shortleaf Pine (UWGCP)	Pinus echinata
Prickly Pear	Opuntia sp.
Bluejack Oak	Quercus incana
Sand Post Oak	Quercus margaretta
Gray's Beak Sedge	Rhynchospora grayi
Louisiana Squarehead	Tetragonotheca ludoviciana
Downy Spiderwort	Tradescantia reverchonii

Xeric Sandhill Woodlands are more frequent west of the Mississippi River. A few examples of this habitat are known from stream terraces (e.g., along Pushepatappa Creek). Pre-settlement extent of Xeric Sandhill Woodland habitat west of the Mississippi River is estimated to have been 50,000 to 100,000 acres, with 10-25% remaining today (Smith 1993). Most remaining Xeric Sandhill Woodlands in the WGCP are highly degraded (MacRoberts and MacRoberts 1995). East of the Mississippi River, Xeric Sandhill Woodland is thought to have occupied 2,000 to 10,000 acres, with 5-10 % remaining. A handful of protected occurrences are captured by Ft. Polk, KNF, and TNC's Caddo Black Bayou Preserve, all located in western Louisiana.



Xeric Sandhill Woodland SGCN (85)	
Crustaceans (1)	
Pine Hills Digger	Fallicambarus dissitus
Non-crustacean Arthropods (6)	
Florida Harvester Ant	Pogonomyrmex badius
Comanche Harvester Ant	Pogonomyrmex comanche
American Bumble Bee	Bombus pensylvanicus
Cobweb Skipper	Hesperia metea

HABITAT CONSERVATION

Monarch	Danaus plexippus
Texas Brown Tarantula	Aphonopelma hentzi
	· ·
Amphibians (3)	
Strecker's Chorus Frog	Pseudacris streckeri
Hurter's Spadefoot	Scaphiopus hurterii
Southern Toad	Anaxyrus terrestris
	•
Reptiles (12)	
Western Slender Glass Lizard	Ophisaurus attenuatus attenuatus
Southern Prairie Skink	Plestiodon septentrionalis obtusirostris
Coal Skink	Plestiodon anthracinus
Texas Horned Lizard	Phrynosoma cornutum
Eastern Hog-nosed Snake	Heterodon platirhinos
Louisiana Pinesnake	Pituophis ruthveni
Timber Rattlesnake	Crotalus horridus
Pygmy Rattlesnake	Sistrurus miliarius
Six-lined Racerunner	Aspidoscelis sexlineata
Eastern Coachwhip	Coluber flagellm
Scarletsnake	Cemophora coccinea
Flat-headed Snake	Tantilla gracilis
Birds (12)	*
Northern Bobwhite	Colinus virginianus
Common Ground-Dove	Columbina passerina
Greater Roadrunner	Geococcyx californianus
Chuck-will's-widow	Antrostomus carolinensis
Chimney Swift	Chaetura pelagica
Loggerhead Shrike	Lanius ludovicianus
Bell's Vireo	Vireo bellii
Prairie Warbler	Setophaga discolor
Field Sparrow	Spizella pusilla
Grasshopper Sparrow	Ammodramus savannarum
Painted Bunting	Passerina ciris
Eastern Meadowlark	Sturnella magna
Mammals (7)	
Big Brown Bat	Eptesicus fuscus
Eastern Pipistrelle	Perimyotis subflavus
Baird's Pocket Gopher	Geomys breviceps sagittatus
Hispid Pocket Mouse	Chaetodipus hispidus
Golden Mouse	Ochrotomys nuttalli

Ringtail	Bassariscus astutus
Long-tailed Weasel	Mustela frenata
C	· · · · · · · · · · · · · · · · · · ·
Plants (44)	
American Jointweed	Polygonella americana
Arkansas Oak	Quercus arkansana
Awl-shaped Scurfpea	Pediomelum hypogaeum var. subulatum
Cottony Goldenaster	Chrysopsis gossypina ssp. hyssopifolia
Culver's-root	Veronicastrum virginicum
Cupleaf Beardtongue	Penstemon murrayanus
Drummond's Nailwort	Paronychia drummondii
Earleaf Greenbrier	Smilax auriculata
Early Goldenrod	Solidago juncea
East Texas Greenthread	Thelesperma flavodiscum
Golden-wave Tickseed	Coreopsis intermedia
Gopher-apple	Licania michauxii
Heartleaf Skullcap	Scutellaria cardiophylla
Illinois Flat Sedge	Cyperus grayoides
Large Clammyweed	Polanisia erosa
Longleaved Wild-buckwheat	Eriogonum longifolium
Louisiana Squarehead	Tetragonotheca ludoviciana
Many-flowered Wild-buckwheat	Eriogonum multiflorum
October-flower	Polygonella polygama
Oklahoma Plum	Prunus gracilis
Pale Umbrella-wort	Mirabilis albida
Palm-leaf Scurfpea	Pediomelum digitatum
Perennial Sand Grass	Triplasis americana
Pineland Scaly-pink	Stipulicida setacea
Pinewoods Milkweed	Asclepias humistrata
Prairie Fameflower	Phemeranthus rugospermus
Prairie Milkvine	Matelea cynanchoides
Purple Poppy-mallow	Callirhoe involucrata
Sand Spikemoss	Selaginella arenicola ssp. riddellii
Sandhills Scorpionweed	Phacelia strictiflora
Scarlet Catchfly	Silene subciliata
Silky Prairie-clover	Dalea villosa var. grisea
Silver Croton	Croton argyranthemus
Slimspike Prairie-clover	Dalea phleoides
Smooth Twistflower	Streptanthus hyacinthoides
Soxman's Milkvetch	Astragalus soxmaniorum
Spreading Pygmyleaf	Loeflingia squarrosa
Summer Farewell	Dalea pinnata

Texas Palafoxia	Palafoxia texana var. ambigua
Texas Ragwort	Senecio ampullaceus
Turkey Oak	Quercus laevis
Viperina	Zornia bracteata
Wedgeleaf Whitlow-grass	Draba cuneifolia
Woolly Plantain	Plantago patagonica

Threats Affecting Habitat:

The main threats to this habitat are destruction by residential and commercial development and conversion to anthropogenic forests, as well as disturbance from several sources including mineral extraction and other human activities. Inadequate fire is also a threat to occurrences which are situated in a position on the landscape where fire was historically important in shaping the habitat.

Xeric Sandhill Woodland Threats Assessment:			
1st Level Threat	Scope	Severity	Impact
Residential/Commercial Development	Pervasive	Serious	High
Agriculture/Aquaculture	Large	Extreme	High
Energy Production & Mining	Pervasive	Serious	High
Transportation & Service Corridors	Large	Moderate	Medium
Biological Resource Use	N/A	N/A	N/A
Human Intrusion/Disturbance	Pervasive	Slight	Low
Natural System Modification	Pervasive	Moderate	Medium
Invasive & other Problematic Species	Pervasive	Slight	Low
Pollution	Restricted	Serious	Medium
Geological Events	N/A	N/A	N/A
Climate Change & Severe Weather N/A N/A N/A		N/A	
Overall Calculated Threat Impact: Very High			

- 1. Continue surveys to determine the current extent and condition of this habitat type.
- 2. Identify opportunities for stewardship and protection of this habitat, including cooperative agreements with landowners and land acquisition.

HABITAT CONSERVATION LA WAP—NOVEMBER 2019

3.SHRUBLANDS

a. Canebrake

Rarity Rank: SX/G2?

Synonyms: Giant Cane Shrubland

Ecological Systems: CES202.705 South-Central Interior Large Floodplain

CES202.706 South-Central Interior Small Stream and Riparian

Forest

CES203.066 Southern Atlantic Coastal Plain Large River

Floodplain Forest

CES203.190 Mississippi River Floodplain Forest

CES203.196 Mississippi River High Floodplain (Bottomland)

Forest

CES203.304 Southern Atlantic Coastal Plain Non Riverine Swamp

and Wet Hardwood Forest

CES203.488 West Gulf Coastal Plain Large River Floodplain Forest CES203.489 East Gulf Coastal Plain Large River Floodplain Forest

General Description:

Canebrakes are dense monotypic thickets of Giant Cane (*Arundinaria gigantea*) that can reach heights of up to 40 feet. This habitat once extensively occurred fertile alluvial soils across much of the southeastern United States in coastal plain ecoregions and mountain (NatureServe 2015). Early settlers and explorers recorded seeing miles and miles of impenetrable cane thickets (Noss 2013, Brantley and Platt 2001). American Bison, Louisiana Black Bear,



Wild Turkey, White-tailed Deer, Cougar, and other wildlife used Canebrakes for shelter and/or food. Giant Cane was used extensively by Native Americans for building materials and as a food source. Native Americans also managed Canebrakes with fire and increased cane extent when their abandoned agricultural fields reverted to cane. This anthropogenic influence is believed to have accounted for the largest and most extensive Canebrakes (Noss 2013, Brantley and Platt 2001). It is hypothesized that the Passenger Pigeon (now extinct) also contributed to the establishment and expansion of Canebrakes. Huge flocks of Passenger Pigeons disturbed forests by breaking tree limbs and creating canopy openings. These sunny openings, plus large amounts of nutrient-rich

excrement expelled by the birds, created the fertile conditions suitable for Giant Cane (Noss 2013). Canebrakes began to decline rapidly after European settlement and by the early 1900s they had nearly disappeared throughout the southeastern U.S. The extinction of the Passenger Pigeon, excessive grazing, altered burning regimes, agricultural land clearing, and flood control projects all contributed to the disappearance of the Canebrake ecosystem (Brantley and Platt 2001).

Canebrake: Characteristic Plant Species	
Giant Cane	Arundinaria gigantea

Current Extent and Status:

Canebrakes likely occurred statewide on rich alluvial soil in large and small floodplains and were probably most extensive in the Mississippi and Red River valleys. This habitat is now extirpated in Louisiana.

Canebrake SGCN (12)	
Non-crustacean Arthropods (2)	
Creole Pearly-eye	Lethe creola
Lace-winged Roadside Skipper	Amblyscirtes aesculapius
Reptiles (1)	
Timber Rattlesnake	Crotalus horridus
Birds (5)	
Worm-eating Warbler	Helmitheros vermivorum
Louisiana Waterthrush	Parkesia motacilla
Swainson's Warbler	Limnothlypis swainsonii
Kentucky Warbler	Geothlypis formosa
Hooded Warbler	Setophaga citrina
Mammals (4)	
Louisiana Black Bear	Ursus americanus luteolus
Long-tailed Weasel	Mustela frenata
Eastern Spotted Skunk	Spilogale putorius
Golden Mouse	Ochrotomys nuttalli

- 1) Identify historical occurrences of Canebrakes using General Land Office land survey records and plat maps; concentrate search within the MRAP in areas that are currently captured by conservation lands.
- 2) Initiate an experimental habitat restoration project on at least one site on an existing conservation area known to have been a Canebrake based on historical evidence and where Giant Cane is still present.

3) Document response by Giant Cane and responses of wildlife species to overstory removal and prescribed fire.

b. Coastal Mangrove-Marsh Shrubland

Rarity Rank: S2/G2?

Synonyms: Intertidal Saltwater Swamp, Saltwater Swamp, Mangrove Swamp *Ecological Systems:* CES203.471 Mississippi Delta Salt and Brackish Tidal Marsh

General Description:

Coastal Mangrove-Marsh Shrublands are estuarine communities dominated bv Black Mangrove. Although sometimes termed a swamp, the physiognomy of the community in Louisiana more closely resembles a shrub thicket. The coastal region of Louisiana delimits the northern range of this community due to mangrove's inability to tolerate temperatures below freezing. The top-kill caused by winter freezes also limits mangroves to a shrublike form (10 feet or less in height). Mangrove habitats are an integral part of the Louisiana Barrier Island system. The mangrove shrubland has several important ecological functions: the extensive root systems stabilize the shoreline and reduce erosion; the cover and food they provide create an excellent nursery area for fish and shellfish; the community improves surrounding water quality by filtering nutrients and suspended sediments; and many colonial waterbirds use mangroves for nesting.



Coastal Mangrove-Marsh Shrubland: Characteristic Plant Species		
Black Mangrove Avicennia germinans		
Salt-Wort	Batis maritima	
Salt Grass	Distichlis spicata	
Glassworts	Salicornia spp.	
Smooth Cord Grass	Spartina alterniflora	

Coastal Mangrove-Marsh Shrublands in Louisiana are found along the fringes of the Deltaic Plain coastal marshes most commonly flanking large bays and on the leeward side of barrier islands. Estimations of areal coverage by this habitat have varied widely. The limitations of past and present aerial photography technology and difficulties associated with ground-truthing can make estimating acreage problematic. Giri et al. (2011) estimated that mangrove shrubland covered ~5,386 acres in 1983. After a severe winter freeze in 1983-1984, acreage was reduced to ~539 acres. Mild winters during the past decade have



allowed expansion of this natural community in southeastern Louisiana. In 2010 mangrove coverage was estimated to be ~1,072 acres (Giri et. al. 2011).

Besides freezing weather, other factors affecting mangrove extent are erosion and land subsidence. The mangrove's importance in erosion control was clearly documented by the extreme erosion of Queen Bess Island following the 1983-84 dieback, and today mangrove is often used for marsh stabilization in coastal restoration projects. Large expanses of mangrove can be viewed near the southern terminus of LA Hwy 1 on the eastside of Timbalier Bay near Port Fourchon, with patchy occurrences continuing along the highway to Grand Isle. This community can also be found on Isles Dernieres Barrier Islands Refuge and Breton NWR.

Coastal Mangrove-Marsh Shrubland SGCN (13)		
Non-crustacean Arthropods (2)		
Western Pygmy Blue	Brephidium exilis	
Louisiana Eyed Silkmoth	Automeris louisiana	
D (1) (2)		
Reptiles (2)	<u>.</u>	
Mississippi Diamond-backed Terrapin	Malaclemys terrapin pileata	
Gulf Saltmarsh Snake	Nerodia clarkii clarkii	
Birds (9)		
Brown Pelican	Pelecanus occidentalis	
Little Blue Heron	Egretta caerulea	
Reddish Egret	Egretta rufescens	
Glossy Ibis	Plegadis falcinellus	
Roseate Spoonbill	Platalea ajaja	
Clapper Rail	Rallus crepitans	
Marsh Wren	Cistothorus palustris	
Nelson's Sparrow	Ammodramus nelsoni	
Seaside Sparrow	Ammodramus maritimus	

HABITAT CONSERVATION LA WAP—NOVEMBER 2019

Threats Affecting Habitat:

This habitat is subjected to several sources of human disturbance, as well as subsidence and the effects of increased storm frequency and intensity potentially associated with climate change.

Coastal Mangrove-Marsh Shrubland Threats Assessment:			
1st Level Threat	Scope	Severity	Impact
Residential/Commercial Development	N/A	N/A	N/A
Agriculture/Aquaculture	N/A	N/A	N/A
		Slight	Low
Transportation & Service Corridors	Restricted	Slight	Low
Biological Resource Use	N/A	N/A	N/A
Human Intrusion/Disturbance	N/A	N/A	N/A
Natural System Modification	N/A	N/A	N/A
Invasive & other Problematic Species	N/A	N/A	N/A
Pollution	N/A	N/A	N/A
Geological Events	Pervasive	Slight	Low
Climate Change & Severe Weather	Large	Slight	Low
Overall Calculated Threat Impact: Low			

- 1. Promote the continued planting of mangrove as a soil stabilizer in habitat restoration projects.
- 2. Support CPRA, CWPPRA, LCA, LDNR, USACE, and other partner efforts for shoreline stabilization and habitat restoration.
- 3. Work with CPRA and LCA to support coastal restoration projects, specifically targeting important nesting habitat for SGCN.

4. **Grasslands**

a. Brackish Marsh

Rarity Rank: S3/G4?

Synonyms: Needle Rush Marsh, Edge-Zone Marsh, Middle Estuary

Ecological Systems: CES203.471 Mississippi Delta Salt and Brackish Tidal Marsh

CES203.468 Gulf Coast Chenier Plain Salt and Brackish Tidal Marsh

General Description:

Brackish Marsh is usually found between Salt Marsh and Intermediate Marsh, although it may occasionally lie adjacent to the Gulf of Mexico. This community is irregularly tidally flooded and is dominated by salt-tolerant graminoids. Small pools or ponds may be scattered throughout. Plant diversity and soil organic matter content are higher in Brackish Marsh than in Salt Marsh. Brackish Marsh is typically dominated by Marshhay Cord Grass. Two other major autotrophic groups in Brackish Marsh are epiphytic algae and benthic algae. Vertebrate species population levels are generally higher in Brackish Marsh compared to Salt Marsh. Brackish Marsh is of very high value to estuarine larval forms of marine organisms such as shrimp, crabs, Menhaden, etc. (See Salt Marsh for other functions). Brackish Marsh salinity averages about 8 ppt, however this community may transition to other marsh types by shifts in salinity. Intrusion of salt water from the Gulf of Mexico via numerous waterways exerts a major influence in the configuration of the various marsh types.



Brackish Marsh: Characteristic Plant Species		
Leafy Bulrush	Bolboschoenus robustus	
Salt Grass	Distichlis spicata	
Black Needle Rush	Juncus roemerianus	
Leafy Three Square	Schoenoplectus americanus	
Marshhay Cord Grass	Spartina patens	

Pre-settlement extent of Brackish Marsh was estimated to have been between 500,000 and 1,000,000 acres with 50-75% remaining today (Smith 1993). At present the total acreage of Brackish Marsh appears to be increasing due to shifts in marsh salinity levels (LNHP 2009). However, stable, viable examples of Brackish Marsh are rare in Louisiana.

Federal conservation areas that support Brackish Marsh include Bayou Sauvage, Delta, and Sabine NWRs. Marsh Island and State Wildlife Refuges, managed by LDWF, contain large areas of Brackish Marsh, as does Biloxi WMA. Other LDWF properties containing Brackish Marsh include Pointe-aux-Chenes WMA and



Rockefeller State Wildlife Refuge. Paul J. Rainey Sanctuary, owned by the National Audubon Society, consists largely of Brackish Marsh with a small area of Intermediate Marsh. The management of these sites is largely aimed at preserving and improving wintering waterfowl habitat. This involves the use of water control structures to regulate water levels and salinity input, water/sediment diversions to abate marsh deterioration, and prescribed burning to improve habitat and food quality for wildlife.

Brackish Marsh SGCN (53)	
Crustaceans (1)	
Estuarine Ghost Shrimp	Lepidophthalmus louisianensis
Non-crustacean Arthropods (5)	
Bay Skipper	Euphyes bayensis
Palatka Skipper	Euphyes pilatka
Western Pygmy Blue	Brephidium exilis
Eastern Pygmy Blue	Brephidium pseudofea
Louisiana Eyed Silkmoth	Automeris louisiana
Marine Fish (7)	
Diamond Killifish	Adinia xenica

Bayou Killifish	Fundulus pulvereus	
Opossum Pipefish	Microphis brachyurus	
Chain Pipefish	Syngnathus louisianae	
Texas Pipefish	Syngnathus texanus	
Emerald Sleeper	Erotelis smaragdus	
Violet Goby	Gobioides broussonnetii	
,		
Reptiles (2)		
Mississippi Diamond-backed Terrapin	Malaclemys terrapin pileata	
Gulf Saltmarsh Snake	Nerodia clarkii clarkii	
Birds (36)		
Mottled Duck	Anas fulvigula	
Northern Pintail	Anas acuta	
Canvasback	Aythya valisineria	
Redhead	Aythya americana	
Lesser Scaup	Aythya affinis	
Brown Pelican	Pelecanus occidentalis	
American Bittern	Botaurus lentiginosus	
Least Bittern	Ixobrychus exilis	
Little Blue Heron	Egretta caerulea	
Reddish Egret	Egretta rufescens	
Glossy Ibis	Plegadis falcinellus	
Roseate Spoonbill	Platalea ajaja	
Osprey	Pandion haliaetus	
White-tailed Kite	Elanus leucurus	
Bald Eagle	Haliaeetus leucocephalus	
Yellow Rail	Coturnicops noveboracensis	
Black Rail	Laterallus jamaicensis	
Clapper Rail	Rallus crepitans	
King Rail	Rallus elegans	
Whooping Crane	Grus americana	
Marbled Godwit	Limosa fedoa	
Dunlin	Calidris alpina	
Short-billed Dowitcher	Limnodromus griseus	
Coastal Least Tern	Sternula antillarum	
Gull-billed Tern	Gelochelidon nilotica	
Caspian Tern	Hydroprogne caspia	
Common Tern	Sterna hirundo	
Forster's Tern	Sterna forsteri	
Royal Tern	Thalasseus maximus	
Sandwich Tern	Thalasseus sandvicensis	

Black Skimmer	Rynchops niger	
Short-eared Owl	Asio flammeus	
Loggerhead Shrike	Lanius ludovicianus	
Le Conte's Sparrow	Ammodramus leconteii	
Nelson's Sparrow	Ammodramus nelsoni	
Seaside Sparrow	Ammodramus maritimus	
Mammals (1)	•	
West Indian Manatee	Trichechus manatus	
Plants (1)		
Arrow-grass	Triglochin striata	

Threats Affecting Habitat:

The main threats to this habitat include subsidence and effects of increased frequency and intensity of tropical storms which may potentially occur with anticipated climate change.

Brackish Marsh Threats Assessment:				
1st Level Threat	Scope	Severity	Impact	
Residential/Commercial Development	N/A	N/A	N/A	
Agriculture/Aquaculture	N/A	N/A	N/A	
Energy Production & Mining	Small	Medium	Low	
Transportation & Service Corridors	Restricted	Moderate	Low	
Biological Resource Use	N/A	N/A	N/A	
Human Intrusion/Disturbance	Restricted	Slight	Low	
Natural System Modification	N/A	N/A	N/A	
Invasive & other Problematic Species	Large	Serious	High	
Pollution	N/A	N/A	N/A	
Geological Events	Pervasive	Slight	Low	
Climate Change & Severe Weather	Restricted	Serious	Medium	
Overall Calculated Threat Impact: Low				

- 1. Develop methods to encourage landowners to utilize rotational grazing in Brackish Marshes and manage the land for wildlife conservation.
- 2. Work with CPRA, CWPPRA, USACE, LCA, and other organizations to support coastal restoration projects, specifically targeting important waterbird nesting areas and SGCN.
- 3. Work with USACE and state agencies to ensure water control structures and diversions provide the maximum benefit to Brackish Marsh.

4. Work with NRCS Plant Materials Center and BTNEP to develop viable cultivars for marsh restoration efforts.

HABITAT CONSERVATION LA WAI—NOVEMBER 2017

b. Calcareous Prairie

Rarity Rank: S1/G1

Synonyms: Barrens, Calcareous Barren, Calcareous Clay Prairie, Keiffer Prairie, Jackson

Prairie, Blackland Prairie, Calcareous Glade

Ecological Systems: CES203.379 West Gulf Coastal Plain Southern Calcareous Prairie

General Description:

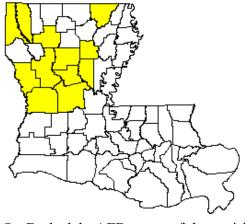
Calcareous Prairies are typically small, naturally treeless areas occurring on calcareous substrata in the uplands of central, western, and northwest Louisiana. They range in size from less than one acre to 80 or more acres and occur in a mosaic with Calcareous Forests. Calcareous Prairies have been identified in association with four geological formations: Intermediate Terraces (Pleistocene) associated with old Red River deposits in northwest Louisiana (Morse Clay Prairies), the Fleming Formation (Tertiary-Miocene) in central-western Louisiana, the Jackson Group (Tertiary-Eocene) in central Louisiana, and the Cook Mountain Formation (Tertiary-Eocene) in central and western Louisiana. Soils are stiff calcareous clays (surface pH ~ 7.5-8.0), with high shrink-swell characteristics and range in color from red to olive-tan to gray-black. Various soil inclusions occur (depending on geology) and may include calcareous concretions (limestone nodules), marine mollusk shells, shark teeth, and gypsum crystals. The herbaceous flora is very diverse and dominated by grasses, composites, and legumes. Regularly-occurring fire, alkaline soil, extreme physical soil properties, and drought stress to woody plants are postulated to have acted in concert to generate and perpetuate these upland clay prairies.



Calcareous Prairie: Characteristic Plants		
Big Bluestem	Andropogon gerardii	
Mead's Caric Sedge	Carex meadii	
Little Tooth Caric Sedge	Carex microdonta	
White Prairie Clover	Dalea candida	
Purple Prairie Clover	Dalea purpurea	
Rattlesnake Master	Eryngium yuccifolium	
Tall Blazing Star	Liatris aspera	
Scaly Blazing Star	Liatris squarrosa	
Little Bluestem	Schizachyrium scoparium	
Compass Plant	Silphium laciniatum	
Western Rough Goldenrod	Solidago radula	
Stiff Goldenrod	Solidago rigida	
Indian Grass	Sorghastrum nutans	

Historically, there was an estimated 2,000 to 10,000 acres of Calcareous Prairie statewide, but only 5 to 10% of the original extent is thought to remain today (Smith 1993). Currently, protected Calcareous Prairies occur on each formation.

There are 12 known Morse Clay Prairies in Bienville, Bossier, and Caddo Parishes. Two of these prairies are captured by Bodcau WMA (owned by USACE and leased by LDWF), and Barksdale AFB. Most of the prairie acreage on Bodcau WMA was at one time plowed and planted in food plots. Currently, management involves fire and brush control, and the



prairies are expected to improve in quality in the future. On Barksdale AFB, most of the prairies are of high quality (McInnis 1997). The Barksdale prairies are important intrinsically, but they also present a standard by which the quality of other prairies may be evaluated. The Morse Clay Prairie in Bienville Parish is on private land and is being improved through stewardship by the landowner. Fleming Calcareous Prairies are scattered in Vernon, Rapides, and Natchitoches Parishes. Several occurrences are on Ft. Polk and KNF. Calcareous Prairies found on the Jackson Formation are concentrated near Copenhagen in Caldwell Parish. Many of these are captured by TNC's Copenhagen Hills Preserve. There is a high concentration of Cook Mountain Calcareous Prairies on the Winn Ranger District of KNF (Keiffer Prairies). The USFS has been working to remove invading woody vegetation and expand these prairies to their former extent.

Most Calcareous Prairies are on private land and are likely degraded. Given the small scale, inclusional nature of this habitat, they are frequently site prepared and planted in Loblolly Pine

plantations despite their poor capacity to grow timber. Survey work is needed to determine the condition of Calcareous Prairies on private land. Several Calcareous Prairies on industrial forest land are being well-managed and are of high quality, and other opportunities to work with the forest industry to improve examples of this habitat are expected in the future.

Calcareous Prairie SGCN (57)		
Non-crustacean Arthropods (5)		
American Bumble Bee	Bombus pensylvanicus	
Frosted Elfin	Callophrys irus	
Wild Indigo Duskywing	Erynnis baptisiae	
Dusted Skipper	Atrytonopsis hianna	
Monarch	Danaus plexippus	
Amphibians (2)	- -	
	Pseudacris streckeri	
Strecker's Chorus Frog		
Southern Crawfish Frog	Lithobates areolatus areolatus	
Reptiles (4)		
Western Slender Glass Lizard	Ophisaurus attenuatus attenuatus	
Eastern Hog-nosed Snake	Heterodon platirhinos	
Six-lined Racerunner	Aspidoscelis sexlineata	
Eastern Coachwhip	Coluber flagellum	
Birds (12)	-	
Northern Bobwhite	Colinus virginianus	
American Woodcock	Scolopax minor	
Common Ground-Dove	Columbina passerina	
Greater Roadrunner	Geococcyx californianus	
Loggerhead Shrike	Lanius ludovicianus	
Smith's Longspur	Calcarius pictus	
Bachman's Sparrow	Peucaea aestivalis	
Field Sparrow	Spizella pusilla	
Grasshopper Sparrow	Ammodramus savannarum	
Henslow's Sparrow	Ammodramus henslowii	
Le Conte's Sparrow	Ammodramus leconteii	
Eastern Meadowlark	Sturnella magna	
Mammals (2)		
Eastern Harvest Mouse	Reithrodontomys humulis	
Long-tailed Weasel	Mustela frenata	

Plants (32) Atlantic Camas Camassia scilloides Barbara's Buttons Marshallia caespitosa var. signata Coast Indigo Indigofera miniata Compact Prairie-clover Dalea compacta var. pubescens **Evening Rainlily** Cooperia drummondii Fringed Poppy-mallow Callirhoe digitata Great Plains Ladies'-tresses Spiranthes magnicamporum Grooved Yellow Flax Linum sulcatum Ground-plum Astragalus crassicarpus var. trichocalyx June Grass Koeleria macrantha Meadowparsnip Thaspium chapmanii Mead's Sedge Carex meadii Missouri Coneflower Rudbeckia missouriensis Narrow-leaved Milkweed Asclepias stenophylla Narrowleaved Puccoon Lithospermum incisum Nuttall's Deathcamas Zigadenus nuttallii Pale Umbrella-wort Mirabilis albida Prairie Pleatleaf Nemastylis geminiflora Prairie Redroot Ceanothus herbaceus Purple Bluet Houstonia purpurea var. calycosa Purple Coneflower Echinacea purpurea Sideoats Grama Bouteloua curtipendula Slender Heliotrope Heliotropium tenellum Small-toothed Caric Sedge Carex microdonta Southern Thimbleweed Anemone berlandieri Spreading Bladderpod Lesquerella gracilis Stiff Tickseed Coreopsis palmata Texas Grama Bouteloua rigidiseta Texas Yellowstar Lindheimera texana Tumble Grass Schedonnardus paniculatus Wedgeleaf Whitlow-grass Draba cuneifolia Wiry Witch Grass Panicum flexile

Threats Affecting Habitat:

This naturally open habitat is threatened by mineral extraction and associated infrastructure. Afforestation attempts, disturbance by other human activities, inadequate fire, and invasive species all pose additional threats.

Calcareous Prairie Threats Assessment:			
1st Level Threat	Scope	Severity	Impact
Residential/Commercial Development	Small	Extreme	Low
Agriculture/Aquaculture	Restricted	Serious	Medium
Energy Production & Mining	Large	Extreme	High
Transportation & Service Corridors	Restricted	Moderate	Low
Biological Resource Use	N/A	N/A	N/A
Human Intrusion/Disturbance	Small	Moderate	Low
Natural System Modification	Restricted	Moderate	Low
Invasive & other Problematic Species	Pervasive	Moderate	Medium
Pollution	N/A	N/A	N/A
Geological Events	N/A	N/A	N/A
Climate Change & Severe Weather	N/A	N/A	N/A
Overall Calculated Threat Impact: Medium			

- 1. Continue status surveys to determine the extent and condition of this habitat type.
- 2. Work with land managers/hunting clubs/extension agents, etc. to discourage the placement of food plots within this habitat type.
- 3. Promote and fund stewardship of this habitat on forest industry lands and on nonindustrial private lands, to include mechanical and chemical brush control and prescribed fire.
- 4. Work closely with KNF on stewardship (including supplemental prescribed burning) of the Keiffer Prairie Complex, which is enrolled in LDWF's Natural Areas Registry.

c. Coastal Dune Grassland / Coastal Dune Shrub Thicket

Rarity Rank: S1/G2G3

Synonyms: Maritime Grassland, Dune Meadow, Dune Grass

Ecological Systems: CES203.469 Louisiana Beach

CES203.471 Southeastern Coastal Plain Interdunal Wetland

CES203.544 Upper Texas Coast Beach

General Description:

This habitat encompasses Coastal Dune Grasslands and Coastal Dune Shrub Thickets, which are described as distinct communities in Natural Communities of Louisiana (LNHP 2009). They are combined here due to close spatial proximity and successional relationship. Coastal Dune Grassland occurs on beach dunes and relatively elevated backshore areas (ridges) above intertidal beaches. The dunes of Louisiana's Barrier Islands and mainland beaches are poorly developed because of the high frequency of overwash associated with hurricanes and storms and because of a limited amount of eolian sand. The sites are normally xeric, since they are elevated above the highest flood mark (except during hurricanes) and substrates are sandy and excessively well-drained. These sites are exposed to moderate to high amounts of salt spray. In addition, limited nutrient availability and substrate instability also affect coastal dune vegetation. The vegetative cover ranges from sparse to fairly dense and is dominated by salt spray tolerant plants. Dune swales may be extensive and are considered as inclusions in this natural community. Dunes and ridges may be shifted or eroded by storm floods, destroying vegetation. Hypothetically, if dunes remain stable, allowing natural succession to progress, then Coastal Dune Shrub Thickets are formed. These occur on established sand dunes and beach ridges on Barrier Islands and the mainland coast. Coastal Dune Shrub Thickets are of very limited extent in Louisiana due to relatively poor development of coastal dunes. The sites are typically xeric and moderately exposed to salt spray. This community normally appears as a relatively dense stand of shrubs, often covered with a dense growth of lichens and various vine species. This community may be destroyed by sand dune migration or erosion and may be replaced by Coastal Dune Grassland.





Coastal Dune Grassland: Characteristic Plant Species	
Gulf Croton	Croton punctatus
Beach Primrose	Oenothera drummondii
Bitter Panicum	Panicum amarum
Gulf Dune Paspalum	Paspalum monostachyum
Marshhay Cord Grass	Spartina patens
Virginia Dropseed	Sporobolus virginicus
Amberique Bean	Strophostyles helvula

Coastal Dune Shrub Thicket: Characteristic Plant Species	
Coastal Scrub Wattle	Acacia farnesiana
Marine Vine	Cissus incisa
Spotted Bee Balm	Monarda punctata
Waxmyrtle	Myrica cerifera
Rattlebox	Sesbania drummondii
Toothache Tree	Zanthoxylum clava-herculis

Current Extent and Status:

Coastal Dune Grasslands and Coastal Dune Shrub Thickets are each estimated to have occupied less than 2,000 acres in pre-settlement times, with 50-75% thought to remain today (Smith 1993). The only example of well-developed Coastal Dune Grassland in Louisiana occurs in Cameron Parish on the Chenier Plain from Johnson Bayou westward nearly to Sabine Pass. The entire extent of this habitat occurs on private property.

Grand Isle supports extensive Coastal Dune Shrub Thickets, specifically on the east and west ends of the island. A considerable portion of this habitat is captured by Grand Isle State Park.



Coastal Dune Grassland/Coastal Dune Shrub Thicket SGCN (24)		
Non-crustacean Arthropods (2)		
Monarch	Danaus plexippus	
Louisiana Eyed Silkmoth	Automeris louisiana	
Reptiles (3)		
Western Slender Glass Lizard	Ophisaurus attenuatus attenuatus	

Eastern Glass Lizard	Ophisaurus ventralis
Mississippi Diamond-backed Terrapin	Malaclemys terrapin pileata
	•
Birds (13)	
Brown Pelican	Pelecanus occidentalis
White-tailed Kite	Elanus leucurus
Wilson's Plover	Charadrius wilsonia
Long-billed Curlew	Numenius americanus
Common Ground-Dove	Columbina passerina
Short-eared Owl	Asio flammeus
Crested Caracara	Caracara cheriway
Peregrine Falcon	Falco peregrinus
Loggerhead Shrike	Lanius ludovicianus
Sedge Wren	Cistothorus platensis
Marsh Wren	Cistothorus palustris
Grasshopper Sparrow	Ammodramus savannarum
Nelson's Sparrow	Ammodramus nelsoni
Plants (6)	
Gulf Bluestem	Schizachyrium maritimum
Mexican Hat	Ratibida peduncularis
Nuttall's Milkvetch	Astragalus nuttallianus
Roundleaf Scurfpea	Pediomelum rhombifolium
Sea Oats	Uniola paniculata
Wedgeleaf Prairie-clover	Dalea emarginata

Threats Affecting Habitat:

Both Coastal Dune Grasslands and Shrub Thickets are threatened by several sources of habitat disturbance, and may face increased tropical storm frequency and intensity potentially associated with climate change. Inadequate sand supply is a possible long term problem, especially for Coastal Dune Grassland. Sand supply is limited by the relatively sedimentimpoverished Mississippi River and impediments to longshore deposition of sediments.

Coastal Dune Grassland Threats Assessment:			
1st Level Threat	Scope	Severity	Impact
Residential/Commercial Development	N/A	N/A	N/A
Agriculture/Aquaculture	Restricted	Serious	Medium
Energy Production & Mining	Restricted	Slight	Low
Transportation & Service Corridors	Restricted	Slight	Low
Biological Resource Use	N/A	N/A	N/A
Human Intrusion/Disturbance	Large	Moderate	Medium
Natural System Modification	Pervasive	Moderate	Medium
Invasive & other Problematic Species	Pervasive	Slight	Low
Pollution	N/A	N/A	N/A
Geological Events	N/A	N/A	N/A
Climate Change & Severe Weather	Restricted	Moderate	Low
Overall Calculated Threat Impact: Medium			

Coastal Dune Shrub Thicket Threats Assessment:			
1st Level Threat	Scope	Severity	Impact
Residential/Commercial Development	N/A	N/A	N/A
Agriculture/Aquaculture	N/A	N/A	N/A
Energy Production & Mining	Restricted	Slight	Low
Transportation & Service Corridors	Restricted	Slight	Low
Biological Resource Use	N/A	N/A	N/A
Human Intrusion/Disturbance	Large	Slight	Low
Natural System Modification	Pervasive	Slight	Low
Invasive & other Problematic Species	Pervasive	Slight	Low
Pollution	N/A	N/A	N/A
Geological Events	N/A	N/A	N/A
Climate Change & Severe Weather	Restricted	Slight	Low
Overall Calculated Threat Impact: Low			

- 1. Support CPRA, CWPPRA, LCA, LDNR, USACE, and other partner efforts for shoreline stabilization and habitat restoration. Work with local governments to recommend limits on off-road vehicle (ORV) use in this habitat.
- 2. Work with NRCS Plant Materials Center and BTNEP to develop viable cultivars for coastal dune restoration efforts.

3. Review and research the effects of cattle grazing on sand dunes and encourage grazing practices that preserve the integrity of these habitats.

- 4. Work with partners to acquire and restore existing and historical occurrences of this community, as well as identify and acquire areas where such habitats could be created as SLR impacts existing areas.
- 5. Control the invasive exotic Salt Cedars (*Tamarix* spp.), which pose a serious threat to this habitat.

d. Coastal Prairie

Rarity Rank: S1/G2Q

Synonyms: Great Southwest Prairie, Eastern Coastal Prairie, Gulf Cordgrass Prairie,

Cajun Prairie

Ecological Systems: CES203.550 Texas-Louisiana Coastal Prairie

CES203.541 Texas-Louisiana Coastal Prairie Pondshore CES203.543 Texas-Louisiana Saline Coastal Prairie

CES203.542 West Gulf Coastal Plain Texas-Louisiana Coastal Prairie

Slough

General Description:

Coastal Prairie is an extension of the tall-grass prairie of the eastern Great Plains, and is characterized by a diverse flora consisting of tall grasses and forbs. A combination of historical dry climate intervals, clay-pan soils (which accentuate the effects of drought), and frequent fire are thought to account for the presence of tall-grass prairie in humid Louisiana. Studies of remnant prairies suggest there are three prairie types, based on moisture: wet (marsh-fringing) prairie, wetmesic prairie, and dry-mesic prairie. Small circular soil mounds known as pimple mounds (possibly formed by deposition of wind-blown soil during historical harsh droughts; Siefert et al. 2009) and embedded marshes and ponds (potholes), add to the habitat diversity of the Coastal Prairie landscape.



Coastal Prairie: Characteristic Plants Indian-plantain Arnoglossum ovatum False Indigos Baptisia alba, B. bracteata, B. sphaerocarpa Little Tooth Caric Sedge Carex microdonta Rattlesnake Master Eryngium yuccifolium Ashy Sunflower Helianthus mollis Kansas Gayfeather Liatris pycnostachya Gulf Coast Muhly Muhlenbergia capillaris Switch Grass Panicum virgatum Brownseed Paspalum Paspalum plicatulum Pycnanthemum tenuifolium Narrowleaf Mountain Mint Texas Coneflower Rudbeckia texana Little Bluestem Schizachyrium scoparium Slender Bluestem Schizachyrium tenerum Compass Plant Silphium laciniatum Fragrant Goldenrod Solidago odora **Indian Grass** Sorghastrum nutans Marshhay Cord Grass Spartina patens (wet prairie) Tripsacum dactyloides (wet prairie) Eastern Gamma Grass

Current Extent and Status:

Coastal Prairie historically occupied about 2.5 million acres in southwest Louisiana. Far less than 1% of the original Coastal Prairie remains today (Smith 1993). The marsh fringing prairie type is represented by several remnants and totals about 500 acres. Sabine NWR and White Lake Wetlands Conservation Area support this wet prairie type. Six confirmed remnants totaling about 2,500 acres represent the wet-mesic prairie type. All of these remnants are on private lands in Calcasieu and Cameron Parishes. LDWF is currently working with owners of most of these sites to implement stewardship. The dry-mesic prairie type, which historically accounted for most of the prairie



acreage, is now known only along railroads. All the railroad remnants are in various states of degradation due to woody encroachment and soil disturbance. Combining all types, Louisiana has approximately 3,500 acres of remnant Coastal Prairie, not including possible prairies in the Lake Charles area that have not yet been explored.

Coastal Prairie SGCN (61)	
Crustaceans (1)	
Old Prairie Digger	Fallicambarus macneesei
	•
Non-crustacean Arthropods (3)	
American Bumble Bee	Bombus pensylvanicus
Celia's Roadside-Skipper	Amblyscirtes celia
Monarch	Danaus plexippus
	•
Amphibians (1)	
Southern Crawfish Frog	Lithobates areolatus areolatus
Reptiles (5)	
Western Chicken Turtle	Deirochelys reticularia miaria
Ornate Box Turtle	Terrapene ornata
Western Slender Glass Lizard	Ophisaurus attenuatus attenuatus
Eastern Hog-nosed Snake	Heterodon platirhinos
Six-lined Racerunner	Aspidoscelis sexlineata
Birds (27)	
Mottled Duck	Anas fulvigula
Northern Pintail	Anas acuta
Northern Bobwhite	Colinus virginianus
American Bittern	Botaurus lentiginosus
Little Blue Heron	Egretta caerulea
White-tailed Kite	Elanus leucurus
Yellow Rail	Coturnicops noveboracensis
Black Rail	Laterallus jamaicensis
Sandhill Crane	Antigone canadensis
Whooping Crane	Grus americana
Upland Sandpiper	Bartramia longicauda
Long-billed Curlew	Numenius americanus
Buff-breasted Sandpiper	Calidris subruficollis
American Woodcock	Scolopax minor
Common Ground-Dove	Columbina passerina
Short-eared Owl	Asio flammeus
Crested Caracara	Caracara cheriway
Loggerhead Shrike	Lanius ludovicianus
Sedge Wren	Cistothorus platensis
Marsh Wren	Cistothorus palustris
Sprague's Pipit	Anthus spragueii
Field Sparrow	Spizella pusilla

Grasshopper Sparrow	Ammodramus savannarum
Le Conte's Sparrow	Ammodramus leconteii
Nelson's Sparrow	Ammodramus nelsoni
Dickeissel	Spiza americana
Eastern Meadowlark	Sturnella magna
Mammals (4)	
Baird's Pocket Gopher	Geomys breviceps sagittatus
Eastern Harvest Mouse	Reithrodontomys humulis
Prairie Vole	Microtus ochrogaster ludovicianus
Eastern Spotted Skunk	Spilogale putorius
Plants (20)	2
Berg's Panic Grass	Panicum bergii
Coastal Plain Lobelia	Lobelia flaccidifolia
Cryptic Flat Sedge	Cyperus cephalanthus
Evening Rainlily	Cooperia drummondii
Limewater Brookweed	Samolus ebracteatus
Lindheimer's Beebalm	Monarda lindheimeri
Low Nut Sedge	Scleria verticillata
Mead's Sedge	Carex meadii
Oklahoma Grass-pink	Calopogon oklahomensis
Prairie Evening Primrose	Oenothera pilosella ssp. sessilis
Scarlet Indian-paintbrush	Castilleja coccinea
Small-fruit Seedbox	Ludwigia microcarpa
Small Palafoxia	Palafoxia callosa
Small's Beak Sedge	Rhynchospora globularis var. pinetorum
Small-toothed Caric Sedge	Carex microdonta
Texas Grama	Bouteloua rigidiseta
Tracy's Beak Sedge	Rhynchospora tracyi
Wand Blackroot	Pterocaulon virgatum
Western Horse-nettle	Solanum dimidiatum
Wild Coco Orchid	Pteroglossaspis ecristata

Threats Affecting Habitat:

Remaining occurrences of this very rare habitat are threatened by inadequate fire, incompatible grazing management, and disturbance from human activities. Lack of fire is particularly acute in railroad prairie remnants, which are being severely encroached upon by brush. Invasive species such as Chinese Tallow Tree and Feral Hogs threaten prairie remnants. Feral Hogs are particularly destructive in wetter prairies.

Coastal Prairie Threats Assessment: 1st Level Threat Scope Severity **Impact** Residential/Commercial Development Small Extreme Low Agriculture/Aquaculture Pervasive Serious High Energy Production & Mining Restricted Moderate Low Transportation & Service Corridors Small Moderate Low Biological Resource Use N/A N/A N/A Human Intrusion/Disturbance Moderate Medium Large Natural System Modification Pervasive Moderate | Medium Invasive & other Problematic Species Pervasive Moderate Medium Pollution Small Serious Low Geological Events N/A N/A N/A Climate Change & Severe Weather Small Extreme Low **Overall Calculated Threat Impact:** Medium

- 1. Partner with NGOs, state and federal agencies, private landowners, etc. to promote protection, restoration, and expansion of Coastal Prairie habitat.
- 2. Partner with the Gulf Coast Prairie Landscape Conservation Cooperative (GCPLCC) and other stakeholders to develop a conservation strategy map to facilitate functional Coastal Prairie restoration and conservation.
- 3. Promote fire as an essential management tool by providing funding for prescribed burning on prairie remnants and prairie-like grasslands within the historical range of Coastal Prairie.
- 4. Support initiatives to develop plant materials to facilitate re-establishment of Coastal Prairies, and help develop partnerships to secure long-term funding for plant materials centers.
- 5. Support research to determine prairie-compatible grazing schemes on Coastal Prairie rangeland and incorporate the outcomes of that research into BMPs.
- 6. Continue stewardship actions on Coastal Prairie on White Lake Wetlands Conservation Area.
- 7. Continue to fund and carry out stewardship actions such as brush control and prescribed fire on private rangelands located within the historical Coastal Prairie region.
- 8. Support and encourage aggressive Feral Hog control measures on Sabine NWR, which supports marsh-fringing Coastal Prairie.
- 9. Work with USFWS at Cameron Prairie NWR to move forward with re-establishment of Coastal Prairie and to initiate an aggressive prescribed burning program.
- 10. Partner with railroad companies to protect and properly manage railroad prairie remnants.
- 11. Locate opportunities to purchase agricultural lands on the historical prairie landscape from willing sellers for grassland conservation.
- 12. Work with NRCS to accomplish stewardship actions such as brush control and prescribed fire on sites enrolled in grassland CRP within the historical Coastal Prairie range.
- 13. Pursue long-term protection of Coastal Prairie remnants through cooperative agreements with landowners (e.g., leases, servitudes) or through land acquisition.

14. Identify minimum patch size and connectivity needed to achieve a fully functional Coastal Prairie landscape.

15. Use LiDAR or other high quality, high precision elevation data to evaluate habitat suitability for SGCN that are sensitive to vertical stratification, and use this information to inform conservation and restoration activities.

e. Eastern Hillside Seepage Bog

Rarity Rank: S1/G2

Synonyms: Pitcher Plant Bog, Herbaceous Bog, Bog, Hillside Seep, Hillside Bog *Ecological Systems:* CES203.078 Southern Coastal Plain Herbaceous Seepage Bog

General Description:

Hillside Seepage Bogs are open, mostly treeless, herb-dominated natural wetlands of hilly uplands historically dominated by Longleaf Pine in the EGCP and WGCP of Louisiana. In the EGCP, these bogs occur on the Pleistocene high terraces in Washington and St. Tammany Parishes, arising commonly on mid- to low slopes on saturated, strongly acidic (pH ca. 4.5 - 5.5) and nutrient-poor substrates of fine sandy loams or loamy fine sands with relatively high organic matter content (Smith 1996, Plummer 1963).

These bogs are generally persistently wet from seepage and are variable in size, typically less than one acre and rarely exceeding 10 acres. EGCP bogs are underlain by an impervious clay layer that, when conditions are right, causes groundwater to constantly seep to the soil surface. The herbaceous groundcover is dense, continuous and floristically rich. It is dominated by sedges, grasses, and many kinds of unique forbs, including Pitcher Plants (*Sarracenia* spp.) and a variety of orchid species. Since Hillside Seepage Bogs are embedded in Longleaf Pine woodlands, they are fire-driven systems that evolved with frequent growing-season fires. Frequent fire prevents invasion by shrubs and trees and stimulates growth, flowering, and seed production by bog herbs (Barker 1980). Bogs are extremely sensitive to surrounding land management activities and are easily degraded or destroyed by activities that alter natural hydrologic regimes.



Eastern Hillside Seepage Bog: Characteristic Plants

Mohr's Bluestem	Andropogon mohrii
Pineland Rayless Goldenrod	Bigelowia nudata
Toothache Grass	Ctenium aromaticum
Pineland Bog Button	Lachnocaulon digynum
Beak Sedges	Rhynchospora spp.
Yellow Trumpet Pitcher Plant	Sarracenia alata
Parrot Pitcher Plant	Sarracenia psittacina
Coastal Plain False Asphodel	Tofieldia racemosa
Coastal Plain Yellow-eyed-grass	Xyris ambigua
Kral's Yellow-eyed-grass	Xyris stricta var. obscura

Current Extent and Status:

Eastern Hillside Seepage Bogs are naturally small in size. Pre-settlement extent of seepage bogs in the EGCP of Louisiana is estimated at less than 2,000 acres, with only 10-25% currently remaining in St. Tammany and Washington Parishes (Smith 1993). The actual remaining acreage is probably less than 10%. These present day bogs are most often found surrounded by commercial timberlands and are degraded. Bog plant species can also be seen persisting along powerline and pipeline right-of-ways where management practices such as mowing keep woody vegetation under control (Sheridan et al. 1997). There is currently only minimal protection for remaining



bogs. TNC's Abita Creek Flatwoods Preserve in St. Tammany Parish contains a seepage bog of approximately 8 acres. No bogs are known from federal or state public lands in the EGCP. One property capturing a portion of a bog is enrolled in LDWF's Natural Areas Registry.

Eastern Hillside Seepage Bog SC	GCN (34)	
Crustaceans (2)	•	
Flatwoods Digger	Fallicambarus oryktes	
Flatnose Crawfish	Procambarus planirostris	
Non-crustacean Arthropods (2)		
Arogos Skipper	Atrytone arogos	
Brou's Mallow Moth	Bagisara brouana	
Amphibians (6)		

Gulf Coast Mud Salamander	Pseudotriton montanus flavissimus
Southern Red Salamander	Pseudotriton ruber vioscai
Small-mouthed Salamander	Ambystoma texanum
Spotted Dusky Salamander	Desmognathus conanti
Three-lined Salamander	Eurycea guttolineata
Southern Two-lined Salamander	Eurycea cirrigera
Birds (5)	
Sedge Wren	Cistothorus platensis
Field Sparrow	Spizella pusilla
Grasshopper Sparrow	Ammodramus savannarum
Henslow's Sparrow	Ammodramus henslowii
Le Conte's Sparrow	Ammodramus leconteii
Mammals (3)	
Southeastern Shrew	Sorex longirostris
Long-tailed Weasel	Mustela frenata
Eastern Spotted Skunk	Spilogale putorius
Plants (16)	
Bog Flame Flower	Macranthera flammea
Chapman's Beak Sedge	Rhynchospora chapmanii
Coastal False Asphodel	Triantha racemosa
Coastal Plain Beak Sedge	Rhynchospora stenophylla
Harper's Yellow-eyed-grass	Xyris scabrifolia
Large White Fringed Orchid	Platanthera blephariglottis var. conspicua
Pale Grass-pink	Calopogon pallidus
Parrot Pitcher Plant	Sarracenia psittacina
Pineland Bogbutton	Lachnocaulon digynum
Purple Pitcher Plant	Sarracenia purpurea
Southern Red Lily	Lilium catesbaei
Spoonleaf Sundew	Drosera intermedia
Spring Hill Flax	Linum macrocarpum
Staghorn Clubmoss	Lycopodiella cernua var. cernua
Tracy's Sundew Yellow Butterwort	Drosera tracyi Pinguicula lutea

Threats Affecting Habitat:

Eastern Hillside Seepage Bogs are very rare in Louisiana. Most existing occurrences are degraded by woody encroachment due to inadequate fire. Residential development is also a serious threat as such development is occurring in close proximity to several bogs.

Eastern Hillside Seepage Bog Threats Assessment:			
1st Level Threat	Scope	Severity	Impact
Residential/Commercial Development	Restricted	Serious	High
Agriculture/Aquaculture	Large	Serious	High
Energy Production & Mining	Small	Slight	Low
Transportation & Service Corridors	Restricted	Moderate	Low
Biological Resource Use	Restricted	Slight	Low
Human Intrusion/Disturbance	Small	Slight	Low
Natural System Modification	Large	Serious	High
Invasive & other Problematic Species	Large	Serious	High
Pollution	Large	Slight	Low
Geological Events	N/A	N/A	N/A
Climate Change & Severe Weather	Pervasive	Slight	Low
Overall Calculated Threat Impact: Very High			

- 1. Prioritize surveys for this habitat type to determine extent and condition type with a focus on identifying the surrounding landscape context (e.g., residential developments, etc.).
- 2. Continue to encourage landowners to implement BMPs and adopt Sustainable Forestry Initiative (SFI) standards in the management of this habitat type.
- 3. Provide cost share funds for landowners to reduce or eliminate costs associated with conducting prescribed burns on their property.
- 4. Work with forest industry to complete chemical brush control and/or hand clearing of brush in degraded, fire-suppressed bogs, and to apply prescribed fire.

INDITAL CONDENSATION

f. Freshwater Floating Marsh

Rarity Rank: S2S3/G2G3

Synonyms: Flotant, Peat Marsh, Prairie Tremblant

Ecological Systems: CES203.470 Mississippi Delta Fresh and Oligohaline Tidal Marsh

General Description:

Freshwater Floating Marsh is an emergent marsh that, along with peat (decomposing organic matter), composes a free-floating mat that rises and falls with water levels. The flotant described herein has a 2-3 ft. thick mat that typically supports the weight of a person. The grass Maidencane (Panicum hemitomon) is the dominant plant in this community and is apparently the best species for forming buoyant floating mats due to its prolific root production. Evidence suggests that this Freshwater Floating Marsh developed from detachment of a rooted marsh following formation of a peat zone (Swarzenski et al. 1991; Sasser et al. 1995; Sasser et al. 1996). Buoyancy of the floating mat is affected by the capacity of the vegetation to float (internal air spaces, vegetative characteristics), capacity of the substrate to retain metabolic gases, and low bulk density of the substrate (Swarzenski et al. 1991; Sasser et al. 1995; Sasser et al. 1996). The Maidencane dominated Freshwater Floating Marshes are buoyant year-round, whereas thick-mat Freshwater Floating Marshes dominated by Bulltongue (Sagittaria lancifolia) are only seasonally buoyant (Swarzenski et al. 1991). Freshwater Floating Marshes of the type described here are typically rainfall, rather than floodwater-driven (Swarzenski et al. 2005), and the pH is usually acidic (C. Swarzenski, personal communication). Peat moss (Sphagnum spp.) is often conspicuous. This habitat supports a number of plants that otherwise occur in acidic seepage wetlands in interior Louisiana, including several showy orchids. As with interior prairies and pine grasslands, Freshwater Floating Marshes are readily colonized by the shrub Waxmyrtle (*Myrica cerifera*). Fire is required to prevent conversion of emergent herbaceous marsh to shrub thicket.

The Maidencane Freshwater Floating Marshes are restricted to fresh water environments. State transitions can occur with environmental changes, such as increases in salinity, sediment input, and nutrient input. With increasing salinity, the plant community may transition to a Bulltongue-dominated community (Sasser et al. 1996, Swarzenski et al. 1991). Key to the sustainability of the Freshwater Floating Marshes is a thick healthy mat. Nutrients and sulfate introduced by seawater can weaken the floating mat by accelerating decomposition of the peat. More than half of the Freshwater Floating Marshes in the Terrebonne Basin have converted to thin unstable mats and open water over the past 50 years (Visser et al. 1996). Concurrently the source of freshwater in the Terrebonne Basin has shifted from rain water to river water (Swarzenski et al. 2008). Eutrophication by introduction of Mississippi River water via diversions may destabilize intact floating marshes (Swarzenski et al., 2008). Salinity pulses, if increasing in persistence and duration, could also destabilize thick mat Freshwater Floating Marsh if the mat is affected.

Colonization of stands of free-floating plants by emergent marsh vegetation can happen. For example, the free-floating invasives Water Hyacinth (*Eichhornia crassipies*) and Common and Giant Salvinia (*Salvinia minima* and S. *molesta*, respectively) can recruit emergent aquatic and wetland plants, eventually forming a well-developed floating mat (Penfound and Earle 1948). Such floating mats are outside of the concept of the Freshwater Floating Marsh discussed here, despite the broad and general application of the term "flotant."



Freshwater Floating Marsh: Characteristic Plants	
Grass Pink	Calopogon tuberosus
Swamp Loosestrife	Decodon verticillatus
Dwarf Umbrella Sedge	Fuirena pumila
Waxmyrtle	Myrica cerifera
Royal Fern	Osmunda regalis
Rose Pagonia	Pagonia ophioglossoides
Maidencane	Panicum hemitomon
Snowy Orchid	Platanthera nivea
Smallhead Beak Sedge	Rhynchospora microcephala
Peat Moss	Sphagnum spp.
Southern Marsh Fern	Thelypteris palustris
Bog Yellow-eyed-grass	Xyris difformis var. difformis
Iris-leaf Yellow-eyed-grass	Xyris laxifolia var. iridifolia

Current Extent and Status:

Floating marshes of all types are estimated to occupy 375,000 acres (Evers et al. 1996; Sasser et al. 1996) but the current extent of Freshwater Floating Marsh as treated here is unknown. Accurate assessments are confounded because almost all low-salinity marshes in the Mississippi River Deltaic Plain are peat-based but only a subset is truly floating. Conservation areas protecting Freshwater Floating Marsh include Salvador and Lake Boeuf WMAs, Jean Lafitte National Historic Park and Preserve, and possibly Mandalay NWR.



Freshwater Floating Marsh SGCN (18)	
Non-crustacean Arthropods (1)	-
Dion Skipper	Euphyes dion
Reptiles (1)	
Alligator Snapping Turtle	Macrochelys temminckii
Birds (13)	
Wood Stork	Mycteria americana
American Bittern	Botaurus lentiginosus
Least Bittern	Ixobrychus exilis
Little Blue Heron	Egretta caerulea
Glossy Ibis	Plegadis falcinellus
Roseate Spoonbill	Platalea ajaja
Osprey	Pandion haliaetus
Bald Eagle	Haliaeetus leucocephalus
King Rail	Rallus elegans
Gull-billed Tern	Gelochelidon nilotica
Caspian Tern	Hydroprogne caspia
Forster's Tern	Sterna forsteri
Loggerhead Shrike	Lanius ludovicianus
Mammals (1)	
West Indian Manatee	Trichechus manatus
Plants (2)	
Bog Moss	Mayaca fluviatilis
Winged Seedbox	Ludwigia alata

Threats Affecting Habitat:

Freshwater Floating Marsh is threatened by input of nutrients and salinity, which is hastened by human activities associated with placement of canals, diversions, and other corridors in the marsh landscape. Inadequate fire is also an issue for some occurrences, which allows shrub dominance. This marsh type is highly buoyant, so has some resilience to subsidence, but increases in salinity associated with subsidence of surrounding rooted marshes poses a serious threat to this habitat.

Freshwater Floating Marsh Threats Assessment:			
1st Level Threat	Scope	Severity	Impact
Residential/Commercial Development	N/A	N/A	N/A
Agriculture/Aquaculture	N/A	N/A	N/A
Energy Production & Mining	Large	Serious	High
Transportation & Service Corridors	Restricted	Serious	Medium
Biological Resource Use	N/A	N/A	N/A
Human Intrusion/Disturbance	Small	Slight	Low
Natural System Modification	Large	Serious	High
Invasive & other Problematic Species	Large	Serious	High
Pollution	Large	Serious	High
Geological Events	Pervasive	Moderate	Medium
			Very
Climate Change & Severe Weather	Pervasive	Extreme	High
Overall Calculated Threat Impact: Very High			

- 1. Accurately assess the amount and condition of Freshwater Floating Marshes (with Maidencane as the dominant).
- 2. Conduct vegetation and floristic inventories of reference sites including the collection of voucher specimens.
- 3. Conduct zoological inventories of this habitat.
- 4. Protect this community from further fragmentation and vigorously prevent further canal development in and around Freshwater Floating Marshes, as canals provide avenues for agents of environmental change (salinity, nutrients).
- 5. Work with CPRA and other coastal restoration organizations to help them understand the nature and uniqueness of this habitat, and to prevent degradation of this habitat by nutrient and sediment input associated with freshwater diversions.
- 6. Work within LDWF, and with the National Park Service (NPS) and USFWS to apply appropriate management in this habitat, specifically prescribed burning.
- 7. Develop outreach materials to increase public awareness of this unique habitat.

g. Freshwater Marsh

Rarity Rank: S2/G3G4

Synonyms: Fresh Marsh, Paille Fine (pronounced "pie feen") Marsh

Ecological Systems: CES203.467 Gulf Coast Chenier Plain Fresh and Oligohaline Tidal

Marsh

CES203.470 Mississippi Delta Fresh and Oligohaline Tidal Marsh

General Description:

Freshwater Marsh is normally located adjacent to Intermediate Marsh along the northern most extent of the coastal marshes, although it may occur beside coastal bays where freshwater enters (e.g., Atchafalaya Bay). Small pools or ponds may be scattered. The floristic composition of these sites is quite heterogeneous and variable from site to site. Frequency and duration of flooding, which are intimately related to microtopography, seem to be the primary factors governing plant species distributions. Substrate, current flow, salinity, competition, and allelopathy are also important in determining species distribution patterns. Freshwater Marsh has the greatest plant diversity and highest soil organic matter content of any marsh type. Chabreck (1972) reported 92 plant species in Freshwater Marsh versus only 17 in Salt Marsh. Epiphytic and benthic algae are two other major autotroph groups in Freshwater Marsh. Salinities are usually less than 2 ppt and average about 0.5-1 ppt. A significant portion of Louisiana's Freshwater Marsh is Freshwater Floating Marsh which occurs in the Deltaic Plain of Louisiana. Freshwater Floating Marshes are treated as a separate habitat due to their uniqueness.

Wildlife populations are generally highest in Freshwater Marsh, and this habitat supports high numbers of wintering waterfowl. As with the other marsh types, Freshwater Marsh acts as an important nursery area for the young of many marine species, such as Atlantic Croaker, Spotted Seatrout, Black Drum, and flounder. This community may change to a more saline marsh type due to salt water intrusion or may become open water due to subsidence.



Freshwater Marsh: Characteristic PlantsMaidencanePanicum hemitomonBull TongueSagittaria lancifoliaGulf Coast Spike SedgeEleocharis cellulosaSquare-Stem Spike SedgeEleocharis quadrangulataSawgrassCladium mariscoidesSouthern Cut GrassLeersia hexandraBroadleaf CattailTypha latifolia

Current Extent and Status:

Freshwater Marsh has undergone the largest reduction in acreage of any of the marsh types over the past 20 years, due mainly to salt water intrusion, canal dredging, and commercial, industrial and residential development. Pre-settlement acreage was estimated at 1 to 2 million acres, but has been reduced to 25-50% of this original extent (Smith 1993). The largest contiguous tracts of Freshwater Marsh occur in Terrebonne, St. Mary, Vermillion, Cameron, Lafourche and St. Charles Parishes (Hartley et al. 2000). In the Chenier Plain of southwestern Louisiana, federal lands containing Freshwater Marsh habitat include Sabine, Cameron



Prairie, and Lacassine NWRs. White Lake Wetlands Conservation Area captures a substantial amount of Freshwater Marsh. In the Deltaic Plain of southeastern Louisiana, LDWF lands with Freshwater Marsh habitat include the Atchafalaya Delta WMA, Salvador WMA, Timken WMA, Pass-a-Loutre WMA, Pearl River WMA, and to a lesser extent Joyce and Maurepas Swamp WMAs. Federal lands with Freshwater Marsh in the Deltaic Plain include Delta, Bayou Sauvage, Big Branch, and Mandalay NWRs.

Freshwater Marsh SGCN (48)	
Non-crustacean Arthropods (1)	
Dion Skipper	Euphyes dion
Marine Fish (4)	
Diamond Killifish	Adinia xenica
Saltmarsh Topminnow	Fundulus jenkinsi
Bayou Killifish	Fundulus pulvereus
Chain Pipefish	Syngnathus louisianae
Reptiles (2)	
Alligator Snapping Turtle	Macrochelys temminckii
Western Chicken Turtle	Deirochelys reticularia miaria

Birds (32) Wood Stork Mycteria americana American Bittern Botaurus lentiginosus Least Bittern Ixobrychus exilis Glossy Ibis Plegadis falcinellus Platalea ajaja Roseate Spoonbill Mottled Duck Anas fulvigula Northern Pintail Anas acuta Canvasback Aythya valisineria Redhead Aythya americana Aythya affinis Lesser Scaup Pandion haliaetus Osprey White-tailed Kite Elanus leucurus Bald Eagle Haliaeetus leucocephalus Yellow Rail Coturnicops noveboracensis Black Rail Laterallus jamaicensis King Rail Rallus elegans Sandhill Crane Antigone canadensis Whooping Crane Grus americana Hudsonian Godwit Limosa haemastica Marbled Godwit Limosa fedoa Dunlin Calidris alpina Limnodromus griseus Short-billed Dowitcher Gull-billed Tern Gelochelidon nilotica Caspian Tern Hydroprogne caspia Common Tern Sterna hirundo Forster's Tern Sterna forsteri Short-eared Owl Asio flammeus Loggerhead Shrike Lanius ludovicianus Sedge Wren Cistothorus platensis Marsh Wren Cistothorus palustris Le Conte's Sparrow Ammodramus leconteii Ammodramus nelsoni Nelson's Sparrow Mammals (1) West Indian Manatee Trichechus manatus Plants (8) Blue Water-lily Nymphaea elegans Golden Canna Canna flaccida Grapefruit Primrose-willow Ludwigia sphaerocarpa Hemlock Water-parsnip Sium suave

Narrow-fruit Horned Beak Sedge	Rhynchospora inundata
Rooted Spike Sedge	Eleocharis radicans
Slim Spikerush	Eleocharis elongata
Swamp Milkweed	Asclepias incarnata

Threats Affecting Habitat:

Threats to this habitat include subsidence, salinity input, and invasive species (especially Feral Hogs and Nutria). Increased storm frequency and intensity associated with climate change would subject Freshwater Marshes to greater disturbance and potentially result in higher incidences of salt water intrusion, in concert with SLR.

Freshwater Marsh Threats Assessment	<u>!</u>		
1st Level Threat	Scope	Severity	Impact
Residential/Commercial Development	N/A	N/A	N/A
Agriculture/Aquaculture	N/A	N/A	N/A
Energy Production & Mining	Restricted	Moderate	Low
Transportation & Service Corridors	Restricted	Moderate	Low
Biological Resource Use	N/A	N/A	N/A
Human Intrusion/Disturbance	Restricted	Slight	Low
Natural System Modification	N/A	N/A	N/A
Invasive & other Problematic Species	Pervasive	Serious	High
Pollution	N/A	N/A	N/A
Geological Events	Pervasive	Slight	Low
Climate Change & Severe Weather	Pervasive	Moderate	Medium
Overall Calculated Threat Impact: Low			

- 1. Support efforts by the NRCS Plant Materials Center and other growers to produce a greater variety of plant species for the restoration of coastal habitats as well as for mitigation.
- 2. Continue to work with USACE to develop better strategies for the placement of dredge materials as a restoration method for this habitat type, particularly in the Mississippi Delta.
- 3. Work with CPRA, LCA, CWPPRA, USACE, and other stakeholders to broaden coastal restoration projects to include Freshwater Marsh.
- 4. Utilize sediment pipeline delivery to create Freshwater Marsh.

h. Intermediate Marsh Rarity Rank: S3/G4

Synonyms: Oligohaline Marsh

Ecological Systems: CES203.467 Gulf Coast Chenier Plain Fresh and Oligohaline Tidal

Marsh

CES203.470 Mississippi Delta Fresh and Oligohaline Tidal Marsh

General Description:

Intermediate Marsh is fresh most of the time, but is occasionally affected by saltwater inputs associated with tropical storm surges. This marsh type typically lies between Brackish Marsh and Freshwater Marsh and in estuaries, although it infrequently may be adjacent to the Gulf of Mexico. Intermediate Marsh has an irregular tidal regime and is oligohaline (salinity of 3-10 ppt). Small pools or ponds may be scattered throughout the marsh. Plant diversity and soil organic matter content is higher than in Brackish Marsh. This marsh is characterized by a diversity of species, many of which are found in Freshwater Marsh and some of which are found in Brackish Marsh. Chabreck (1972) reported 55 plant species in Intermediate Marsh versus only 17 species in Salt Marsh. Intermediate Marsh is often dominated by Marshhay Cord Grass. Two other major autotrophic groups in Intermediate Marsh are epiphytic and benthic algae. Intermediate Marsh occupies the smallest acreage of any of the four marsh types. This marsh type is important to many bird species including large numbers of wintering waterfowl. Intermediate Marsh is also critical nursery habitat for larval marine organisms. Gradual changes in salinity conditions can cause this habitat to shift towards Brackish Marsh.



Intermediate Marsh: Characteristic Plants	
Walking Spike Sedge	Eleocharis rostellata
Southern Cattail	Typha domingensis
Marshhay Cord Grass	Spartina patens
Hog Cane	Spartina cynosuroides
California Bulrush	Schoenoplectus californicus
Leafy Three Square	Schoenoplectus americanus
Bull Tongue	Sagittaria lancifolia

Current Extent and Status:

Acreage of Intermediate Marsh appears to be decreasing due to salt water intrusion, canal dredging, and commercial, industrial, and residential development. Pre-settlement acreage was estimated at 100,000 to 500,000 acres, but has been reduced to 50-75% of this original extent (Smith 1993). The largest contiguous tracts of Intermediate Marsh occur in Cameron, Vermilion, Terrebonne, and Lafourche Parishes (Hartley et al. 2000). In the Chenier Plain of southwestern Louisiana, Rockefeller State Wildlife Refuge and Sabine NWR contain Intermediate to Brackish Marshes. In the Deltaic Plain, Intermediate



Marsh can be found on Pointe-aux-Chenes, Pass-a-Loutre, Pearl River, Biloxi, and Manchac WMAs as well as Bayou Sauvage and Big Branch NWRs, and Jean Lafitte National Park and Preserve.

Intermediate Marsh SGCN (47)	
Non-crustacean Arthropods (1)	
Dion Skipper	Euphyes dion
Marine Fish (8)	
Gold Brotula	Gunterichthys lonigpenis
Diamond Killifish	Adinia xenica
Saltmarsh Topminnow	Fundulus jenkinsi
Bayou Killifish	Fundulus pulvereus
Opossum Pipefish	Microphis brachyurus
Chain Pipefish	Syngnathus louisianae
Emerald Sleeper	Erotelis smaragdus
Violet Goby	Gobioides broussonnetii

Birds (37) Mottled Duck Anas fulvigula Northern Pintail Anas acuta Canvasback Aythya valisineria Redhead Aythya americana Lesser Scaup Aythya affinis Brown Pelican Pelecanus occidentalis American Bittern Botaurus lentiginosus Least Bittern Ixobrychus exilis Little Blue Heron Egretta caerulea Reddish Egret Egretta rufescens Glossy Ibis Plegadis falcinellus Roseate Spoonbill Platalea ajaja Pandion haliaetus Osprey White-tailed Kite Elanus leucurus Bald Eagle Haliaeetus leucocephalus Black Rail Laterallus jamaicensis Clapper Rail Rallus crepitans King Rail Rallus elegans Sandhill Crane Antigone canadensis Whooping Crane Grus americana American Oystercatcher Haematopus palliatus Marbled Godwit Limosa fedoa Dunlin Calidris alpina Short-billed Dowitcher Limnodromus griseus Coastal Least Tern Sternula antillarum Gull-billed Tern Gelochelidon nilotica Caspian Tern Hydroprogne caspia Common Tern Sterna hirundo Forster's Tern Sterna forsteri Thalasseus maximus Royal Tern Sandwich Tern Thalasseus sandvicensis Asio flammeus Short-eared Owl Loggerhead Shrike Lanius ludovicianus Sedge Wren Cistothorus platensis Marsh Wren Cistothorus palustris Le Conte's Sparrow Ammodramus leconteii Ammodramus nelsoni Nelson's Sparrow Mammals (1) West Indian Manatee Trichechus manatus

Threats Affecting Habitat:

Aside from various sources of habitat disturbance, subsidence and salt water intrusion threaten this marsh type by converting it to open water, Brackish Marsh, or Salt Marsh.

Intermediate Marsh Threats Assessment:			
1st Level Threat	Scope	Severity	Impact
Residential/Commercial Development	N/A	N/A	N/A
Agriculture/Aquaculture	N/A	N/A	N/A
Energy Production & Mining	Restricted	Moderate	Low
Transportation & Service Corridors	Restricted	Moderate	Low
Biological Resource Use	N/A	N/A	N/A
Human Intrusion/Disturbance	Restricted	Slight	Low
Natural System Modification	N/A	N/A	N/A
Invasive & other Problematic Species	Large	Serious	High
Pollution	Restricted	Moderate	Low
Geological Events	Pervasive	Slight	Low
Climate Change & Severe Weather	Pervasive	Moderate	Medium
Overall Calculated Threat Impact: High	n		

- 1. Support efforts by the NRCS Plant Materials Center and other growers to produce a greater variety of plant species for the restoration of coastal habitats and for mitigation.
- 2. Work with USACE and state agencies to ensure water control structures provide the maximum benefit to Intermediate Marsh.
- 3. Work with landowners and NRCS to develop BMPs for livestock production in this habitat.
- 4. Work with CPRA, LCA, CWPPRA, USACE and other stakeholders for protection and restoration of Intermediate Marsh and shoreline stabilization as well as to expand coastal restoration projects to include this habitat.

i. Louisiana Beach

Rarity Ranks: S2 Synonyms: none

Ecological System: CES203.469 Louisiana Beach

General Description:

Louisiana's coastal sediments are derived from the Mississippi River. Louisiana Beaches form along the Gulf facing shoreline, and are low in elevation. These beaches are usually composed of fine sands, and are generally less well-developed than beaches along other parts of the Gulf Coast. Beaches composed of shell fragments are found primarily along the low-energy shorelines in the central portion of the Louisiana coast. A distinctive feature of Louisiana Beaches is the replacement of Sea Oats (*Uniola paniculata*), a grass much more characteristic of beaches (especially) to the east, by Marshhay Cord Grass (*Spartina patens*) (Barbour et al. 1987). This habitat includes several ecological associations (NatureServe 2015).





Louisiana Beach: Characteristic Plants	
Gregg's Amaranth	Amaranthus greggii
Sea Rockets	Cakile spp.
Gulf Croton	Croton punctatus
Bitter Panicum	Panicum amarum
Railroad Vine	Ipomoea imperati
Goat Foot Morning Glory	Ipomoea pes-capre
Seashore Paspalum	Paspalum vaginatum
Camphor Daisy	Rayjacksonia phyllocephala
Sea Purslane	Sesuvium portulacastrum
Seaside Goldenrod	Solidago sempervirens
Marshhay Cord Grass	Spartina patens
Virginia Dropseed	Sporobolus virginicus
Amberique Bean	Strophostyles helvula
Sea Blites	Suaeda linearis

Current Extent and Status:

Well-developed Louisiana Beaches occur on the Chenier Plain from the town of Cameron west nearly to Sabine Pass. Shell beaches are found mainly on the central part of the coast in Vermilion and Iberia Parishes. On the Deltaic Plain, this habitat is present on Barrier Islands and portions of the mainland in Lafourche Parish. Several artificial and natural islands at the mouth of the Mississippi River are developing Louisiana Beach habitat. Exemplary Louisiana Beach habitat occurs on Trinity and Timbalier Islands in the Isle Dernieres Barrier Islands Refuge, on Grand Terre Island, along the mainland near Port



Fourchon, and in the vicinity of Johnson Bayou in Cameron Parish where Louisiana Beach is situated seaward from Coastal Dune Grassland. Louisiana Beach habitat can also be found on Breton NWR.

Louisiana Beach SGCN (43)	
Crustaceans (3)	
Beach Ghost Shrimp	Callichirus islagrande
Carolinian Ghost Shrimp	Callichirus major
Peppermint Shrimp	Lysmata wurdemanni
Non-crustacean Arthropods (3)	
Eastern Beach Tiger Beetle	Habroscelimorpha dorsalis venusta
Bay Skipper	Euphyes bayensis
Louisiana Eyed Silkmoth	Automeris louisiana
Reptiles (3)	
Mississippi Diamond-backed Terrapin	Malaclemys terrapin pileata
Loggerhead Sea Turtle	Caretta caretta
Kemp's Ridley Sea Turtle	Lepidochelys kempii
Birds (22)	
Lesser Scaup	Aythya affinis
Brown Pelican	Pelecanus occidentalis
Reddish Egret	Egretta rufescens
Snowy Plover	Charadrius nivosus
Wilson's Plover	Charadrius wilsonia
Piping Plover	Charadrius melodus
American Oystercatcher	Haematopus palliatus

Long-billed Curlew	Numenius americanus
Marbled Godwit	Limosa fedoa
Red Knot	Calidris canutus
Dunlin	Calidris alpina
Short-billed Dowitcher	Limnodromus griseus
Sooty Tern	Onychoprion fuscatus
Coastal Least Tern	Sternula antillarum
Gull-billed Tern	Gelochelidon nilotica
Caspian Tern	Hydroprogne caspia
Common Tern	Sterna hirundo
Forster's Tern	Sterna forsteri
Royal Tern	Thalasseus maximus
Sandwich Tern	Thalasseus sandvicensis
Black Skimmer	Rynchops niger
Peregrine Falcon	Falco peregrinus
Plants (12)	
Big Sandbur	Cenchrus myosuroides
Canada Spike Sedge	Eleocharis geniculata
Coastal Ground-cherry	Physalis angustifolia
Dune Sandbur	Cenchrus tribuloides
Gregg's Amaranth	Amaranthus greggii
Gulf Bluestem	Schizachyrium maritimum
Inkberry	Scaevola plumieri
Sand Dune Spurge	Chamaesyce bombensis
Sand Rose-gentian	Sabatia arenicola
Sea Oats	Uniola paniculata
Southern Hairgrass	Muhlenbergia capillaris var. filipes
Woolly Honeysweet	Tidestromia lanuginosa
-	

Threats Affecting Habitat:

Many Louisiana Beach occurrences are impacted by vehicle traffic and trash accumulation. The maintenance of Louisiana Beaches is dependent upon sand supply, which is lacking in most cases due to reduced coarse sediment in the Mississippi River, and impediments to longshore sand movement by features such as jetties. Invasive species pose a threat. Potential increased frequency and intensity of tropical storms associated with climate change may also threaten this habitat, in concert with inundation resulting from SLR.

Louisiana Beach Threats Assessment:				
1st Level Threat	Scope	Severity	Impact	
Residential/Commercial Development	Restricted	Moderate	Low	
Agriculture/Aquaculture	Restricted	Serious	Medium	
Energy Production & Mining	Restricted	Serious	Medium	
Transportation & Service Corridors	N/A	N/A	N/A	
Biological Resource Use	N/A	N/A	N/A	
Human Intrusion/Disturbance	Pervasive	Serious	High	
Natural System Modification	Pervasive	Serious	High	
Invasive & other Problematic Species	Pervasive	Serious	High	
Pollution	Pervasive	Slight	Low	
Geological Events	N/A	N/A	N/A	
Climate Change & Severe Weather	Pervasive	Moderate	Medium	
Overall Calculated Threat Impact: High				

- 1. Provide general guidelines for prohibited activities on beaches to be used as a standard by local municipalities and work with local enforcement groups to enforce rules.
- 2. Close beaches to vehicle traffic by installing signs and vehicle barriers.
- 3. Assure designated parking areas are available at all beach access points. Advise local municipalities on where to acquire funds to provide such areas and advise on how to install with the least amount of impact to the resource.
- 4. Where appropriate, install segmented breakwaters and sand fencing to retain sand for development of Louisiana Beach; augment sand supply by depositing sand on or just offshore from beaches.
- 5. Conduct research to determine impacts of cattle grazing to Louisiana Beach habitat and associated wildlife.

j. Mississippi Terrace Prairie

Rarity Ranks: SX/G2

Synonyms: Macon Ridge Prairie

Ecological Systems: CES203.549 Lower Mississippi Alluvial Plain Grand Prairie

General Description:

Mississippi Terrace Prairie was a tall-grass prairie type of northeastern Louisiana found on Pleistocene terraces within the MRAP floodplain. These prairies may have been similar to the Grand Prairie of eastern Arkansas. Frequent fire and soil type would have prevented invasion of woody species. Topographic maps indicate some historical occurrences of Mississippi Terrace Prairies in northeastern Louisiana, such as the Boeuf Prairie in Franklin Parish. This habitat is now extirpated in Louisiana.

Mississippi Terrace Prairie: Characteristic Plants		
Big Bluestem	Andropogon gerardii	
Switch Grass	Panicum virgatum	
Indian Grass	Sorghastrum nutans	
Tall Dropseed	Sporobolus asper	
Eastern Gamma Grass	Tripsacum dactyloides	

Current Extent and Status:

Mississippi Terrace Prairie historically occupied less than 2,000 acres (Smith 1993). This habitat was historically known from the MRAP ecoregion in northeast Louisiana. This community was converted primarily to agriculture, but some areas were also converted for housing development. No known examples remain today.



Mississippi Terrace Prairie SGCN (24)		
Non-crustacean Arthropods (3)		
American Bumble Bee	Bombus pensylvanicus	
Monarch	Danaus plexippus	
Nutmeg Underwing	Catocala atocala	

Amphibians (1) Southern Crawfish Frog Lithobates areolatus areolatus Reptiles (5) Western Chicken Turtle Deirochelys reticularia miaria Western Slender Glass Lizard Ophisaurus attenuatus attenuatus Eastern Hog-nosed Snake Heterodon platirhinos Timber Rattlesnake Crotalus horridus Six-lined Racerunner Aspidoscelis sexlineata **Birds** (13) Northern Bobwhite Colinus virginianus Short-eared Owl Asio flammeus Loggerhead Shrike Lanius ludovicianus Sedge Wren Cistothorus platensis Sprague's Pipit Anthus spragueii Field Sparrow Spizella pusilla Chondestes grammacus Lark Sparrow Grasshopper Sparrow Ammodramus savannarum Ammodramus henslowii Henslow's Sparrow Le Conte's Sparrow Ammodramus leconteii Painted Bunting Passerina ciris Dickcissel Spiza americana Eastern Meadowlark Sturnella magna

Habitat Research Needs/Conservation Actions:

Mammals (2)

Louisiana Black Bear

Long-tailed Weasel

- 1. Conduct field surveys within and near areas that historically supported Mississippi Terrace Prairie for grasslands which retain some prairie plants, such as pastures and neglected agricultural land ("go-back" lands).
- 2. Promote management (e.g., prescribed fire) on prairie-like grasslands in areas where this habitat occurred historically.

Ursus americanus luteolus

Mustela frenata

k. Saline Prairie

Rarity Rank: S1S2/G1G2

Synonyms: Alkali Flats, Barrens, Salt Barrens, Slicks

Ecological Systems: CES203.291 West Gulf Coastal Plain Saline Glade

General Description:

Saline Prairies are small-scale grasslands, often occurring in complexes of small openings. Saline Prairies range from less than one acre to about 30 acres in size. There are two types of Saline Prairies classified by hydrology and landscape position: Dry-mesic (upland) and wet. Dry-mesic Saline Prairies occur on fluvial terraces adjacent to active small stream floodplains, and their soils formed in Pleistocene alluvium. Wet Saline Prairies occur in stream valleys subject to regular flooding. Wet Saline Prairies sometimes transition upslope into dry-mesic Saline Prairies.

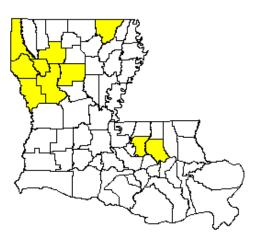
Upland Saline Prairie soils have high levels of exchangeable sodium and sometimes magnesium in the subsoil and near the surface horizons which create extreme conditions for plant growth. Such conditions include relatively high alkalinity, very poor movement of water and air in the soil, resistance to wetting that can induce droughty conditions, resistance to drying once saturated, and a sodic horizon in the subsoil which acts much like a dense claypan that is resistant to root penetration. The principal soils supporting this community in the UWGCP and EGCP are the Bonn and Lafe series. Occurrences in the WGCP are on Brimstone soils. A detailed study of the flora and edaphics of several upland Saline Prairies by Reid et al. (2010) revealed that the soils of upland Saline Prairies are not truly saline (containing high levels of dissolved salts as indicated by electrical conductivity), but are sodic (a.k.a. natric, alkali). The flora of upland prairies studied by Reid et al. (2010) had very few typical salt-tolerant plants and supported plants that are ephemeral, expressing themselves in the early spring when there is adequate moisture, and plants that are very drought tolerant. The upland Saline Prairie flora has substantial overlap with the flora of Sandstone Glades/Outcrops (MacRoberts et al. 2009; Reid et al. 2010). Wet Saline Prairies occur on lower landscape positions than upland prairies and are seasonally flooded. The flora of wet Saline Prairies is entirely different from that of upland prairies and includes several plants that also occur in coastal saline habitats. Wet Saline Prairies also feature large barren patches, and are in need of more detailed study.



Upland Saline Prairie, De Soto Parish

Saline Prairie: Characteristic Plan	ts	
Dry-Mesic Saline Prairies (fluvial terraces flanking small stream floodplains)		
Slimspike Threeawn	Aristida longespica	
Nuttall's Rayless Goldenrod	Bigelowia nuttallii (northcentral LA)	
Silver Dwarf Morning-Glory	Evolvulus sericeus	
Earth-fruit	Geocarpon minimum	
Narrowleaf Sumpweed	Iva angustifolia	
Drummond's Nailwort	Minuartia drummondii	
Prickly Pear	Opuntia nemoralis (northwest LA)	
Texas Sunnybell	Schoenolirion wrightii	
Poverty Dropseed	Sporobolus vaginiflorus	
Whorled Dropseed	Sporobolus pyramidatus	
Small-flowered Flame Flower	Talinum parviflorum	
Wet Saline Prairies (in stream valle	eys, seasonally flooded)	
Crested Saltbush	Atriplex cristata	
Salt Grass	Distichlis spicata	
Pale Spike Sedge	Eleocharis macrostachya	
Marsh Fimbry	Fimbristylis castanea	
Seaside Heliotrope	Heliotropium curassavicum	
Switch Grass	Panicum virgatum	
Prairie Cordgrass	Spartina pectinata	
Seaside Goldenrod	Solidago sempervirens	

Saline Prairie is estimated to have occupied less than 2,000 acres historically (Smith 1993). It is unclear whether this estimate includes both upland and wet variants. An effort was made during 2006-2008 to locate Saline Prairies in northwestern Louisiana. This work was very successful, revealing about 10 new records and expanding the range of the Saline Prairie to include three additional parishes (Reid et al. 2010). Saline Prairie is likely extirpated in East Baton Rouge and Livingston Parishes, however, small remnants in these parishes may persist in utility corridors that intersect sodic/alkali soils.



Saline Prairie SGCN (49)	
Non-crustacean Arthropods (4)	
Saline Prairie Scarab Beetle	Ataenius robustus
Comanche Harvester Ant	Pogonomyrmex comanche
American Bumble Bee	Bombus pensylvanicus
Monarch	Danaus plexippus
Reptiles (7)	·
Western Slender Glass Lizard	Ophisaurus attenuatus attenuatus
Texas Horned Lizard	Phrynosoma cornutum
Southern Prairie Skink	Plestiodon septentrionalis obtusirostris
Eastern Hog-nosed Snake	Heterodon platirhinos
Western Chicken Turtle	Deirochelys reticularia miaria
Six-lined Racerunner	Aspidoscelis sexlineata
Eastern Coachwhip	Coluber flagelllum
Birds (10)	
Northern Bobwhite	Colinus virginianus
American Woodcock	Scolopax minor
Loggerhead Shrike	Lanius ludovicianus
Sprague's Pipit	Anthus spragueii
Smith's Longspur	Calcarius pictus
Field Sparrow	Spizella pusilla
Grasshopper Sparrow	Ammodramus savannarum
Henslow's Sparrow	Ammodramus henslowii
Le Conte's Sparrow	Ammodramus leconteii
Eastern Meadowlark	Sturnella magna
Mammals (5)	

Eastern Harvest Mouse	Reithrodontomys humulis
Northern Pygmy Mouse	Baiomys taylori
Baird's Pocket Gopher	Geomys breviceps sagittatus
Oak Ridge Pocket Gopher	Geomys breviceps breviceps
Long-tailed Weasel	Mustela frenata
Plants (23)	
American Bird's-foot-trefoil	Lotus unifoliolatus
Arkansas Caric Sedge	Carex arkansana
Cotton-rose	Evax verna
Dixie Stitchwort	Minuartia muscorum
Drummond's Sandwort	Minuartia drummondii
Earth-fruit	Geocarpon minimum
Elliott's Sida	Sida elliottii
Evening Rainlily	Cooperia drummondii
Flame Hedgehyssop	Gratiola flava
Hall's Panic Grass	Panicum hallii var. filipes
Narrowleaf Gumweed	Grindelia lanceolata var. lanceolata
Pale Umbrella-wort	Mirabilis albida
Prairie Cord Grass	Spartina pectinata
Rosemary Rockrose	Helianthemum rosmarinifolium
San Saba Pinweed	Lechea san-sabeana
Small-flower Flameflower	Phemeranthus parviflorus
Smooth Scorpionweed	Phacelia glabra
Texas Saxifrage	Saxifraga texana
Texas Sunnybell	Schoenolirion wrightii
Tumble Grass	Schedonnardus paniculatus
Upland Swamp Privet	Forestiera ligustrina
Wand Blackroot	Pterocaulon virgatum
Wolf's Spike Sedge	Eleocharis wolfii

Saline Prairies are threatened by disturbance associated with mineral extraction, roads and service corridors, as well as afforestation attempts. Feral Hogs pose a serious threat to Saline Prairies.

Saline Prairie Threats Assessment: 1st Level Threat Scope **Severity Impact** Residential/Commercial Development Small Extreme Low Agriculture/Aquaculture Restricted Moderate Low Verv **Energy Production & Mining** Pervasive Extreme High Transportation & Service Corridors Restricted Moderate Low Biological Resource Use N/A N/A N/A Human Intrusion/Disturbance Moderate Medium Large Natural System Modification N/A N/A N/A Invasive & other Problematic Species Pervasive Moderate Medium Pollution N/A N/A N/A Geological Events N/A N/A N/A Climate Change & Severe Weather N/A N/A N/A **Overall Calculated Threat Impact:** Medium

Habitat Research Needs/Conservation Actions:

- 1. Continue surveys to monitor the current extent and condition of this habitat type.
- 2. Conduct detailed studies of flora and edaphics of Wet Saline Prairies.
- 3. Conduct surveys to determine invertebrate assemblages on Saline Prairies.
- 4. Provide assistance with Feral Hog control in this habitat to landowners; disturbance by hogs is a particular threat.
- 5. Target occurrences of Saline Prairie in northwest Louisiana for permanent protection via servitudes or land acquisition.

l. Salt Marsh

Rarity Rank: S3S4/G5

Synonyms: Smooth Cord Grass Marsh, Saltgrass Marsh, Saline Marsh

Ecological Systems: CES203.468 Gulf Coast Chenier Plain Salt and Brackish Tidal

Marsh

CES203.471 Mississippi Delta Salt and Brackish Tidal Marsh

General Description:

Typically, Salt Marsh is the marsh area closest to the beach rim of the Gulf of Mexico, and in general, varies from 1-15 miles in width. These marshes are regularly tidally flooded, flat, polyhaline areas dominated by salt-tolerant grasses and very few other species. Small pools or ponds may be scattered. Salt Marsh has the lowest plant diversity and soil organic matter content of any marsh type. This community is strongly dominated by Smooth Cord Grass. Two other major groups of autotrophs found in Salt Marsh are microscopic algae on the surface of the vascular plants and benthic algae (usually diatoms) living on or in the marsh sediment. Soil and water conditions regulate plant growth, and salinity appears to be the primary factor determining species composition. The mean salinity of Salt Marsh is about 16 ppt. The area of Salt Marsh is increasing, apparently due to salt water intrusion resulting in shifts in marsh salinity levels. Salt Marsh provides nursery areas for larval forms of many species such as shrimp, crabs, Red Drum, Spotted Seatrout, and Gulf Menhaden, and greatly enhances the production of such marine organisms due to the enormous primary productivity of the Salt Marsh vegetation. Factors which promote the growth of Salt Marsh plants include: (1) a long growing season, (2) abundant rainfall, (3) presence of soil nutrients, (4) low tide differential, and (5) tidally transported nutrients. Factors negatively impacting Salt Marsh include prolonged periods of inundation (whether caused by winds, tides, rain, or hurricanes), subsidence, and erosion.

Salt Marsh, St. Bernard Parish

Salt

Marsh also functions as a nitrogen and phosphorus sink (at least seasonally), thereby improving the quality of water that passes through it. In addition, Salt Marsh can alleviate the effects of storms and flooding by acting as a buffer and providing storage for large amounts of water. Although Salt Marsh is known for low species diversity overall, a few species are wholly dependent on this habitat. For example, Seaside Sparrow (*Ammodramus maritimus*) is endemic to Salt Marsh, one of only five such Salt Marsh-obligate vertebrate species on Earth (Greenberg et al. 2006).

Salt Marsh: Characteristic Plants	
Salt Wort	Batis maritima
Sea Ox-Eye	Borrichia frutescens
Salt Grass	Distichlis spicata
Black Needle Rush	Juncus roemerianus
Smooth Cord Grass	Spartina alterniflora

Salt Marsh is estimated to have occupied 500,000 to 1,000,000 acres in pre-settlement times, with an estimated 50-75% remaining (Smith 1993). Salt Marsh is most extensive on the deltaic plain of southeast Louisiana. The area of Salt Marsh is currently increasing, apparently due to salt water intrusion resulting in shifts in marsh salinity levels (LNHP 2009). However, coastal erosion and subsidence are threats because they act to convert marsh to open, shallow water.



Salt Marsh SGCN (49)	
Crustaceans (1)	•
Estuarine Ghost Shrimp	Lepidophthalmus louisianensis
Non-crustacean Arthropods (5)	
Bay Skipper	Euphyes bayensis
Obscure Skipper	Panoquina panoquinoides
Western Pygmy Blue	Brephidium exilis
Eastern Pygmy Blue	Brephidium pseudofea
Louisiana Eyed Silkmoth	Automeris louisiana
Marine Fish (3)	-
Diamond Killifish	Adinia xenica
Bayou Killifish	Fundulus pulvereus
Texas Pipefish	Syngnathus texanus
Reptiles (3)	
Gulf Saltmarsh Snake	Nerodia clarkii clarkii
Kemp's Ridley Sea Turtle	Lepidochelys kempii
Mississippi Diamond-backed Terrapin	Malaclemys terrapin pileata
	<u> </u>
Birds (35)	
Mottled Duck	Anas fulvigula
Northern Pintail	Anas acuta
Canvasback	Aythya valisineria
Redhead	Aythya americana
Lesser Scaup	Aythya affinis
Brown Pelican	Pelecanus occidentalis
American Bittern	Botaurus lentiginosus

Least Bittern	Ixobrychus exilis
Little Blue Heron	Egretta caerulea
Reddish Egret	Egretta rufescens
Glossy Ibis	Plegadis falcinellus
Roseate Spoonbill	Platalea ajaja
Osprey	Pandion haliaetus
White-tailed Kite	Elanus leucurus
Bald Eagle	Haliaeetus leucocephalus
Black Rail	Laterallus jamaicensis
Clapper Rail	Rallus crepitans
Whooping Crane	Grus americana
American Oystercatcher	Haematopus palliatus
Marbled Godwit	Limosa fedoa
Dunlin	Calidris alpina
Short-billed Dowitcher	Limnodromus griseus
Coastal Least Tern	Sternula antillarum
Gull-billed Tern	Gelochelidon nilotica
Caspian Tern	Hydroprogne caspia
Common Tern	Sterna hirundo
Forster's Tern	Sterna forsteri
Royal Tern	Thalasseus maximus
Sandwich Tern	Thalasseus sandvicensis
Black Skimmer	Rynchops niger
Short-eared Owl	Asio flammeus
Sedge Wren	Cistothorus platensis
Marsh Wren	Cistothorus palustris
Nelson's Sparrow	Ammodramus nelsoni
Seaside Sparrow	Ammodramus maritimus
Mammals (1)	
West Indian Manatee	Trichechus manatus
Plants (1)	
Key Grass	Monanthochloe littoralis

Salt Marshes are threatened by disturbance from several human sources, subsidence, and potentially by increased tropical storm frequency and intensity associated with climate change. All of these threats act to reduce the extent of Salt Marsh by converting marsh to open water. Of particular concern in this regard are the impacts caused by Feral Hogs and Nutria.

Salt Marsh Threats Assessment: 1st Level Threat Scope Severity **Impact** Residential/Commercial Development N/A N/A N/A Agriculture/Aquaculture Small Moderate Low **Energy Production & Mining** Large Serious High Transportation & Service Corridors Serious High Large Biological Resource Use N/A N/A N/A N/A Human Intrusion/Disturbance N/A N/A Natural System Modification N/A N/A N/A Very Invasive & other Problematic Species High Pervasive Extreme Pollution N/A N/A N/A Geological Events Slight Pervasive Low Climate Change & Severe Weather Pervasive Serious High **Overall Calculated Threat Impact:** High

Habitat Research Needs/Conservation Actions:


- 1. Support CPRA, CWPPRA, LCA, LDNR, USACE, and other partner efforts for shoreline stabilization and habitat restoration.
- 2. Work with LCA, CPRA, USACE, CWPPRA, and other groups to support coastal restoration projects, specifically targeting important bird nesting areas and SGCN.
- 3. Work with USACE and state agencies to ensure water control structures provide the maximum benefit to Salt Marsh.
- 4. Continue efforts to control invasive species, particularly Nutria and Feral Hogs, in Salt Marsh.

m. Sandbar

Rarity Rank: S2/G4 Synonyms: River Sandbar Ecological Systems: None

General Description:

A Sandbar is a sand/gravel deposit in or adjacent to permanently flowing freshwater contained within a natural channel. Sandbars are composed of coarse to fine-grained alluvial deposits. The community structure is dependent on the mix and stability of substrate, severity and depth of flooding, and permanence of the particular site. The hydrologic regime ranges from intermittently exposed to intermittently flooded. If present, vegetation is dominated by sparse to dense growth of herbaceous plants, with woody plants such as willows (*Salix* spp.) becoming established when Sandbars are not scoured and re-worked. Due to the early successional nature of Sandbars, they can be invaded by invasive plant species (NatureServe 2015). Sandbars are critical nesting areas for the federally-listed endangered Interior Least Tern (*Sternulla antillarum athalassos*), as well as for many riverine turtles.





Sandbar: Characteristic Plants	
Roughfruit Amaranth	Amaranthus tuberculatus
Valley Redstem	Ammannia coccinea
Winged Pigweed	Cycloloma atriplicifolium
Chufa	Cyperus esculentus
Bearded Flat Sedge	Cyperus squarrosus
Tropical Flat Sedge	Cyperus surinamensis
Teal Grass	Eragrostis hypnoides
Vahl's Fimbry	Fimbristylis vahlii
Camphor Daisy	Heterotheca subaxillaris
Amazon Sprangletop	Leptochloa panicoides
Water Pimpernel	Lindernia dubia
Amberique Bean	Strophostyles helvula

Sandbars occur primarily along the following major rivers: Mississippi, Red, Pearl, Sabine, and Ouachita. Sandbar habitat within the Mississippi River has shown a general decline over the past 50 years. The U.S. Army Corps of Engineers reported a 33% decrease in Sandbar habitat in the lower Mississippi River between Memphis, Tennessee and Baton Rouge, Louisiana from 1948 to 1994 (U.S. Fish and Wildlife Service 2015).



Sandbar SGCN (21)	
Non-crustacean Arthropods (3)	
White Sand Tiger Beetle	Ellipsoptera wapleri
Sandbar Tiger Beetle	Ellipsoptera blanda
Comanche Harvester Ant	Pogonomyrmex comanche
Reptiles (7)	
Alligator Snapping Turtle	Macrochelys temminckii
Smooth Softshell	Apalone mutica
Ringed Map Turtle	Graptemys oculifera
Ouachita Map Turtle	Graptemys ouachitensis
Sabine Map Turtle	Graptemys sabinensis
Pearl River Map Turtle	Graptemys pearlensis
Six-lined Racerunner	Aspidoscelis sexlineata
Birds (7)	<u> </u>
Piping Plover	Charadrius melodus
Marbled Godwit	Limosa fedoa
Dunlin	Calidris alpina
Short-billed Dowitcher	Limnodromus griseus
Gull-billed Tern	Gelochelidon nilotica
Interior Least Tern	Sternula antillarum athalassos
Black Skimmer	Rynchops niger
Plants (4)	
Bindweed Heliotrope	Heliotropium convolvulaceum
Downy Prairie-clover	Dalea lanata
Dwarf Bulrush	Lipocarpha micrantha
Square-stem Monkeyflower	Mimulus ringens

Sandbars are subject to frequent human intrusion resulting in disturbance and trampling. Large rivers are engineered waterways, and operation of locks and dams as well as levees interrupt the natural development and maintenance of Sandbars. Invasive plants and animals threaten this habitat as well, with Feral Hogs being of particular concern.

Sandbar Threats Assessment:			
1st Level Threat	Scope	Severity	Impact
Residential/Commercial Development	N/A	N/A	N/A
Agriculture/Aquaculture	Small	Slight	Low
Energy Production & Mining	N/A	N/A	N/A
Transportation & Service Corridors	N/A	N/A	N/A
Biological Resource Use	N/A	N/A	N/A
Human Intrusion/Disturbance	Large	Moderate	Medium
Natural System Modification	Pervasive	Extreme	Very High
Invasive & other Problematic Species	Pervasive	Moderate	Medium
Pollution	Pervasive	Slight	Low
Geological Events	N/A	N/A	N/A
Climate Change & Severe Weather	N/A	N/A	N/A
Overall Calculated Threat Impact: Medium			

Habitat Research Needs/Conservation Actions:

- 1. Determine ownership/management authority for Sandbars in Louisiana rivers.
- 2. Work with USACE to develop a Memorandum Of Understanding (MOU) regarding Sandbar management.
- 3. Work with landowners to develop limits on ORV use of this habitat and to protect Sandbars from negative impacts of cattle.
- 4. Support and commission a study into the need and economic impact of existing dams on Louisiana rivers.
- 5. Remove low-impact (unnecessary) structures, particularly on the Red and Ouachita Rivers, to restore natural flow of these rivers.
- 6. Implement control of invasive species on Sandbars.

n. Sandstone Glade/Barren

Rarity Rank: S1S2/G1G2

Synonyms: Catahoula Barren, Sandstone Outcrop

Ecological Systems: CES203.364 West Gulf Coastal Plain Catahoula Barrens

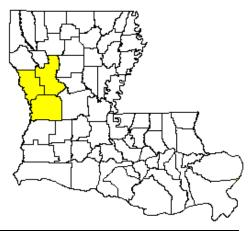
General Description:

A glade is an open area in an otherwise wooded landscape that exists due to the presence of rock at or near the surface. Sandstone Glades are associated with the Catahoula Formation, which extends as a belt across central Louisiana. Sandstone Glades are embedded in Western Upland Longleaf Pine Woodlands. Soil depth apparently determines development of vegetation. Many glades have portions where rock is at the surface, appearing pavement-like, and areas with very shallow soil. Pavement and shallow soil areas are very resistant to woody encroachment. However, deeper soils support larger grasses and herbaceous plants, as well as trees such as Longleaf Pine. Being embedded in Western Upland Longleaf Pine Woodland, Sandstone Glades would have burned at the same frequency, every one to three years. With deeper-soil glades, fire is essential to maintain open conditions and to prevent establishment of brush thickets. Well-burned glades with relatively deep soil appear prairie-like.



Sandstone Glade/Barren: Characteristic Plants		
Nuttall's Rayless Goldenrod	Bigelowia nuttallii	
Silver Dwarf Morning-Glory	Evolvulus sericeus	
Slender Bluestem	Schizachyrium tenerum	
Texas Sunnybell	Schoenolirion wrightii	
Sand Spikemoss	Selaginella arenicola ssp. riddellii	
Rock Pink	Talinum parviflorum	
Tree Huckleberry	Vaccinium arboreum	

Sandstone Glades are thought to have occupied less than 2,000 acres in pre-settlement times with an estimated 50-75% remaining today (Smith 1993). Most known occurrences are on the Kisatchie District of KNF in southern Natchitoches Parish. There are a number of Sandstone Glades on private lands in Sabine Parish.



Sandstone Glade Barren SGCN (18)	
Non-crustacean Arthropods (4)	
Texas Brown Tarantula	Aphonopelma hentzi
American Bumble Bee	Bombus pensylvanicus
Cobweb Skipper	Hesperia metea
Monarch	Danaus plexippus
Amphibians (1)	
Southern Red-backed Salamander	Plethodon serratus
Reptiles (5)	
Western Slender Glass Lizard	Ophisaurus attenuatus attenuatus
Coal Skink	Plestiodon anthracinus
Eastern Hog-nosed Snake	Heterodon platirhinos
Timber Rattlesnake	Crotalus horridus
Six-lined Racerunner	Aspidoscelis sexlineata
Birds (4)	
Northern Bobwhite	Colinus virginianus

Greater Roadrunner	Geococcyx californianus
Chuck-will's-widow	Antrostomus carolinensis
Field Sparrow	Spizella pusilla
Plants (4)	
Hairy Lipfern	Cheilanthes lanosa
Sand Spikemoss	Selaginella arenicola ssp. riddellii
Small-flower Flameflower	Phemeranthus parviflorus
Texas Sunnybell	Schoenolirion wrightii

This habitat is threatened by disturbance and resulting soil erosion. Glades with deeper soil are fire-dependent and are degraded by woody encroachment without adequate fire.

Sandstone Glade/Barren Threats Assessment:			
1st Level Threat	Scope	Severity	Impact
Residential/Commercial Development	N/A	N/A	N/A
Agriculture/Aquaculture	Restricted	Serious	Medium
Energy Production & Mining	Small	Slight	Low
Transportation & Service Corridors	N/A	N/A	N/A
Biological Resource Use	Small	Moderate	Low
Human Intrusion/Disturbance	Restricted	Slight	Low
Natural System Modification	Restricted	Moderate	Low
Invasive & other Problematic Species	Restricted	Moderate	Low
Pollution	N/A	N/A	N/A
Geological Events	N/A	N/A	N/A
Climate Change & Severe Weather	N/A	N/A	N/A
Overall Calculated Threat Impact: Low			

Habitat Research Needs/Conservation Actions:

- 1. Continue surveys to determine the current extent and condition of this habitat type and support research on the community classification of Sandstone Glades.
- 2. Encourage and fund the use of prescribed fire and chemical and mechanical brush control as management tools.

o. Vegetated Pioneer Emerging Delta

Rarity Rank: S2/G3G4

Synonyms: Delta Flats, Emergent Islands

Ecological Systems: CES203.470 Mississippi Delta Fresh and Oligohaline Tidal Marsh

General Description:

Vegetated Pioneer Emerging Delta is a dynamic community forming primarily within the actively building delta region at the mouth of the Atchafalaya and Mississippi Rivers. Substrates contain a greater percentage of sand and less moisture than do marsh soils. The pioneer ridge vegetation is similar to the Sandbars and delta of the Mississippi River, whereas the pioneer marsh vegetation is similar to that of Freshwater Marsh. This community can be floristically diverse, containing many species also found on Sandbars. Rapid invasion by the invasive Torpedo Grass (*Panicum repens*) apparently reduces plant species richness, particularly on higher sandy deposits. The pioneer community is successional in nature and changes rapidly with time. The new delta community's ecological functions are similar in nature to marsh and mudflat systems.



Vegetated Pioneer Emerging Delta: Characteristic Plants	
Sprangletops	Leptochloa spp.
Arrow Leaf Duck Potato	Sagittaria latifolia
Delta Duck Potato	Sagittaria platyphylla
Delta Bulrush	Schoenoplectus deltarum

According to Smith (1993) there was an estimated 2,000 to 10,000 acres of Vegetated Pioneer Emerging Delta in pre-settlement times. An estimated 75-100% of this amount is present today. There are two areas of the Louisiana coast supporting this habitat: the actively forming Atchafalaya Delta and the current mouth of the Mississippi River. In the case of the former area, newly accreted delta land is incorporated into Atchafalaya Delta WMA. Pass-A-Loutre WMA near the mouth of the Mississippi River contains natural and constructed crevasses which promote the expansion of this habitat type.



Vegetated Pioneer Emerging Delta	SGCN (34)
Birds (31)	
Mottled Duck	Anas fulvigula
Northern Pintail	Anas acuta
Canvasback	Aythya valisineria
Redhead	Aythya americana
Lesser Scaup	Aythya affinis
Brown Pelican	Pelecanus occidentalis
Least Bittern	Ixobrychus exilis
Little Blue Heron	Egretta caerulea
Reddish Egret	Egretta rufescens
Glossy Ibis	Plegadis falcinellus
Roseate Spoonbill	Platalea ajaja
Bald Eagle	Haliaeetus leucocephalus
Clapper Rail	Rallus crepitans
Whooping Crane	Grus americana
Snowy Plover	Charadrius nivosus
Wilson's Plover	Charadrius wilsonia
Piping Plover	Charadrius melodus
Red Knot	Calidris canutus
Long-billed Curlew	Numenius americanus
Marbled Godwit	Limosa fedoa

Dunlin	Calidris alpina	
Short-billed Dowitcher	Limnodromus griseus	
Gull-billed Tern	Gelochelidon nilotica	
Caspian Tern	Hydroprogne caspia	
Common Tern	Sterna hirundo	
Forster's Tern	Sterna forsteri	
Royal Tern	Thalasseus maximus	
Sandwich Tern	Thalasseus sandvicensis	
Black Skimmer	Rynchops niger	
Nelson's Sparrow	Ammodramus nelsoni	
Seaside Sparrow	Ammodramus maritimus	
Mammals (1)		
West Indian Manatee	Trichechus manatus	
Plants (2)		
Dwarf Bulrush	Lipocarpha micrantha	
Square-stem Monkeyflower	Mimulus ringens	

The greatest threat to this habitat is invasive species, primarily Feral Hogs and Nutria which denude newly created delta habitat via rooting and wallowing behavior and direct herbivory, respectively.

Vegetated Pioneer Emerging Delta Threats Assessment:			
1st Level Threat	Scope	Severity	Impact
Residential/Commercial Development	N/A	N/A	N/A
Agriculture/Aquaculture	N/A	N/A	N/A
Energy Production & Mining	Small	Extreme	Low
Transportation & Service Corridors	Small	Extreme	Low
Biological Resource Use	N/A	N/A	N/A
Human Intrusion/Disturbance	Large	Moderate	Medium
Natural System Modification	N/A	N/A	N/A
Invasive & other Problematic Species	Large	Serious	High
Pollution	Pervasive	Slight	Low
Geological Events	N/A	N/A	N/A
Climate Change & Severe Weather	Pervasive	Slight	Low
Overall Calculated Threat Impact: Low			

Habitat Research Needs/Conservation Actions:

1. Identify and protect sensitive delta areas from disturbances, such as by boats or other motorized vehicles.

- 2. Work with USACE to develop better strategies for the placement of dredge materials as a restoration method for this habitat type and promote appropriate use of dredge spoil to develop new areas for bird nesting and stopover sites and to enhance aquatic species habitat.
- 3. Work with USACE and others to manage water control to create more high quality habitat and benefit existing delta habitat.
- 4. Work with LCA, CPRA, CWPPRA, USACE, and NRCS to incorporate management objectives for the protection and restoration of emerging delta habitat into future coastal restoration efforts.

p. West Gulf Coastal Plain Muck Bog

Rarity Ranks: G1/S1

Synonyms: Stream Valley Bog

Ecological System: CES203.194 West Gulf Coastal Plain Herbaceous Seep and Bog

General Description:

This habitat type is an herbaceous marsh that occupies the valleys of impeded streams embedded within the sandy uplands of the Sparta Formation. Substrates are high in organic matter (e.g., peat). In some examples, the vegetation appears to form a mat that floats above or rests on top of a layer of organic slurry. The vegetation mat is not thick and well developed, and cannot support the weight of a person, as is the case with coastal Freshwater Floating Marsh. The vegetation mat apparently floats during summer months, and is submersed during winter and spring.

Some West Gulf Coastal Plain Muck Bogs in Texas are very old, on the order of thousands of years (MacRoberts and MacRoberts 1998) and have several plant species not present in the Louisiana examples, notably Yellow Trumpet Pitcher Plant (*Sarracenia alata*) and Saw Grass (*Cladium mariscoides*). Louisiana's muck bogs are hypothesized to be younger than some of the muck bogs in the Post Oak Savanna of Texas. The formation of WGCP Muck Bogs seems similar in Louisiana as in Texas, however. Surrounding deep sandy soils efficiently capture and transmit precipitation as ground water, which converges on stream valleys. Small streams become impeded by Beaver, and constant saturation from seepage leads to peat accumulation.



The substrate of WGCP Muck Bogs in Texas is acidic, with a pH of 4.3-4.8 (MacRoberts and MacRoberts 1998), and Louisiana muck bogs are almost certainly acidic as well. Summer fires sweeping off of the adjacent Longleaf Pine uplands may have historically controlled woody plant growth and prevented conversion to a wooded habitat. Little is known about this habitat in Louisiana.

West Gulf Coastal Plain Muck Bog: Characteristic Plants		
Broomsedge	Andropogon virginicus	
Snot Plant	Brasenia schreberi	
Three-way Sedge	Dulichium arundinaceum	
Yellow Spike Sedge	Eleocharis flavescens	
Hairy Umbrella Sedge	Fuirena squarrosa	
Water Spider Orchid	Habenaria repens	
Virginia-willow	Itea virginica	
Bog Rush	Juncus trigonocarpus	
Southern Bog Clubmoss	Lycopodiella appressa	
Slender Beak Sedge	Rhynchospora gracilenta	
Long-beak Beak Sedge	Rhynchospora scirpoides	
Poison Sumac	Toxicodendron vernix	
Zigzag Bladderwort	Utricularia subulata	
Bog Yellow-eyed-grass	Xyris difformis var. difformis	
Iris-leaf Yellow-eyed-grass	Xyris laxifolia var. iridifolia	

Current Extent and Status:

This habitat is only known in Louisiana from the xeric sandy Upland Longleaf Pine Woodlands on the Sparta Formation in Bienville Parish.



West Gulf Coastal Plain Muck Bog SGCN (12)		
Non-crustacean Arthropods (6)		
Arogos Skipper	Atrytone arogos	
Little Metalmark	Calephelis virginiensis	
Georgia Satyr	Neonympha areolatus	
Pitcher Plant Spiketail	Cordulegaster sarracenia	
Texas Emerald	Somatochlora margarita	
Monarch	Danaus plexippus	
	•	
Birds (5)		
American Woodcock	Scolopax minor	
Sedge Wren	Cistothorus platensis	
Grasshopper Sparrow	Ammodramus savannarum	
Henslow's Sparrow	Ammodramus henslowii	
Le Conte's Sparrow	Ammodramus leconteii	
Plants (1)		
Threeway Sedge	Dulichium arundinaceum	

At this point little is known about this habitat in Louisiana and this lack of knowledge is itself a threat. Despite this overall lack of knowledge, inadequate fire and invasive plants and animals appear to pose the greatest threat to this habitat.

West Gulf Coastal Plain Muck Bog Threats Assessment:			
1st Level Threat	Scope	Severity	Impact
Residential/Commercial Development	N/A	N/A	N/A
Agriculture/Aquaculture	N/A	N/A	N/A
Energy Production & Mining	N/A	N/A	N/A
Transportation & Service Corridors	Small	Moderate	Low
Biological Resource Use	N/A	N/A	N/A
Human Intrusion/Disturbance	Small	Serious	Low
Natural System Modification	Pervasive	Moderate	Medium
Invasive & other Problematic Species	Large	Moderate	Medium
Pollution	Large	Slight	Low
Geological Events	N/A	N/A	N/A
Climate Change & Severe Weather	N/A	N/A	N/A
Overall Calculated Threat Impact: Low			

Habitat Research Needs/Conservation Actions:

1. Conduct basic botanical and zoological studies, including analyses of substrate and characterization of the floating mat.

- 2. Address questions regarding development, peat age, and buoyancy of floating mats in this habitat.
- 3. Document new occurrences of this habitat.
- 4. Promote fire in this habitat since the floating mat is submersed during the dormant season, summer or fall burning is necessary.

q. Western Hillside Seepage Bog


Rarity Rank: S1/G2G3

Synonyms: Pitcher Plant Bog, Herbaceous Bog, Bog, Hillside Seep, Hillside Bog *Ecological Systems:* CES203.194 West Gulf Coastal Plain Herbaceous Seepage Bog

General Description:

Hillside Seepage Bogs are open, mostly treeless, herb-dominated natural wetlands of hilly, sandy uplands historically dominated by Longleaf Pine (Pinus palustris). This community can be found in the EGCP and WGCP in Louisiana. In the WGCP, these bogs occur on the Pleistocene high and intermediate terraces and on Tertiary uplands (Catahoula, Fleming, and Sparta formations). They occur commonly on mid- to lower slopes, on saturated, strongly acidic (pH ca. 4.5 - 5.5) and nutrient-poor substrates of fine sandy loams or loamy fine sands with relatively high organic matter content (Smith 1996). Soil series names have generally not been assigned to bogs due to the naturally very limited acreage in the state (Smith 1996). These bogs are generally persistently wet from seepage and are variable in size being most often less than one acre, but rarely exceeding 10 acres. WGCP bogs are underlain by an impervious clay or sandstone layer that, when conditions are right, causes groundwater to constantly seep to the soil surface. The herbaceous ground cover is dense, continuous and floristically rich. It is dominated by sedges, grasses and grass-like plants, and many kinds of unusual forbs, including Yellow Trumpet Pitcher Plants (Sarracenia alata) and a variety of orchid species. Many species are restricted to this habitat and closely allied Longleaf Pine Flatwoods Savanna. Patches of shrubs are often present within bogs and can become more prevalent, possibly degrading the habitat, if fire is excluded from the system. This is due to the fact that hillside bogs are embedded in what are now, or historically were, Longleaf Pine Woodlands, which are fire-driven systems. These bogs therefore evolved with frequent growing-season fire events. Among other things, frequent fire deters invasion by shrubs and trees and stimulates growth, flowering and seed production by indigenous bog herbs (Barker 1980).

The degree to which a bog remains wet throughout the year depends on the size of the watershed, the soil infiltration rate upslope, the rate of saturated flow in the soil, the topographic position of the bog, the bog's water storage capacity, and the rate of water leaving the bog from evapo-transpiration and through surface and sub-surface flow. In general, the greater the infiltration rate of the watershed soils and the water holding capacity of bog soils, the smaller the recharge area needed to maintain seepage throughout dry periods of the year. Therefore, bogs are extremely sensitive to surrounding land management activities and are easily degraded or destroyed by activities that alter natural hydrologic regimes.



Western Hillside Seepage Bog: Characteristic Plants		
Red Milkweed	Asclepias rubra	
Grass Pink	Calopogon tuberosus	
Toothache Grass	Ctenium aromaticum	
Bog Rush	Juncus trigonocarpus	
Savanna Meadow Beauty	Rhexia alifanus	
Fringed Meadow Beauty	Rhexia petiolata	
Featherbristle Beak Sedge	Rhynchospora oligantha	
Plumed Beak Sedge	Rhynchospora plumosa	
White-top Sedge	Rhynchospora latifolia	
Yellow Trumpet Pitcher Plant	Sarracenia alata	
Nut Sedges	Scleria spp.	
Coastal Plain Yellow-eyed-grass	Xyris ambigua	
Harper's Yellow-eyed-grass	Xyris scabrifolia	
Kral's Yellow-eyed grass	Xyris stricta var. obscura	

This is a small-scale habitat, historically thought to have occupied less than 2,000 acres, with an estimated 50-75% remaining today. In the WGCP, Hillside Seepage Bogs are found from Calcasieu north to Natchitoches and Winn Parishes. Most known occurrences are in Vernon and Natchitoches Parishes on KNF and Ft. Polk Military Reservation and WMA. There are possibly many more unknown bogs in these parishes and Beauregard Parish. Beauregard Parish has received relatively little biological inventory.



Western Hillside Seepage Bog SGC	N (27)	
Non-crustacean Arthropods (4)		
Pitcher Plant Spiketail	Cordulegaster sarracenia	
Texas Emerald	Somatochlora margarita	
Georgia Satyr	Neonympha areolatus	
Monarch	Danaus plexippus	
Amphibians (2)		
Small-mouthed Salamander	Ambystoma texanum	
Spotted Dusky Salamander	Desmognathus conanti	
Birds (6)		
Yellow Rail	Coturnicops noveboracensis	
Sedge Wren	Cistothorus platensis	
Field Sparrow	Spizella pusilla	
Grasshopper Sparrow	Ammodramus savannarum	
Henslow's Sparrow	Ammodramus henslowii	
Le Conte's Sparrow	Ammodramus leconteii	
Mammals (1)		
Long-tailed Weasel	Mustela frenata	
Plants (14)		
Bearded Grass-pink	Calopogon barbatus	
Black Snakeroot	Zigadenus densus	
Drummond's Yellow-eyed-grass	Xyris drummondii	
Harper's Yellow-eyed-grass	Xyris scabrifolia	
Large Beak Sedge	Rhynchospora macra	

Large-leaved Grass-of-Parnassus	Parnassia grandifolia
Large White Fringed Orchid	Platanthera blephariglottis var. conspicua
One-flowered Broomrape	Orobanche uniflora
Pineland Bogbutton	Lachnocaulon digynum
Red Milkweed	Asclepias rubra
Sabine Coneflower	Rudbeckia scabrifolia
Staghorn Clubmoss	Lycopodiella cernua var. cernua
Swamp Thistle	Cirsium muticum
Yellow Fringeless Orchid	Platanthera integra

Fire exclusion or inadequate fire, and invasive species (especially Feral Hogs) are the main threats to this habitat.

Western Hillside Seepage Bog Threats Assessment:			
1st Level Threat	Scope	Severity	Impact
Residential/Commercial Development	Small	Serious	Low
Agriculture/Aquaculture	Restricted	Serious	Medium
Energy Production & Mining	Small	Serious	Low
Transportation & Service Corridors	N/A	N/A	N/A
Biological Resource Use	Restricted	Moderate	Low
Human Intrusion/Disturbance	Restricted	Moderate	Low
Natural System Modification	Large	Serious	High
Invasive & other Problematic Species	Pervasive	Serious	High
Pollution	N/A	N/A	N/A
Geological Events	N/A	N/A	N/A
Climate Change & Severe Weather	Pervasive	Moderate	Medium
Overall Calculated Threat Impact: Medium			

Habitat Research Needs/Conservation Actions:

- 1. Continue surveys to determine the extent and condition of this habitat type.
- 2. Expand the number of data exchanges between LNHP and forest products companies to prevent damage of this habitat due to lack of awareness.
- 3. Work with staff of KNF and Ft. Polk to implement appropriate management, including optimal fire timing and frequency.
- 4. Encourage landowners to include this community type in prescribed burning plans, and discourage the placement of firebreaks around bogs.
- 5. Provide additional cost share funds for landowners to reduce or eliminate the costs associated with conducting prescribed burns on their property.

6. Include the presence of embedded Western Hillside Seepage Bogs as a criterion when scoring properties for LDWF PBIs.

7. Support control of Feral Hogs within and near this habitat type.

5. EPHEMERAL PONDS

Ephemeral ponds are isolated depressions that hold water seasonally. They capture rain water and, in some cases, receive laterally-flowing groundwater, but are not connected to streams or other water bodies. Ephemeral ponds occur in several ecoregions, in forest, savanna, and grassland landscapes, and can be open and herb-dominated or wooded. Each of these ephemeral pond types is in need of basic natural history study. Plant species characteristic of each pond type are listed below the general descriptions. SGCN are listed for all combined ephemeral pond types in a single table at the end of this section.

a. Flatwoods Pond (East and West Gulf Coastal Plain)

Rarity Ranks: East Gulf Coastal Plain Flatwoods Pond - S1


West Gulf Coastal Plain Flatwoods Pond - S2

Synonyms: none

Ecological Systems: CES203.547 West Gulf Coastal Plain Flatwoods Pond

General Description:

Flatwoods ponds are embedded in Eastern and Western Longleaf Pine Flatwoods Savannas and are believed to occupy swales and depressions remaining from ancient Pleistocene stream channels. They are often linear in shape, although circular and elliptical ponds do occur. Where surrounding soils are coarser, wind deflation during historical droughts is a potential source of origin. Flatwoods Ponds may range from just a few inches deep relative to the surrounding landscape, to approximately 5 feet deep in larger ponds. Generally treeless, these ponds are vegetated by a variety of obligate and facultative wetland herbaceous species, mainly tall sedges and grasses. Deep ponds are characterized by a variable mix of herbs. Trees, often appearing stunted, may be present in deeper, more frequently flooded, and therefore less fire-exposed ponds. The hydrologic regime of these ponds is characterized by a seasonally fluctuating water level-dry in summer and fall and flooded to various depths in winter and early spring. This water level fluctuation causes distinct vegetation zones with species sorting out according to their relative tolerance or competitive adaptations to flooding and saturated soil conditions. Flatwoods Ponds were historically maintained by frequent lightning generated fires that swept the Longleaf Pine Flatwoods Savannas every few years. Such fires burned into the ponds during the late spring/summer dry season, killing back encroaching shrubs and trees and rejuvenating the herbaceous ground cover. Flatwoods Ponds are important breeding habitat for many amphibians. including several SGCN.



EGCP Flatwoods Pond: Characteristic Plants		
Southern Waxy Sedge	Carex glaucescens	
White Titi	Cyrilla racemiflora	
Myrtle Holly	Ilex myrtifolia	
Fetterbush	Lyonia lucida	
Swamp Blackgum	Nyssa biflora	

WGCP Flatwoods Pond: Characteristic Plants		
Longleaf Three-Awn	Aristida palustris	
Mayhaw	Crataegus opaca	
Swamp Blackgum	Nyssa biflora	
White-top Sedge	Rhynchospora latifolia	
Baldwin's Nut Sedge	Scleria baldwinii	
American Snowbell	Styrax americanus	
Iris-leaf Yellow-eyed-grass	Xyris laxifolia var. iridifolia	
Pineland Yellow-eyed-grass	Xyris stricta var. stricta	

Smith (1993) estimated Flatwoods Ponds to have occupied 2,000 to 10,000 acres historically, and that 10 to 25% of the original extent remains today. It is not clear if Smith's estimate is for all Flatwoods Ponds or just those in the WGCP.

EGCP Current Extent:



WGCP Current Extent:



Threats Affecting Habitat:

Flatwoods Ponds in both the EGCP and WGCP are threatened by various sources of disturbance. The most impactful threats to both are inadequate fire and invasive plants and animals.

EGCP Flatwoods Pond Threats Assessment:				
1st Level Threat	Scope	Severity	Impact	
Residential/Commercial Development	Restricted	Serious	Medium	
Agriculture/Aquaculture	Large	Moderate	Medium	
Energy Production & Mining	Restricted	Moderate	Low	
Transportation & Service Corridors	Small	Moderate	Low	
Biological Resource Use	Small	Moderate	Low	
Human Intrusion/Disturbance	Restricted	Slight	Low	
Natural System Modification	Large	Moderate	Medium	
Invasive & other Problematic Species	Pervasive	Serious	High	
Pollution	Restricted	Moderate	Low	
Geological Events	N/A	N/A	N/A	
Climate Change & Severe Weather	Pervasive	Slight	Low	
Overall Calculated Threat Impact: High				

WGCP Flatwoods Pond Threats Assessment:				
1st Level Threat	Scope	Severity	Impact	
Residential/Commercial Development	Small	Serious	Low	
Agriculture/Aquaculture	Pervasive	Serious	High	
Energy Production & Mining	Small	Moderate	Low	
Transportation & Service Corridors	Small	Moderate	Low	
Biological Resource Use	Restricted	Moderate	Low	
Human Intrusion/Disturbance	Small	Slight	Low	
Natural System Modification	Large	Moderate	Medium	
Invasive & other Problematic Species	Pervasive	Serious	High	
Pollution	Restricted	Moderate	Low	
Geological Events	N/A	N/A	N/A	
Climate Change & Severe Weather	Pervasive	Slight	Low	
Overall Calculated Threat Impact: High				

Habitat Research Needs/Conservation Actions:

- 1. Continue surveys to determine the extent and condition of this habitat type in both the EGCP and WGCP.
- 2. Conduct research to determine whether EGCP Flatwoods Ponds were historically wooded or
- 3. Support restoration of Flatwoods Ponds that have been converted to Bayhead Swamp by mechanical or hand clearing of woody vegetation and restoration of natural fire regimes.
- 4. Implement a cost-share program to partially offset costs to restore Flatwoods Ponds.
- 5. Provide education to landowners and managers about Flatwoods Ponds and discourage placement of fire lines around Flatwoods Ponds and modification of pond basins.
- 6. Include the presence of embedded Flatwoods Ponds as a criterion when scoring properties for the LDWF PBIs.

b. Prairie Pothole *Rarity Rank:* S1

Synonyms: Buffalo Wallow *Ecological Systems:* none

General Description:

This ephemeral pond type occurs on the Coastal Prairie landscape in southwest Louisiana. Prairie Potholes are small (often < 1 acre) and circular, elliptical, or sinuous when occupying relict drainage channels winding through a prairie. Prairie Potholes can be well-defined and distinct from the surrounding prairie, or more subtle. Hypotheses for the origin of Prairie Potholes include wind deflation during historical periods of harsh drought, wallowing out by animals such as American Bison (*Bos bison*), and fluvial processes. Pothole depth apparently determines vegetation composition, but detailed studies of how vegetation relates to elevation, soils, and hydrology are lacking. Some Prairie Potholes support Freshwater Marsh vegetation, with the grass Maidencane (*Panicum hemitomon*) dominating, while others are rich in sedges and rushes.



Prairie Pothole: Characteristic Plant	S
Small-Fruited Spike Sedge	Eleocharis microcarpa
Square-Stem Spike Sedge	Eleocharis quadrangulata
Conecup Spike Sedge	Eleocharis tuberculosa
Jointed Rush	Juncus nodatus
Cutleaf Watermilfoil	Myriophyllum pinnatum
Maidencane	Panicum hemitomon
Pickerel Weed	Pontederia cordata
Mermaid Weeds	Proserpinaca palustris and P. pectinata
Clustered Beak Sedge	Rhynchospora glomerata
Tall Horned Beak Sedge	Rhynchospora macrostachya
Pineland Beak Sedge	Rhynchospora perplexa

Current Extent:

Nearly all of the historical Coastal Prairie has been land-leveled and plowed. Prairie Potholes are very rare on today's landscape, occurring on Coastal Prairie remnants in the rangelands of Calcasieu and Cameron Parishes.



Threats Affecting Habitat:

Prairie Potholes are threatened by disturbance from several human sources, as well as by invasive species, most notably Feral Hogs.

Prairie Pothole Threats Assessment: 1st Level Threat Scope Severity **Impact** Residential/Commercial Development N/A N/A N/A Agriculture/Aquaculture Pervasive Moderate Medium Energy Production & Mining Restricted Serious Medium Transportation & Service Corridors Restricted Moderate Low Biological Resource Use N/A N/A N/A Human Intrusion/Disturbance Restricted Moderate Low Natural System Modification Small Slight Low Invasive & other Problematic Species Pervasive Moderate Medium Pollution Pervasive Slight Low N/A Geological Events N/A N/A Pervasive Climate Change & Severe Weather Slight Low **Overall Calculated Threat Impact:** Medium

- 1. Conduct studies documenting vegetation composition and structure, relating vegetation to environmental variables.
- 2. Conduct zoological inventories of this habitat type.
- 3. Continue working cooperatively with private ranches to implement stewardship on Coastal Prairie rangelands, especially prescribed fire.

c. Sparta Sand Pond

Rarity Rank: S1 Synonyms: none

Ecological Systems: none

General Description:

Sand ponds are extremely rare in Louisiana, with only a few known records on the Sparta Formation in Bienville Parish. Sparta Sand Ponds may be ancient inter-dune depressions which formed in dry shifting sands during historical dry climate intervals. Known examples are mostly wooded, but it is possible this is an artifact of fire exclusion. Black-fruited Spike Sedge is a sand pond specialist, and its presence at one Louisiana sand pond is strong evidence that it is a natural feature.



Sparta Sand Pond: Characteristic Plants			
Black-fruited Spike Sedge	Eleocharis melanocarpa		
Creeping Rush	Juncus repens		
Swamp Blackgum	Nyssa biflora		
Warty Panicum	Panicum verrucosum		
Maryland Meadowbeauty	Rhexia mariana		
Laurel Oak	Quercus laurifolia		
Iris-leaf Yellow-eyed-grass	Xyris laxifolia var. iridifolia		

Current Extent and Status:

Sand Ponds are common on sandy formations in Texas, but very rare in Louisiana, where it is restricted to the Sparta Formation. All known occurrences are on industrial forest lands.



Threats Affecting Habitat:

Sparta Sand Ponds are apparently naturally rare in Louisiana. Main threats come from adjacent land uses, and include fire exclusion and woody encroachment on pond margins by planted or volunteering pines. This encroachment likely would have been prevented by frequent fires burning into the edges of Sparta Sand Ponds from adjacent Upland Longleaf Pine Woodland.

Sparta Sand Pond Threats Assessment:				
1st Level Threat	Scope	Severity	Impact	
Residential/Commercial Development	Restricted	Moderate	Low	
Agriculture/Aquaculture	Large	Moderate	Medium	
Energy Production & Mining	Small	Serious	Low	
Transportation & Service Corridors	Small	Moderate	Low	
Biological Resource Use	Small	Moderate	Low	
Human Intrusion/Disturbance	N/A	N/A	N/A	
Natural System Modification	Large	Moderate	Medium	
Invasive & other Problematic Species	Pervasive	Serious	High	
Pollution	Restricted	Slight	Low	
Geological Events	N/A	N/A	N/A	
Climate Change & Severe Weather	Pervasive	Slight	Low	
Overall Calculated Threat Impact: Medium				

- 1. Continue surveys to determine the extent and condition of this habitat type.
- 2. Encourage stewardship of sand ponds; beneficial management practices include mechanical or hand removal of woody vegetation on pond margins (especially pines, whose needles acidify the water), and prescribed burning, allowing fires to burn into drawn-down pond edges.

d. Macon Ridge Green Ash Pond

Rarity Rank: S1/G2?

Synonyms: Spicewood Pond, Spicewood Brake

Ecological Systems: CES203.196 Mississippi River High Floodplain (Bottomland) Forest

General Description:

This wooded ephemeral pond type is restricted to Macon Ridge in northeast Louisiana. Macon Ridge Green Ash Ponds are embedded in what was historically Hardwood Flatwoods, and possibly in Mixed Hardwood-Loblolly Pine Forest on higher elevations. On today's landscape, they are often surrounded by agricultural fields. On General Land Office survey records, Macon Ridge Green Ash Ponds are sometimes referred to as spicewood ponds or spicewood brakes, a possible reference to the aromatic shrub Pondberry (*Lindera melissifolia*), which is federally listed as endangered.



220

Macon Ridge Green Ash Pond: Characteristic Plants Cypress-knee Sedge Carex decomposita Water Hickory Carya aquatica Persimmon Diospyros virginiana Green Ash Fraxinus pennsylvanica Swamp Cottonwood Populus heterophylla Overcup Oak Quercus lyrata Willow Oak Quercus phellos Black Willow Salix nigra

Current Extent and Status:

Macon Ridge Green Ash Ponds were apparently abundant in pre-settlement times. Many have been lost to agriculture. Faint outlines of ponds in cultivated fields are sometimes evident on aerial imagery. Many ponds were also spared apparently because they were too wet to farm, and are now embedded in agricultural fields.



Threats Affecting Habitat:

Macon Ridge Green Ash Ponds are threatened by invasive species, basin alteration and disturbance, and input of agricultural chemicals from adjacent fields.

Macon Ridge Green Ash Pond Threats Assessment:			
1st Level Threat	Scope	Severity	Impact
Residential/Commercial Development	Small	Slight	Low
Agriculture/Aquaculture	Restricted	Slight	Low
Energy Production & Mining	Small	Moderate	Low
Transportation & Service Corridors	N/A	N/A	N/A
Biological Resource Use	Restricted	Moderate	Low
Human Intrusion/Disturbance	Restricted	Slight	Low
Natural System Modification	Restricted	Serious	Medium
Invasive & other Problematic Species	Pervasive	Serious	High
Pollution	Large	Slight	Low
Geological Events	N/A	N/A	N/A
Climate Change & Severe Weather	Pervasive	Slight	Low
Overall Calculated Threat Impact: Medium			

- 1. Continue surveys to determine the extent and condition of this habitat type.
- 2. Conduct zoological inventories for this habitat.
- 3. Develop BMPs for this habitat type, such as the use of grassland buffers to filter and reduce agricultural pollutants entering ponds.
- 4. Work with NRCS to develop conservation initiatives for this ephemeral pond type.

Ephemeral Pond (all types) SGCN (38)	
Crustaceans (11)	
Javelin Crawfish	Procambarus jaculus
Flatnose Crawfish	Procambarus planirostris
Vernal Crawfish	Procambarus viaeviridis
Twin Crawfish	Procambarus geminus
Gulf Crawfish	Procambarus shermani
Flatwoods Digger	Fallicambarus oryktes
Pine Hills Digger	Fallicambarus dissitus
Old Prairie Digger	Fallicambarus macneesei
Sabine Fencing Crawfish	Faxonella beyeri
Ouachita Fencing Crawfish	Faxonella creaseri
Caddo Chimney Crawfish	Procambarus machardyi
Non-crustacean Arthropods (1)	
Creole Pearly-eye	Lethe creola
Birds (1)	
Whooping Crane	Grus americana
Amphibians (11)	
Eastern Tiger Salamander	Ambystoma tigrinum tigrinum
Four-toed Salamander	Hemidactylium scutatum
Ornate Chorus Frog	Pseudacris ornata
Strecker's Chorus Frog	Pseudacris streckeri
Eastern Spadefoot	Scaphiopus holbrookii
Hurter's Spadefoot	Scaphiopus hurterii
Dusky Gopher Frog	Lithobates sevosus
Southern Crawfish Frog	Lithobates areolatus areolatus
Small-mouthed Salamander	Ambystoma texanum
Southern Toad	Anaxyrus terrestris
Gray Treefrog	Hyla versicolor
Reptiles (3)	
Western Chicken Turtle	Deirochelys reticularia miaria
Eastern Ribbonsnake	Thamnophis saurita
Southern Painted Turtle	Chrysemys dorsalis
Plants (11)	
Black-fruited Spike Sedge	Eleocharis melanocarpa
Coastal Plain Lobelia	Lobelia flaccidifolia
Cypress-knee Sedge	Carex decomposita

Dwarf Burhead	Echinodorus tenellus
Myrtle Holly	Ilex myrtifolia
Pineland Yellow-eyed-grass	Xyris stricta var. stricta
Pondberry	Lindera melissifolia
Sarvis Holly	Ilex amelanchier
Small's Yellow-eyed-grass	Xyris smalliana
Tracy's Beak Sedge	Rhynchospora tracyi
Water-purslane	Didiplis diandra

6. LENTIC WATER BODIES

a. Lakes and Reservoirs

Rarity Rank: S3S4
Synonyms: none

Ecological Systems: none

General Description:

Lakes are larger and usually deeper than ponds, but no strict size or depth criteria exist for designating a particular water body as a lake. Natural lakes in Louisiana include Oxbows and other floodplain lakes occupying abandoned river channels. Oxbow lakes form when a river meander is cut off and left as a free-standing water body; as a result, Oxbows are typically U-shaped. Oxbows and other naturally occurring lakes provide valuable fish and wildlife habitat.

Reservoirs are man-made lakes created by impounding streams, and can be relatively small, or up to thousands of acres (e.g., Toledo Bend). The Red River Raft lakes (Lake Bistineau, Caddo Lake, and Cross Lake) were formed by damming of the Red River by the "Great Raft", a massive log jam that persisted for centuries. Following clearing of the Raft in the 19th century, water levels in these lakes fluctuated greatly until control structures were installed. Although reservoirs can and do provide habitat that is utilized by native species, including some SGCN, in some cases it would be desirable to remove impoundments and restore natural hydrology and habitat connectivity. Additionally, the impacts of proposed impoundments should be carefully investigated to avoid damage to natural hydrology and wildlife.



Current Extent and Status:

Lakes and reservoirs are common on the landscape. Natural lakes such as Oxbows are associated with floodplains of large to moderate-sized rivers. Reservoirs of varying sizes are distributed among all of Louisiana's ecoregions.

Lake and Reservoir SGCN (19)		
Mollusks (1)	•	
Fat Pocketbook	Potamilus capax	
Crustaceans (1)		
Teche Painted Crawfish	Orconectes hathawayi	
Inland Fishes (3)		
Gulf Pipefish	Syngnathus scovelli	
Paddlefish	Polyodon spathula	
American Eel	Anguilla rostrata	
Amphibians (2)		
Gulf Coast Waterdog	Necturus beyeri	
Red River Mudpuppy	Necturus louisianensis	
Reptiles (5)		
Alligator Snapping Turtle	Macrochelys temminckii	
Razor-backed Musk Turtle	Sternotherus carinatus	
Western Chicken Turtle	Deirochelys reticularia miaria	
Southern Painted Turtle	Chrysemys dorsalis	
Common Watersnake	Nerodia sipedon	
Birds (5)	<u>.</u>	
Wood Stork	Mycteria americana	
Little Blue Heron	Egretta caerulea	
Roseate Spoonbill	Platalea ajaja	
Osprey	Pandion haliaetus	
Bald Eagle	Haliaeetus leucocephalus	
Plants (2)		
Cypress-knee Sedge	Carex decomposita	
Water-purslane	Didiplis diandra	

Threats Affecting Habitat:

Lakes and Reservoirs are threatened by residential and commercial development, contamination by agricultural, municipal and industrial effluents, trash dumping, and invasive exotic species such as Giant Salvinia and Hydrilla.

Lakes and Reservoirs Threats Assessment:				
1st Level Threat	Scope	Severity	Impact	
Residential/Commercial				
Development	Large	Serious	High	
Agriculture/Aquaculture	N/A	N/A	N/A	
Energy Production & Mining	Restricted	Moderate	Low	
Transportation & Service Corridors	N/A	N/A	N/A	
Biological Resource Use	N/A	N/A	N/A	
Human Intrusion/Disturbance	Large	Moderate	Medium	
Natural System Modification	Restricted	Moderate	Low	
Invasive & other Problematic Species	Large	Serious	High	
Pollution	Large	Serious	High	
Geological Events	N/A	N/A	N/A	
Climate Change & Severe Weather	Small	Slight	Low	
Overall Calculated Threat Impact: Medium				

- 1. Work with partners to minimize human impacts, such as nutrient loading and other pollution, affecting lakes.
- 2. Provide education on the limnology, ecology, and wildlife value of all lake types to the public.
- 3. Provide education regarding the identification and benefits of native aquatic plants and discourage indiscriminant herbicide application and introduction of non-native carp.
- 4. Partner with LDEQ to promote practices such as requiring updated sewage systems in communities around lakes
- 5. Promote retention of riparian buffers, native vegetation mats, and submerged woody debris for fish and wildlife species.

b. Ponds

Rarity Rank: not ranked

Synonyms: none

Ecological Systems: none

General Description:

Ponds are very frequent on the Louisiana landscape. Most ponds are man-made, created by impounding streams or excavating earth. The typical recreational or farm pond is often relatively "sterile", being surrounded by anthropogenic habitats such as lawn or pasture. Beaver ponds are small natural ponds that can support open swamp vegetation and recruit freshwater Submersed Aquatic Vegetation (SAV). Such ponds can provide excellent habitat for both fish and wildlife, including SGCN, and may provide refugia during times of drought when associated streambeds are subject to drying. The origins of some ponds on the landscape are not known.



Current Extent and Status:

Farm and recreational ponds are scattered across the state probably in the thousands. Beaver ponds are generally common on the landscape, though age and degree of development vary greatly. Putatively natural ponds that originated from wind deflation or some other process are apparently rare in Louisiana, but knowledge is greatly lacking.

Pond SGCN (13)	
Non-crustacean Arthropods (1)	
Creole Pearly-eye	Lethe creola
Amphibians (4)	
Eastern Tiger Salamander	Ambystoma tigrinum tigrinum
Strecker's Chorus Frog	Pseudacris streckeri
Eastern Spadefoot	Scaphiopus holbrookii
Southern Crawfish Frog	Lithobates areolatus areolatus
Reptiles (3)	
Western Chicken Turtle	Deirochelys reticularia miaria
Southern Painted Turtle	Chrysemys dorsalis
Common Watersnake	Nerodia sipedon
Plants (5)	-
Canby's Bulrush	Schoenoplectus etuberculatus
Cypress-knee Sedge	Carex decomposita
Narrow-fruit Horned Beak Sedge	Rhynchospora inundata
Threeway Sedge	Dulichium arundinaceum
Water-purslane	Didiplis diandra

Threats Affecting Habitat:

Most threats affecting ponds are local in nature, and include modification of natural ponds (removal of Beavers, alteration of basin geometry, etc.) and disturbance and pollution from human sources. Invasive exotic species threaten ponds on a larger scale.

Ponds Threats Assessment:			
1st Level Threat	Scope	Severity	Impact
Residential/Commercial			
Development	N/A	N/A	N/A
Agriculture/Aquaculture	Restricted	Extreme	Medium
Energy Production & Mining	N/A	N/A	N/A
Transportation & Service Corridors	N/A	N/A	N/A
Biological Resource Use	N/A	N/A	N/A
Human Intrusion/Disturbance	Restricted	Moderate	Low
Natural System Modification	Restricted	Serious	Medium
Invasive & other Problematic Species	Large	Serious	High
Pollution	Restricted	Extreme	Medium

Geological Events	N/A	N/A	N/A	
Climate Change & Severe Weather	Small	Slight	Low	
Overall Calculated Threat Impact: Medium				

- 1. Conduct inventories and research to investigate and identify origins of putatively natural isolated ponds.
- 2. Conduct inventory and research on ponds of all origins to better understand SGCN use, and physical and biological characteristics.
- 3. Conduct biological inventories and ecological studies of Beaver ponds varying in age and degree of development.
- 4. Provide education on the existence and ecological importance of natural ponds to landowners and the general public.

7. SUBMERSED AQUATIC VEGETATION

Submersed Aquatic Vegetation (SAV) encompasses several associations of submersed aquatic vascular plants. These associations occupy different settings including marine, estuarine, coastal freshwater, and inland freshwater habitats. They are described separately. SGCN for all SAV types combined are presented at the end of this section.

a. Marine Seagrass Bed

Rarity Rank: S1

Synonyms: Temperate Grass Flat, Seagrass Bed, Tropical Marine Meadow, Turtlegrass

Bed

Ecological Systems: CES203.263 Northern Gulf of Mexico Seagrass Bed

General Description:

This natural community occurs in shallow, relatively clear offshore marine regions with unconsolidated substrate (sand, mud, shell, silt, organic matter). Most benthic "grasses" grow in waters with primarily sand bottoms. Wave action, currents, temperature, salinity, substrate characteristics, and light penetration (turbidity) determine species assemblage. Violent storms may drastically disrupt or alter community structure. Although these grass beds are a relatively small part of the ecosystem in coastal Louisiana, it is believed they play an extremely important role. The actual ecological value of these benthic grass communities is only vaguely understood and may be underestimated. They are extremely productive communities, often as productive as Salt Marsh. They are known to provide food for a number of animals and act as nursery areas and refugia for the young of many fishes and invertebrates. They support a diverse epiphytic biota, including algae, fungi, bacteria, protozoans, bryozoans, and hydrozoans, thus creating a unique environment that allows for the existence of some indigenous grassbed species. They supply detrital material and nutrients to the water, add oxygen via photosynthesis, and stabilize bottom sediments by increasing deposition of suspended particulate matter.

Marine Seagrass Bed: Characteristic Plants		
Manatee-grass	anatee-grass Cymodocea filiformis	
Shoal-grass	Halodule beaudettei	
Sea-grass	grass Halophila engelmannii	
Widgeon-grass	Ruppia maritima	
Turtle-grass	Thalassia testudinum	

Current Extent and Status:

This habitat is restricted to the Chandeleur Islands, where it is extensive in the clear shallows on the leeward side of the islands.

Threats Affecting Habitat:

While the relatively short-term overall calculated threat impact to Marine SAV is low, long-term survival depends on having adequate protection from the Chandeleur Islands, which have degraded in recent decades. Damage to seagrass beds by outboard motors may also threaten this community.

Marine SAV Threats Assessment:			
1st Level Threat	Scope	Severity	Impact
Residential/Commercial Development	N/A	N/A	N/A
Agriculture/Aquaculture	N/A	N/A	N/A
Energy Production & Mining	Restricted	Extreme	Medium
Transportation & Service Corridors	N/A	N/A	N/A
Biological Resource Use	N/A	N/A	N/A
Human Intrusion/Disturbance	Pervasive	Moderate	Medium
Natural System Modification	N/A	N/A	N/A
Invasive & other Problematic Species	N/A	N/A	N/A
Pollution	N/A	N/A	N/A
Geological Events	N/A	N/A	N/A
Climate Change & Severe Weather	Pervasive	Slight	Low
Overall Calculated Threat Impact: Lov	V		

- 1. Determine areal extent of, and map marine SAV at Chandeleur Islands.
- 2. Conduct inventory and monitoring to determine changes in condition and extent over time and to identify emerging threats.
- 3. Support incorporation of the Chandeleur Islands into the CPRA Coastal Master Plan; these islands are biologically valuable and should be a priority for protection.
- 4. Work with CPRA and other agencies to implement measures to nourish the Chandeleur Islands, such as augmenting sand supply.

b. Estuarine Submersed Aquatic Vegetation

Rarity Rank: S1S2; G3G5

Synonyms: none

Ecological Systems Classification: CES203.263 Northern Gulf of Mexico Seagrass Bed

CES203.511 Texas-Louisiana Fresh-Oligohaline

Subtidal Aquatic Vegetation

General Description:

These brackish water communities consist of submersed, rooted vascular plants growing in shallow, protected waters with low turbidity. Temperature, salinity (5-10 ppt), substrate, wave action, and light penetration are key factors in determining the composition of the flora and fauna of these beds. Substrate is predominantly sand/mud bottoms. Small scattered beds occur in relative abundance in brackish water ponds throughout coastal Louisiana. More extensive beds are found in the Lake Pontchartrain and Barataria Basins. Although a small component of the larger estuarine ecosystem, these beds play an important ecological role. The beds support a diverse invertebrate and epiphytic population and serve as nursery grounds and shelter for many species of fish and shellfish. Additionally, these beds are extremely productive and release detritus and nutrients to surrounding waters. These beds lack widespread distribution due to the general turbidity of most of the estuaries in Louisiana.



Estuarine Submersed Aquatic Vegetation: Characteristic Plants		
Eurasian Watermilfoil	Myriophyllum spicatum (exotic)	
Southern Naiad	Najas guadalupensis	
Widgeon-Grass	Ruppia maritima	
Eelgrass	Vallisneria americana	
Horned Pondweed	Zannichellia palustris	

Current Extent and Status:

Historical extent of this SAV type is unknown (Smith 1993). This SAV type occurs in waters subject to occasional salinity pulses in Lake Pontchartrain and several lakes in the Barataria Basin, such as Lake Salvador.

Threats Affecting Habitat:

This habitat faces some threat from various sources of human disturbance, including damage from outboard motors. Activities which increase the turbidity in the waters surrounding SAV beds threaten the viability of Estuarine SAV. Alteration to salinity levels due to marsh loss also threatens this habitat.

Estuarine SAV Threats Assessment:				
1st Level Threat	Scope	Severity	Impact	
Residential/Commercial Development	N/A	N/A	N/A	
Agriculture/Aquaculture	N/A	N/A	N/A	
Energy Production & Mining	Restricted	Extreme	Medium	
Transportation & Service Corridors	Restricted	Serious	Medium	
Biological Resource Use	N/A	N/A	N/A	
Human Intrusion/Disturbance	Restricted	Moderate	Low	
Natural System Modification	Restricted	Moderate	Low	
Invasive & other Problematic Species	N/A	N/A	N/A	
Pollution	Large	Slight	Low	
Geological Events	N/A	N/A	N/A	
Climate Change & Severe Weather	Pervasive	Slight	Low	
Overall Calculated Threat Impact: Low				

- 1. Continue surveys to determine the extent and condition of this habitat type; re-visit and evaluate existing occurrences in the LNHP database.
- 2. Protect this SAV type from damage resulting from boat traffic and development of oil and gas infrastructure.


c. River Delta Freshwater Submersed Aquatic Vegetation

Rarity Rank: S3S4 Synonyms: none

Ecological System: CES203.470 Mississippi Delta Fresh and Oligohaline Tidal Marsh

General Description:

Louisiana's two active deltas, the Mississippi and Atchafalaya Deltas, support extensive SAV beds in shallow water areas. Among the submersed species are also included some floating-leaved species (see table below). As sediments accumulate, this SAV type gives way to the Vegetated Pioneer Emerging Delta habitat. Salinities for this community typically range from 0-5 ppt.



River Delta Freshwater Submersed Vascular Vegetation: Characteristic Plants		
Water Star-grass	Heteranthera dubia	
Eurasian Water Milfoil	Myriophyllum spicatum (exotic)	
Southern Naiad	Najas guadalupensis	
Crisped Pondweed	Potamogeton crispus (exotic)	
Longleaf Pondweed	Potamogeton nodosus (floating-leaved aquatic)	
Sago Pondweed	Stuckenia pectinata	

Current Extent and Status:

River Delta SAV beds are associated with the Mississippi and Atchafalaya Deltas. This community can be found on Atchafalaya Delta and Pass-a-Loutre WMAs, as well as Delta NWR.

Threats Affecting Habitat:

This SAV type is threatened by disturbance associated with mineral extraction, canals, and utility corridors including damage from outboard motors. Invasive species pose some threat as well, particularly if native species are excluded. Possible increase in frequency and intensity of tropical storms associated with climate change may impact this habitat. Increased salinity due to altered hydrology, marsh loss, and SLR also threaten this community.

River Delta Freshwater SAV Threats Assessment:				
1st Level Threat	Scope	Severity	Impact	
Residential/Commercial Development	N/A	N/A	N/A	
Agriculture/Aquaculture	N/A	N/A	N/A	
Energy Production & Mining	Large	Slight	Low	
Transportation & Service Corridors	Large	Slight	Low	
Biological Resource Use	N/A	N/A	N/A	
Human Intrusion/Disturbance	N/A	N/A	N/A	
Natural System Modification	N/A	N/A	N/A	
Invasive & other Problematic Species	Pervasive	Slight	Low	
Pollution	N/A	N/A	N/A	
Geological Events	N/A	N/A	N/A	
Climate Change & Severe Weather	Pervasive	Moderate	Medium	
Overall Calculated Threat Impact: Low				

- 1. Conduct studies to determine the areal extent of this SAV type, and address basic ecological questions regarding its development and maintenance.
- 2. Reduce human disturbance of this habitat type on public and private lands.

d. Coastal Marsh and Bayou Freshwater Submersed Aquatic Vegetation

Rarity Ranks: S3S4 Synonyms: none

Ecological Systems Classification: CES203.467 Gulf Coast Chenier Plain Fresh and

Oligohaline Tidal Marsh

CES203.470 Mississippi Delta Fresh and Oligohaline

Tidal Marsh

General Description:

Ponds embedded within Freshwater Marsh and bayous and canals that traverse Freshwater Marsh can all have well-developed SAV beds. There is some species overlap in this type of SAV with SAV in estuarine waters, which are fresh or nearly so much of the time (0-5 ppt), and with Interior Freshwater SAV. Floating leaved aquatics such as Water-lilies (*Nymphaea* spp.) are also often conspicuous in Coastal Freshwater SAV.

Current Extent and Status:

This habitat occurs throughout the coastal Freshwater Marshes and interface of Cypress-Tupelo-Blackgum Swamps and Freshwater Marshes. This SAV type develops in natural and man-made water bodies. Exemplary occurrences of this habitat can be found in Lacassine Pool on Lacassine NWR, White Lake Wetlands Conservation Area, and Salvador WMA. Other public lands that support this community include Pass-a-Loutre, Atchafalaya Delta, and Lake Boeuf WMAs, and Delta NWR.

Coastal Marsh and Bayou Fresh Characteristic Plants	water Submersed Aquatic Vegetation:
Snot Plant	Brasenia schreberi (floating-leaved aquatic)
Fanwort	Cabomba caroliniana
Coontail	Ceratophyllum demersum
Hydrilla	Hydrilla verticillata (exotic)
Southern Naiad	Najas guadalupensis
American Lotus	Nelumbo lutea
Water-Lillies	Nymphaea elegans, mexicana, odorata (floating-leaved aquatics)
Small Pondweed	Potamogeton pusillus
Common Bladderwort	Utricularia macrorhiza
Purple Bladderwort	Utricularia purpurea
Eelgrass	Vallisneria americana

Threats Affecting Habitat:

Several human sources of disturbance, invasive exotic species, and possible effects of climate change, including possible increases in tropical storm frequency and intensity and SLR, potentially threaten this habitat.

Coastal Marsh and Bayou SAV Threats Assessment:				
1st Level Threat	Scope	Severity	Impact	
Residential/Commercial Development	N/A	N/A	N/A	
Agriculture/Aquaculture	N/A	N/A	N/A	
Energy Production & Mining	Restricted	Slight	Low	
Transportation & Service Corridors	Large	Slight	Low	
Biological Resource Use	N/A	N/A	N/A	
Human Intrusion/Disturbance	Large	Slight	Low	
Natural System Modification	Restricted	Moderate	Low	
Invasive & other Problematic Species	Large	Moderate	Medium	
Pollution	Large	Slight	Low	
Geological Events	N/A	N/A	N/A	
Climate Change & Severe Weather	Large	Moderate	Medium	
Overall Calculated Threat Impact: Low				

- 1. Continue biological inventory and research for this SAV type.
- 2. In impounded marshes, encourage water management regimes that benefit this SAV type and prevent invasion by emergent plant species and conversion to marsh.
- 3. Protect this SAV type from threats posed by boat traffic and development of oil and gas infrastructure.

e. Interior Freshwater Submersed Aquatic Vegetation

Rarity Ranks: S2S4 Synonyms: none

Ecological Systems Classification: none

General Description:

Freshwater SAV in interior Louisiana is highly variable, and can occupy swamp lakes (e.g., Oxbows), reservoirs (especially upper ends), sluggish bayous, Beaver ponds, and small farm ponds. The benefits of SAV include oxygenation of water, habitat structure for all forms of aquatic life (e.g., shade for fish), and a basis for aquatic food webs that benefits all wildlife associated with a particular SAV occurrence. The details of formal recognition of individual occurrences of this type of SAV have not been determined. For example, a small patch of Coontail in a farm pond does not provide the same quantity and quality of habitat as a floodplain lake supporting abundant SAV consisting of multiple species. Aquatic plants have good dispersal abilities, and can be quickly recruited in a water body lacking aquatic vegetation. Older, better developed, and species rich SAV beds containing native species are of particular interest for conservation and protection.

Interior Freshwater Submersed Aquatic Vegetation: Characteristic Plants		
Snot Plant	Brasenia schreberi (floating-leaved aquatic)	
Fanwort	Cabomba caroliniana	
Coontail	Ceratophyllum demersum	
Hydrilla	Hydrilla verticillata (exotic)	
American Lotus	Nelumbo lutea (floating-leaved aquatic)	
White Water-Lily	Nymphaea odorata (floating-leaved aquatic)	
Waterthread Pondweed	Potamogeton diversifolius (floating-leaved aquatic)	
Inflated Bladderwort	Utricularia inflata	

Current Extent and Status:

This habitat occurs statewide in a variety of water bodies. Areal extent, degree of development, and plant species richness vary widely.

Threats Affecting Habitat:

Interior Freshwater SAV is threatened in some cases by habitat instability, and by invasive plants. Climate change poses an additional threat, especially if there are reductions in precipitation.

Interior Freshwater SAV Threats Assessment:				
1st Level Threat	Scope	Severity	Impact	
Residential/Commercial Development	N/A	N/A	N/A	
Agriculture/Aquaculture	N/A	N/A	N/A	
Energy Production & Mining	N/A	N/A	N/A	
Transportation & Service Corridors	N/A	N/A	N/A	
Biological Resource Use	N/A	N/A	N/A	
Human Intrusion/Disturbance	N/A	N/A	N/A	
Natural System Modification	Small	Serious	Low	
Invasive & other Problematic Species	Large	Moderate	Medium	
Pollution	Restricted	Moderate	Low	
Geological Events	N/A	N/A	N/A	
Climate Change & Severe Weather	Pervasive	Slight	Low	
Overall Calculated Threat Impact: Low				

- 1. Continue surveys to document and describe exemplary occurrences of this SAV type.
- 2. Produce literature presenting information on the identification of aquatic plants and explaining the benefits of SAV.
- 3. Produce and distribute a poster series highlighting Interior Freshwater SAV habitat and associated native and exotic aquatic plants.
- 4. Continue to invest in cleaning stations at boat ramps to limit the spread of invasive exotic aquatic plants.

Submersed Aquatic Vegetation	(all types) SGCN (32)	
Mollusks (5)		
Bay Scallop	Argopecten irradians	
Sawtooth Penshell	Atrina serrata	
Half-Naked Penshell	Atrina seminuda	
Channeled Whelk	Busycotypus canaliculatus	
Lightning Whelk	Busycon sinistrum	
Inland Fish (1)		
Gulf Pipefish	Syngnathus scovelli	
Marine Fish (4)		
Dwarf Seahorse	Hippocampus zosterae	
Opossum Pipefish	Microphis brachyurus	
Chain Pipefish	Syngnathus louisianae	
Texas Pipefish	Syngnathus texanus	
Reptiles (5)		
Loggerhead Sea Turtle	Caretta caretta	
Green Sea Turtle	Chelonia mydas	
Hawksbill Sea Turtle	Eretmochelys imbricata	
Kemp's Ridley Sea Turtle	Lepidochelys kempii	
Leatherback Sea Turtle	Dermochelys coriacea	
Birds (5)		
Mottled Duck	Anas fulvigula	
Northern Pintail	Anas acuta	
Canvasback	Aythya valisineria	
Redhead	Aythya americana	
Lesser Scaup	Aythya affinis	
Mammals (1)		
West Indian Manatee	Trichechus manatus	
TO COL INCIANT PRODUCTION	тинения папания	
Plants (11)		
Marine SAV (4)		
Engelmann's Sea-grass	Halophila engelmannii	
Manatee-grass	Syringodium filiforme	
Shoal-grass	Halodule wrightii	
Turtle-grass	Thalassia testudinum	
Estuarine SAV (1)		

Claspingleaf Pondweed	Potamogeton perfoliatus	
Freshwater SAV (6)	-	
Blue Water-lily	Nymphaea elegans	
Loose-flowered Water-milfoil	Myriophyllum laxum	
Nuttall's Pondweed	Potamogeton epihydrus	
Slim Spikerush	Eleocharis elongata	
Water-purslane	Didiplis diandra	
Yellow Water-crowfoot	Ranunculus flabellaris	

8. SUBTERRANEAN HABITAT


a. Cave

Rarity Rank: S1 Synonyms: none

Ecological Systems: none

General Description:

Caves are large air-filled subterranean cavities with openings to the surface. Caves are very rare in west-central Louisiana where they are associated with sandstone strata of the Catahoula and Cook Formations. Louisiana's caves appear to have been formed through the process of water erosion whereby water is able to penetrate a layer of sandstone and slowly erode a softer layer directly beneath. In their natural state they are very poorly developed and of limited extent, however the majority have been modified or enlarged by humans. In their current state, even the modified caves likely provide similar habitat for SGCN as do natural caves.



Current Extent and Status:

There are six known natural caves in Louisiana, three of which are found on KNF. Sabine parish also contains Murrell's Caves, which may be natural in origin.



Cave SGCN (2)	
Mammals (2)	
Eastern Pipistrelle	Perimyotis subflavus
Northern Long-eared Bat	Myotis septentrionalis

Threats Affecting Habitat:

Caves are threatened by vandalism and by human disturbance.

Caves Threats Assessment:			
1st Level Threat	Scope	Severity	Impact
Residential/Commercial Development	N/A	N/A	N/A
Agriculture/Aquaculture	N/A	N/A	N/A
Energy Production & Mining	N/A	N/A	N/A
Transportation & Service Corridors	N/A	N/A	N/A
Biological Resource Use	N/A	N/A	N/A
Human Intrusion/Disturbance	Restricted	Moderate	Low
Natural System Modification	N/A	N/A	N/A
Invasive & other Problematic Species	N/A	N/A	N/A
Pollution	Restricted	Slight	Low
Geological Events	N/A	N/A	N/A
Climate Change & Severe Weather	N/A	N/A	N/A
Overall Calculated Threat Impact: Low			_

- 1. Close caves to the public and install gates if warranted
- 2. Conduct zoological surveys of Louisiana caves, especially for bats and invertebrates.
- 3. Conduct surveys to determine the extent of Louisiana caves.

9. GEOLOGIC FEATURE

a. Barrier Island

Rarity Rank: S1/N/A Synonyms: None

Ecological Systems: CES203.469 Louisiana Beach

CES203.513 Mississippi Delta Maritime Forest

CES203.471 Southeastern Coastal Plain Interdunal Wetland

General Description:

Barrier Islands in Louisiana are old shorelines of abandoned, eroding deltas of the Mississippi River. Louisiana's Barrier Islands are important foraging, loafing, breeding, and nesting habitat for migratory shorebirds and colonial nesting waterbirds. The islands are not classified as a single natural community, because they are comprised of several habitat types including: Coastal Dune Grasslands, Coastal Dune Shrub Thickets, Coastal Mangrove-Marsh Shrubland, Barrier Island Live Oak Forest, Salt Marsh, and Louisiana Beach. Marine Seagrass Bed also occurs in Chandeleur Sound immediately behind the Chandeleur Islands. Plant species distribution is determined by elevation gradients and exposure to saltwater spray or tidal overwash. Generally, succulent species and vines are found on the beach fronts, Marshhay Cord Grass on highest dunes, and Black Mangrove and Smooth Cord Grass on the sheltered bayside areas.

Current Extent and Status:

Since deltaic processes have been altered due to leveeing of the Mississippi River, no new barrier islands are expected to form. Major efforts are underway to rebuild and preserve remaining islands. These efforts include using breakwaters to buffer wave action and retain sediment, pumping sand on to beaches and dunes, creating back-barrier marsh platforms, and the use of sand fencing and vegetative planting to anchor sand and stabilize the substrate.

The current major barrier islands include the Chandeleur Island chain, Grand Isle, the Grand Terre Islands,

Timbalier Islands, and the Isle Dernieres. Much of the Chandeleur chain is captured by Breton NWR, and the remainder is owned as State Lands and managed by USFWS. East Timbalier Island NWR is managed by USFWS. Isle Dernieres Barrier Islands Refuge, managed by LDWF, includes Wine, Whiskey, Trinity, and Raccoon Islands. Grand Isle is the only inhabited Barrier Island, and as a result, much of the natural habitat has been destroyed, but some extremely valuable habitat remains.

LA WAP—NOVEMBER 2019

Raccoon Island in the Isle Dernieres Barrier

HABITAT CONSERVATION



Barrier Island SGCN (61)		
Mollusks (5)		
Bay Scallop	Argopecten irradians	
Sawtooth Penshell	Atrina serrata	
Half-Naked Penshell	Atrina seminuda	
Channeled Whelk	Busycotypus canaliculatus	
Lightning Whelk	Busycon sinistrum	
Crustaceans (2)		
Beach Ghost Shrimp	Callichirus islagrande	
Carolinian Ghost Shrimp	Callichirus major	
Non-crustacean Arthropods (5)		
Eastern Beach Tiger Beetle	Habroscelimorpha dorsalis venusta	
Obscure Skipper	Panoquina panoquinoides	
Eastern Pygmy Blue	Brephidium pseudofea	
Monarch	Danaus plexippus	
Louisiana Eyed Silkmoth	Automeris louisiana	
Reptiles (8)		
Loggerhead Sea Turtle	Caretta caretta	
Green Sea Turtle	Chelonia mydas	
Hawksbill Sea Turtle	Eretmochelys imbricata	
Kemp's Ridley Sea Turtle	Lepidochelys kempii	
Leatherback Sea Turtle	Dermochelys coriacea	
Mississippi Diamond-backed Terrapin	Malaclemys terrapin pileata	

Eastern Glass Lizard	Ophisaurus ventralis	
Gulf Saltmarsh Snake	Nerodia clarkii clarkii	
Birds (33)		
Mottled Duck	Anas fulvigula	
Redhead	Aythya americana	
Lesser Scaup	Aythya affinis	
Brown Pelican	Pelecanus occidentalis	
Little Blue Heron	Egretta caerulea	
Reddish Egret	Egretta rufescens	
Glossy Ibis	Plegadis falcinellus	
Roseate Spoonbill	Platalea ajaja	
Clapper Rail	Rallus crepitans	
Snowy Plover	Charadrius nivosus	
Wilson's Plover	Charadrius wilsonia	
Piping Plover	Charadrius melodus	
American Oystercatcher	Haematopus palliatus	
Long-billed Curlew	Numenius americanus	
Marbled Godwit	Limosa fedoa	
Red Knot	Calidris canutus	
Dunlin	Calidris alpina	
Short-billed Dowitcher	Limnodromus griseus	
Sooty Tern	Onychoprion fuscatus	
Interior Least Tern	Sternula antillarum athalassos	
Coastal Least Tern	Sternula antillarum	
Gull-billed Tern	Gelochelidon nilotica	
Caspian Tern	Hydroprogne caspia	
Common Tern	Sterna hirundo	
Forster's Tern	Sterna forsteri	
Royal Tern	Thalasseus maximus	
Sandwich Tern	Thalasseus sandvicensis	
Black Skimmer	Rynchops niger	
Short-eared Owl	Asio flammeus	
Peregrine Falcon	Falco peregrinus	
Marsh Wren	Cistothorus palustris	
Nelson's Sparrow	Ammodramus nelsoni	
Seaside Sparrow	Ammodramus maritimus	
Plants (8)		
Canada Spike Sedge	Eleocharis geniculata	
Earleaf Greenbrier	Smilax auriculata	
Inkberry	Scaevola plumieri	

Sand Dune Spurge	Chamaesyce bombensis
Sand Rose-gentian	Sabatia arenicola
Saw Palmetto	Serenoa repens
Sea Oats	Uniola paniculata
Southern Hairgrass	Muhlenbergia capillaris var. filipes

Threats Affecting Habitat:

Barrier Islands are threatened by habitat destruction and disturbance from human interface, subsidence, inadequate sand supply, and potentially by increased frequency and intensity of tropical storms associated with climate change.

Barrier Island Threats Assessment:					
1st Level Threat	Scope	Severity	Impact		
Residential/Commercial Development	Restricted	Slight	Low		
Agriculture/Aquaculture	N/A	N/A	N/A		
Energy Production & Mining	Restricted	Extreme	Medium		
Transportation & Service Corridors	Restricted	Extreme	Medium		
Biological Resource Use	N/A	N/A	N/A		
Human Intrusion/Disturbance	Large	Serious	High		
Natural System Modification	Pervasive	Serious	High		
Invasive & other Problematic Species	Large	Serious	High		
Pollution	Pervasive	Slight	Low		
Geological Events	Pervasive	Slight	Low		
Climate Change & Severe Weather	Pervasive	Moderate	Medium		
Overall Calculated Threat Impact: Very High					

- 1. Partner with state and federal agencies, NGOs, private landowners, and other partners to implement the Coastal Master Plan and to promote the protection and restoration of barrier islands (including Isle Dernieres Barrier Islands Refuge and the Chandeleur Islands) to benefit SGCN.
- 2. Work with local governing boards to recommend limits on vehicle use on undeveloped portions of barrier islands.
- 3. Work with NRCS Plant Materials Center and other stakeholders to provide native ecotypes for barrier island restoration efforts.
- 4. Support efforts by CPRA, CWPPRA, LCA, LDNR, USACE, and other partners for shoreline stabilization and habitat restoration.

10. ANTHROPOGENIC HABITATS

a. Agriculture and Improved Pasture (excluding rice)

Rarity Rank: N/A Synonyms: None

Ecological Systems: None

General Description:

This is a general category encompassing diverse land cover and land use features of altered habitats resulting from human activity. These areas typically are dominated by non-native species. Anthropogenic habitats occur in every ecoregion throughout the state. The land cover types may include all or some of the following:

- Scattered woody and herbaceous vegetation such as orchards (pecan, citrus, etc.), vineyards, experimental plots, plant nurseries, residential areas, and roadway rights-of-way.
- Row and cover crops consisting of various grain crops, cotton, sweet potatoes, soybeans, and sugarcane.
- Fields that have been tilled or untilled containing exposed or partially exposed soil.
- Fallow fields or areas which have been left idle during the growing season.
- Utility rights-of-way.
- Pastures dominated by turf grasses such as Bermuda Grass (*Cynodon dactylon*) used for ungulate grazing, hay fields, or sod farms.
- Rangelands on previously plowed land receiving minimal management inputs and supporting a variable mix of grasses and forbs, usually "low-end" forage grasses such as Old Field Broomsedge (*Andropogon virginicus*) and Smut Grass (*Sporobolus indicus*).

Some species of wildlife benefit from agricultural production. Historically, agricultural practices and the type of crops produced were highly varied, and this provided a habitat diversity that favored numerous species. As this habitat became less diverse with changing agricultural practices (i.e., "clean" agricultural practices), and larger tracts were put in agricultural production, the habitat quality on the landscape declined for many species of wildlife. This is particularly true for both resident and migratory grassland species such as Northern Bobwhite, Eastern Bluebird, Dickcissel, Loggerhead Shrike, and many species of sparrows. Broad-spectrum pesticides that are systemic in plant tissues (e.g., Neonicotinoids) have been implicated in negatively impacting native insects that utilize agricultural lands, including important pollinators such as bees and butterflies as well as other insects that are major constituents of food webs that support SGCN.

Within this habitat type, there may be patches of "natural" habitat such as vegetated streamsides, embedded wetlands, and small blocks of forest which can serve as important breeding, dispersal, and travel corridors for various wildlife species. Farm Bill programs such as CRP and WRP have paid landowners to set aside or retire portions of farmlands from active production. Lands susceptible to erosion or farmed wetlands (lands on which yields are variable or unreliable) are typically enrolled and are usually planted in native vegetation that was historically indigenous. Young re-planted Bottomland Hardwood Forest (early successional) is

LA WAP—NOVEMBER 2019

heavily used by grassland Neotropical migrants and later by American Woodcock. Although no SGCN are fully dependent upon these habitats for survival, these systems often support high concentrations of these resident and migratory species and will likely become increasingly important for these animals as climate change and urbanization claim otherwise suitable habitat.

Grain crops can support SGCN such as Northern Bobwhite and wintering sparrows when appropriate field borders are incorporated into farming operations. Rain-flooded (harvested or unharvested) grain fields also provide valuable foraging habitat for wintering waterfowl. Post-harvested or tilled grain fields, where flooded shallowly, are valuable habitat for a variety of shorebirds. Dry harvested fields are primary feeding areas for wintering geese and are also used by SGCN including Sandhill Cranes and several species of raptors.

In fragmented habitats, conservation features on agricultural lands may serve to connect patches of natural habitat. Irrigation ditches are heavily used by birds, mammals, and crustaceans. Fencerows serve as breeding sites for some birds and impaling substrates for Loggerhead Shrikes. Wooded drainages can serve as travel corridors for birds and mammals, especially highly mobile species such as Louisiana Black Bear and Neotropical migratory landbirds.



Current Extent and Status:

There are approximately 8.1 million acres of farm land in Louisiana (Farmland Information Center 2013). Working agricultural landscapes can be greatly enhanced for fish and wildlife value with proper planning. The USDA administered Farm Bill programs offer some of the greatest opportunities for these enhancements to occur, because of the sheer magnitude of funding associated with farm bill programs. Programs such as CRP, WRP, and the Environmental Quality Incentives Program (EQIP) provide cost-share, incentive payments, or both to qualified participants.



Agriculture and Improved Pasture (excluding rice) SGCN (74)		
Crustaceans (10)		
Sabine Fencing Crawfish	Faxonella beyeri	
Ouachita Fencing Crawfish	Faxonella creaseri	
Caddo Chimney Crawfish	Procambarus machardyi	
Gulf Crawfish	Procambarus shermani	
Twin Crawfish	Procambarus geminus	
Javelin Crawfish	Procambarus jaculus	
Flatnose Crawfish	Procambarus planirostris	
Vernal Crawfish	Procambarus viaeviridis	
Flatwoods Digger	Fallicambarus oryktes	
Old Prairie Digger	Fallicambarus macneesei	
	•	
Non-crustacean Arthropods (13)		
Texas Brown Tarantula	Aphonopelma hentzi	
Florida Harvester Ant	Pogonomyrmex badius	
Comanche Harvester Ant	Pogonomyrmex comanche	
American Bumble Bee	Bombus pensylvanicus	
Wild Indigo Duskywing	Erynnis baptisiae	
Cobweb Skipper	Hesperia metea	
Dusted Skipper	Atrytonopsis hianna	
Yucca Giant-Skipper	Megathymus yuccae	
Monarch	Danaus plexippus	
Brou's Mallow Moth	Bagisara brouana	
Falcate Orangetip	Anthocharis midea	
Little Metalmark	Calephelis virginiensis	
Creole Pearly-eye	Lethe creola	
Amphibians (2)		
Strecker's Chorus Frog	Pseudacris streckeri	

Reptiles (9) Gopher Tortoise Western Stender Glass Lizard Western Wormsnake Carphophis vermis Common Rainbow Snake Eastern Hog-nosed Snake Louisiana Pinesnake Pituophis rativeni Eastern Coachwhip Coluber flagellum Six-lined Racerunner Aspidoxeelis sexlineata Eastern Ribbonsnake Thamnophis saurita Birds (25) Northern Bobwhite Colinus virginiamus Swallow-tailed Kite Elanus leucurus Sandhill Crane Antigone canadensis Whooping Crane Upland Sandpiper Buff-breasted Sandpiper Calidris subruficollis American Woodcock Scolopax minor Common Ground-Dove Columbina passerina Short-eared Owl Axio flammeus Craracara Ceravara Cheriway Southeastern American Kestrel Eagerhead Shrike Lanus laudovicianus Sedge Wren Crasshopper Sparrow Annodramus savannarum Henslow's Sparrow Annodramus savannarum Annodramus savannarum Planted Sunting Passerina cinis Spiza americana Annodramus savannarum Henslow's Sparrow Annodramus savannarum Henslow's Sparrow Annodramus savannarum Henslow's Sparrow Annodramus savannarum Henslow's Sparrow Annodramus sevannarum Henslow's Sparrow Annodramus savannarum Annodramus savannarum Henslow's Sparrow Annodramus savannarum Annodramus savannarum Henslow's Sparrow Annodr	Southern Crawfish Frog	Lithobates areolatus areolatus
Western Slender Glass Lizard Ophisaurus attenuatus Attenuatus Western Wormsnake Carphophis vermis Common Rainbow Snake Farancia erytrogramma erytrogramma Eastern Hog-nosed Snake Heterodon platirhinos Louisiana Pinesnake Pituophis ruthveni Eastern Coachwhip Coluber flagellum Six-lined Racerunner Aspidoscelis sextineata Eastern Ribbonsnake Thamnophis saurita Birds (25) Northern Bobwhite Colinus virginianus Swallow-tailed Kite Elanoides forficatus White-tailed Kite Elanoides forficatus Whooping Crane Grus americana Upland Sandpiper Bartramia longicauda Burf-breasted Sandpiper Calidris subruficollis American Woodcock Scolopax minor Common Ground-Dove Columbina passerina Short-eared Owl Asio flammeus Crested Caracara Caracara cheriway Southeastern American Kestrel Falco sparverius paulus Loggerhead Shrike Lanius ludovicianus Sprague's Pipit Anthus spragueii Smith's Longspur Calcarius pictus Field Sparrow Ammodramus savannarum Henslow's Sparrow Ammodramus savannarum Henslow's Sparrow Ammodramus leconteii Nelson's Sparrow Ammodramus leconteii	<u> </u>	
Western Slender Glass Lizard Western Wormsnake Carphophis vermis Common Rainbow Snake Eastern Hog-nosed Snake Heterodon platirhinos Louisiana Pinesnake Pituophis ruthveni Eastern Coachwhip Coluber flagellum Six-lined Racerunner Aspidoscelis sexlineata Eastern Ribbonsnake Thamnophis saurita Birds (25) Northern Bobwhite Colinus virginianus Swallow-tailed Kite Elanoides forficatus White-tailed Kite Elanus leucurus Sandhill Crane Antigone canadensis Whooping Crane Upland Sandpiper Bartramia longicauda Buff-breasted Sandpiper Calidris subruficollis American Woodcook Scolopax minor Common Ground-Dove Columbina passerina Short-eared Owl Asio flammeus Crested Caracara	Reptiles (9)	-
Western Slender Glass Lizard Western Wormsnake Carphophis vermis Common Rainbow Snake Eastern Hog-nosed Snake Heterodon platirhinos Louisiana Pinesnake Pituophis ruthveni Eastern Coachwhip Coluber flagellum Six-lined Racerunner Aspidoscelis sexlineata Eastern Ribbonsnake Thamnophis saurita Birds (25) Northern Bobwhite Colinus virginianus Swallow-tailed Kite Elanoides forficatus White-tailed Kite Elanus leucurus Sandhill Crane Antigone canadensis Whooping Crane Upland Sandpiper Bartramia longicauda Buff-breasted Sandpiper Calidris subruficollis American Woodcook Scolopax minor Common Ground-Dove Columbina passerina Short-eared Owl Asio flammeus Crested Caracara	Gopher Tortoise	Gopherus polyphemus
Western Wormsnake Carphophis vermis Common Rainbow Snake Farancia erytrogramma erytrogramma Eastern Hog-nosed Snake Heterodon platirhinos Louisiana Pinesnake Pituophis ruhveni Eastern Coachwhip Coluber flagellum Six-lined Racerunner Aspidoscelis sexlineata Eastern Ribbonsnake Thamnophis saurita Birds (25) Northern Bobwhite Colinus virginianus Swallow-tailed Kite Elanoides forficatus White-tailed Kite Elanoides forficatus Whoping Crane Grus americana Upland Sandpiper Bartramia longicauda Buff-breasted Sandpiper Calidris subruficollis American Woodcock Scolopax minor Common Ground-Dove Columbina passerina Short-eared Owl Asio flammeus Crested Caracara Caracara cheriway Southeastern American Kestrel Falco sparverius paulus Loggerhead Shrike Lanius ludovicianus Sedge Wren Cistothorus platensis Sprague's lipit Anthus spragueii Smith's Longspur		Ophisaurus attenuatus attenuatus
Eastern Hog-nosed Snake	Western Wormsnake	_
Louisiana Pinesnake Pituophis ruthveni Eastern Coachwhip Coluber flagellum Six-lined Racerunner Aspidoscelis sexlineata Eastern Ribbonsnake Thamnophis saurita Birds (25) Northern Bobwhite Colinus virginianus Swallow-tailed Kite Elanoides forficatus White-tailed Kite Elanus leucurus Sandhill Crane Antigone canadensis Whooping Crane Grus americana Upland Sandpiper Barramia longicauda Buff-breasted Sandpiper Calidris subruficollis American Woodcock Scolopax minor Common Ground-Dove Columbina passerina Short-eared Owl Asio flammeus Crested Caracara Caracara cheriway Southeastern American Kestrel Falco sparverius paulus Loggerhead Shrike Lanius ludovicianus Sedge Wren Cistothorus platensis Sprague's Pipit Anthus spragueii Smith's Longspur Calcarius pictus Field Sparrow Spizella pusilla Lark Sparrow Ammodramus savannarum Henslow's Sparrow Ammodramus seconteii Nelson's Sparrow Ammodramus leconteii Nelson's Sparrow Ammodramus nelsoni Painted Bunting Passerina ciris Dickcissel Spiza americana Rusty Blackbird Euphagus carolinus Mammals (15)	Common Rainbow Snake	Farancia erytrogramma erytrogramma
Eastern Coachwhip Six-lined Racerunner Aspidoscelis sexlineata Eastern Ribbonsnake Thamnophis saurita Birds (25) Northern Bobwhite Colinus virginianus Swallow-tailed Kite Elanoides forficatus White-tailed Kite Elanus leucurus Sandhill Crane Antigone canadensis Whooping Crane Grus americana Upland Sandpiper Bartramia longicauda Buff-breasted Sandpiper Calidris subruficollis American Woodcock Scolopax minor Common Ground-Dove Columbina passerina Short-eared Owl Asin flammeus Short-eared Owl Crested Carcara Caracara cheriway Southeastern American Kestrel Falco sparverius paulus Loggerhead Shrike Lanius ludovicianus Sedge Wren Cistothorus platensis Sprague's Pipit Anthus spragueii Smith's Longspur Grashopper Sparrow Ammodramus sevannarum Henslow's Sparrow Ammodramus henslowii Le Conte's Sparrow Ammodramus leconteii Nelson's Sparrow Ammodramus leconteii	Eastern Hog-nosed Snake	Heterodon platirhinos
Six-lined Racerunner Eastern Ribbonsnake Thamnophis saurita Birds (25) Northern Bobwhite Colinus virginianus Swallow-tailed Kite Elanus leucurus Sandhill Crane Antigone canadensis Whooping Crane Upland Sandpiper Bartramia longicauda Buff-breasted Sandpiper Calidris subruficollis American Woodcock Scolopax minor Common Ground-Dove Columbina passerina Short-eared Owl Asio flammeus Crested Caracara Caracara cheriway Southeastern American Kestrel Loggerhead Shrike Lanius ludovicianus Sedge Wren Cistothorus platensis Sprague's Pipit Anthus spragueii Smith's Longspur Field Sparrow Chondestes grammacus Grasshopper Sparrow Ammodramus henslowii Le Conte's Sparrow Ammodramus nelsoni Passerina Rusty Blackbird Euphagus carolinus Mammals (15)	Louisiana Pinesnake	Pituophis ruthveni
Birds (25) Northern Bobwhite	Eastern Coachwhip	Coluber flagellum
Birds (25) Northern Bobwhite	Six-lined Racerunner	Aspidoscelis sexlineata
Northern Bobwhite Swallow-tailed Kite Elanoides forficatus White-tailed Kite Elanus leucurus Sandhill Crane Antigone canadensis Whooping Crane Upland Sandpiper Bartramia longicauda Buff-breasted Sandpiper Calidris subruficollis American Woodcock Scolopax minor Common Ground-Dove Columbina passerina Short-eared Owl Asio flammeus Crested Caracara Caracara cheriway Southeastern American Kestrel Falco sparverius paulus Loggerhead Shrike Lanius ludovicianus Sedge Wren Cistothorus platensis Sprague's Pipit Anthus spragueii Smith's Longspur Field Sparrow Spizella pusilla Lark Sparrow Chondestes grammacus Grasshopper Sparrow Ammodramus savannarum Henslow's Sparrow Ammodramus nelsonii Painted Bunting Passerina ciris Dickcissel Spiza americana Rusty Blackbird Elanus ludovicianus Anthus spragueii Ammodramus nelsonii Passerina ciris Dickcissel Spiza americana Rusty Blackbird	Eastern Ribbonsnake	Thamnophis saurita
Northern Bobwhite Swallow-tailed Kite Elanoides forficatus White-tailed Kite Elanus leucurus Sandhill Crane Antigone canadensis Whooping Crane Upland Sandpiper Bartramia longicauda Buff-breasted Sandpiper Calidris subruficollis American Woodcock Scolopax minor Common Ground-Dove Columbina passerina Short-eared Owl Asio flammeus Crested Caracara Caracara cheriway Southeastern American Kestrel Falco sparverius paulus Loggerhead Shrike Lanius ludovicianus Sedge Wren Cistothorus platensis Sprague's Pipit Anthus spragueii Smith's Longspur Field Sparrow Spizella pusilla Lark Sparrow Chondestes grammacus Grasshopper Sparrow Ammodramus savannarum Henslow's Sparrow Ammodramus nelsonii Painted Bunting Passerina ciris Dickcissel Spiza americana Rusty Blackbird Elanus ludovicianus Anthus spragueii Ammodramus nelsonii Passerina ciris Dickcissel Spiza americana Rusty Blackbird		
Swallow-tailed Kite Elanus leucurus Sandhill Crane Antigone canadensis Whooping Crane Upland Sandpiper Bartramia longicauda Buff-breasted Sandpiper Calidris subruficollis American Woodcock Scolopax minor Common Ground-Dove Columbina passerina Short-eared Owl Asio flammeus Crested Caracara Caracara cheriway Southeastern American Kestrel Falco sparverius paulus Loggerhead Shrike Lanius ludovicianus Sedge Wren Cistothorus platensis Sprague's Pipit Anthus spragueii Smith's Longspur Field Sparrow Spizella pusilla Lark Sparrow Chondestes grammacus Grasshopper Sparrow Ammodramus savannarum Henslow's Sparrow Ammodramus henslowii Le Conte's Sparrow Ammodramus nelsoni Painted Bunting Passerina ciris Spiza americana Rusty Blackbird Elanus leucurus Antigone canadensis Elanus leucurus Antigone canadensis Elanus leucurus Antigone canadensis Antigo	Birds (25)	
White-tailed Kite	Northern Bobwhite	Colinus virginianus
Sandhill Crane Grus americana Upland Sandpiper Bartramia longicauda Buff-breasted Sandpiper Calidris subruficollis American Woodcock Scolopax minor Common Ground-Dove Columbina passerina Short-eared Owl Asio flammeus Crested Caracara Caracara cheriway Southeastern American Kestrel Falco sparverius paulus Loggerhead Shrike Lanius ludovicianus Sedge Wren Cistothorus platensis Sprague's Pipit Anthus spragueii Smith's Longspur Calcarius pictus Field Sparrow Spizella pusilla Lark Sparrow Chondestes grammacus Grasshopper Sparrow Ammodramus savannarum Henslow's Sparrow Ammodramus henslowii Le Conte's Sparrow Ammodramus nelsoni Painted Bunting Passerina ciris Dickcissel Spiza americana Rusty Blackbird Euphagus carolinus Mammals (15)	Swallow-tailed Kite	Elanoides forficatus
Whooping Crane Upland Sandpiper Bartramia longicauda Buff-breasted Sandpiper Calidris subruficollis American Woodcock Scolopax minor Common Ground-Dove Columbina passerina Short-eared Owl Asio flammeus Crested Caracara Caracara cheriway Southeastern American Kestrel Lanius ludovicianus Sedge Wren Cistothorus platensis Sprague's Pipit Anthus spragueii Smith's Longspur Field Sparrow Spizella pusilla Lark Sparrow Chondestes grammacus Grasshopper Sparrow Ammodramus savannarum Henslow's Sparrow Ammodramus henslowii Le Conte's Sparrow Ammodramus nelsoni Painted Bunting Passerina ciris Spiza americana Rusty Blackbird Mammals (15)	White-tailed Kite	Elanus leucurus
Upland Sandpiper Bartramia longicauda Buff-breasted Sandpiper Calidris subruficollis American Woodcock Scolopax minor Common Ground-Dove Columbina passerina Short-eared Owl Asio flammeus Crested Caracara Caracara cheriway Southeastern American Kestrel Falco sparverius paulus Loggerhead Shrike Lanius ludovicianus Sedge Wren Cistothorus platensis Sprague's Pipit Anthus spragueii Smith's Longspur Calcarius pictus Field Sparrow Spizella pusilla Lark Sparrow Chondestes grammacus Grasshopper Sparrow Ammodramus savannarum Henslow's Sparrow Ammodramus leconteii Nelson's Sparrow Ammodramus nelsoni Painted Bunting Passerina ciris Dickcissel Spiza americana Rusty Blackbird Euphagus carolinus	Sandhill Crane	Antigone canadensis
Buff-breasted Sandpiper Calidris subruficollis American Woodcock Scolopax minor Common Ground-Dove Columbina passerina Short-eared Owl Asio flammeus Crested Caracara Caracara cheriway Southeastern American Kestrel Falco sparverius paulus Loggerhead Shrike Lanius ludovicianus Sedge Wren Cistothorus platensis Sprague's Pipit Anthus spragueii Smith's Longspur Calcarius pictus Field Sparrow Spizella pusilla Lark Sparrow Chondestes grammacus Grasshopper Sparrow Ammodramus savannarum Henslow's Sparrow Ammodramus leconteii Nelson's Sparrow Ammodramus nelsoni Painted Bunting Passerina ciris Dickcissel Spiza americana Rusty Blackbird Euphagus carolinus Mammals (15)	Whooping Crane	Grus americana
American Woodcock Common Ground-Dove Columbina passerina Short-eared Owl Asio flammeus Crested Caracara Caracara cheriway Southeastern American Kestrel Lanius ludovicianus Edge Wren Cistothorus platensis Sprague's Pipit Anthus spragueii Smith's Longspur Calcarius pictus Field Sparrow Spizella pusilla Lark Sparrow Chondestes grammacus Grasshopper Sparrow Ammodramus savannarum Henslow's Sparrow Ammodramus leconteii Nelson's Sparrow Ammodramus nelsoni Painted Bunting Passerina ciris Dickcissel Spiza americana Rusty Blackbird Mammals (15)	Upland Sandpiper	Bartramia longicauda
Common Ground-Dove Columbina passerina Short-eared Owl Asio flammeus Crested Caracara Caracara cheriway Southeastern American Kestrel Falco sparverius paulus Loggerhead Shrike Lanius ludovicianus Sedge Wren Cistothorus platensis Sprague's Pipit Anthus spragueii Smith's Longspur Calcarius pictus Field Sparrow Spizella pusilla Lark Sparrow Chondestes grammacus Grasshopper Sparrow Ammodramus savannarum Henslow's Sparrow Ammodramus leconteii Le Conte's Sparrow Ammodramus leconteii Nelson's Sparrow Ammodramus nelsoni Painted Bunting Passerina ciris Dickcissel Spiza americana Rusty Blackbird Euphagus carolinus Mammals (15)	Buff-breasted Sandpiper	Calidris subruficollis
Short-eared Owl Crested Caracara Caracara cheriway Southeastern American Kestrel Eagerhead Shrike Lanius ludovicianus Sedge Wren Cistothorus platensis Sprague's Pipit Anthus spragueii Smith's Longspur Calcarius pictus Field Sparrow Spizella pusilla Lark Sparrow Chondestes grammacus Grasshopper Sparrow Ammodramus savannarum Henslow's Sparrow Ammodramus henslowii Le Conte's Sparrow Ammodramus nelsoni Painted Bunting Passerina ciris Dickcissel Spiza americana Rusty Blackbird Mammals (15)	American Woodcock	Scolopax minor
Crested Caracara Southeastern American Kestrel Loggerhead Shrike Lanius ludovicianus Sedge Wren Cistothorus platensis Sprague's Pipit Anthus spragueii Smith's Longspur Calcarius pictus Field Sparrow Spizella pusilla Lark Sparrow Chondestes grammacus Grasshopper Sparrow Ammodramus savannarum Henslow's Sparrow Ammodramus henslowii Le Conte's Sparrow Ammodramus leconteii Nelson's Sparrow Ammodramus nelsoni Painted Bunting Passerina ciris Dickcissel Spiza americana Rusty Blackbird Mammals (15)	Common Ground-Dove	Columbina passerina
Southeastern American Kestrel Loggerhead Shrike Lanius ludovicianus Sedge Wren Cistothorus platensis Sprague's Pipit Anthus spragueii Smith's Longspur Calcarius pictus Field Sparrow Spizella pusilla Lark Sparrow Chondestes grammacus Grasshopper Sparrow Ammodramus savannarum Henslow's Sparrow Ammodramus henslowii Le Conte's Sparrow Ammodramus nelsoni Painted Bunting Passerina ciris Dickcissel Spiza americana Rusty Blackbird Falco sparverius paulus Lanius ludovicianus Anthus spragueii Calcarius pictus Chondestes grammacus Ammodramus savannarum Ammodramus nenslowii Euphagus carolinus	Short-eared Owl	Asio flammeus
Loggerhead Shrike Sedge Wren Cistothorus platensis Sprague's Pipit Anthus spragueii Smith's Longspur Calcarius pictus Field Sparrow Spizella pusilla Lark Sparrow Chondestes grammacus Grasshopper Sparrow Ammodramus savannarum Henslow's Sparrow Ammodramus henslowii Le Conte's Sparrow Ammodramus leconteii Nelson's Sparrow Ammodramus nelsoni Painted Bunting Passerina ciris Dickcissel Spiza americana Rusty Blackbird Euphagus carolinus Mammals (15)	Crested Caracara	Caracara cheriway
Sedge Wren Sprague's Pipit Anthus spragueii Smith's Longspur Calcarius pictus Field Sparrow Spizella pusilla Lark Sparrow Chondestes grammacus Grasshopper Sparrow Ammodramus savannarum Henslow's Sparrow Ammodramus henslowii Le Conte's Sparrow Ammodramus leconteii Nelson's Sparrow Ammodramus nelsoni Painted Bunting Passerina ciris Dickcissel Spiza americana Rusty Blackbird Euphagus carolinus Mammals (15)	Southeastern American Kestrel	Falco sparverius paulus
Sprague's Pipit Smith's Longspur Calcarius pictus Field Sparrow Spizella pusilla Lark Sparrow Chondestes grammacus Grasshopper Sparrow Ammodramus savannarum Henslow's Sparrow Ammodramus henslowii Le Conte's Sparrow Ammodramus leconteii Nelson's Sparrow Ammodramus nelsoni Painted Bunting Passerina ciris Dickcissel Spiza americana Rusty Blackbird Euphagus carolinus Mammals (15)	Loggerhead Shrike	Lanius ludovicianus
Smith's Longspur Field Sparrow Spizella pusilla Lark Sparrow Chondestes grammacus Grasshopper Sparrow Ammodramus savannarum Henslow's Sparrow Ammodramus henslowii Le Conte's Sparrow Ammodramus leconteii Nelson's Sparrow Ammodramus nelsoni Painted Bunting Passerina ciris Dickcissel Spiza americana Rusty Blackbird Euphagus carolinus Mammals (15)	Sedge Wren	Cistothorus platensis
Field Sparrow Lark Sparrow Chondestes grammacus Grasshopper Sparrow Henslow's Sparrow Ammodramus henslowii Le Conte's Sparrow Ammodramus leconteii Nelson's Sparrow Ammodramus nelsoni Painted Bunting Passerina ciris Dickcissel Spiza americana Rusty Blackbird Mammals (15)	Sprague's Pipit	Anthus spragueii
Lark Sparrow Chondestes grammacus Grasshopper Sparrow Ammodramus savannarum Henslow's Sparrow Ammodramus henslowii Le Conte's Sparrow Ammodramus leconteii Nelson's Sparrow Ammodramus nelsoni Painted Bunting Passerina ciris Dickcissel Spiza americana Rusty Blackbird Euphagus carolinus Mammals (15)	Smith's Longspur	Calcarius pictus
Grasshopper Sparrow Henslow's Sparrow Ammodramus henslowii Le Conte's Sparrow Ammodramus leconteii Nelson's Sparrow Ammodramus nelsoni Painted Bunting Passerina ciris Dickcissel Spiza americana Rusty Blackbird Euphagus carolinus Mammals (15)	Field Sparrow	Spizella pusilla
Henslow's Sparrow Le Conte's Sparrow Ammodramus leconteii Nelson's Sparrow Ammodramus nelsoni Painted Bunting Passerina ciris Dickcissel Spiza americana Rusty Blackbird Euphagus carolinus Mammals (15)	Lark Sparrow	Chondestes grammacus
Le Conte's Sparrow Ammodramus leconteii Nelson's Sparrow Ammodramus nelsoni Painted Bunting Passerina ciris Dickcissel Spiza americana Rusty Blackbird Euphagus carolinus Mammals (15)	Grasshopper Sparrow	Ammodramus savannarum
Nelson's Sparrow Painted Bunting Passerina ciris Dickcissel Spiza americana Rusty Blackbird Euphagus carolinus Mammals (15)	Henslow's Sparrow	Ammodramus henslowii
Painted Bunting Passerina ciris Dickcissel Spiza americana Rusty Blackbird Euphagus carolinus Mammals (15)	Le Conte's Sparrow	Ammodramus leconteii
Dickcissel Spiza americana Rusty Blackbird Euphagus carolinus Mammals (15)	Nelson's Sparrow	Ammodramus nelsoni
Rusty Blackbird Euphagus carolinus Mammals (15)	Painted Bunting	Passerina ciris
Mammals (15)	Dickcissel	Spiza americana
-	Rusty Blackbird	Euphagus carolinus
-		
Southeastern Shrew Sorex longirostris	Mammals (15)	
	Southeastern Shrew	Sorex longirostris

Big Brown Bat Eptesicus fuscus Eastern Pipistrelle Perimyotis subflavus Rafinesque's Big-eared Bat Corynorhinus rafinesquii Southeastern Myotis Myotis austroriparius Northern Long-eared Bat Myotis septentrionalis Louisiana Black Bear Ursus americanus luteolus Long-tailed Weasel Mustela frenata Eastern Spotted Skunk Spilogale putorius Bachman's Fox Squirrel Sciurus niger bachmani Oak Ridge Pocket Gopher Geomys breviceps breviceps Baird's Pocket Gopher Geomys breviceps sagittatus Golden Mouse Ochrotomys nuttalli Eastern Harvest Mouse Reithrodontomys humulis Northern Pygmy Mouse Baiomys taylori

Habitat Research Needs/Conservation Actions:

- 1. Encourage planting of native species along field borders and filter strips to create habitat and improve connectivity for wildlife species (CRP practice CP33).
- 2. Encourage the development of "soft or feathered" edges on the agricultural landscape through natural succession, planting of native grasses, legumes and forbs, and small shrubs (plum thickets, blackberry, etc.) when appropriate, and promote management to maintain these habitats.
- 3. Encourage management of fallow fields to maintain early successional habitat and to prevent invasion of woody vegetation and invasive species.
- 4. Target permanently fallowed agricultural fields for habitat stewardship opportunities to maintain grassland habitat and prevent dominance by woody vegetation, where appropriate.
- 5. Encourage management for and/or planting of native grasses and forbs and proper timing of mowing and haying to prevent destruction of burrows and nests in grasslands and rights-of-way. Many utility rights-of-way support native groundcover which is often absent or weak in adjacent densely stocked, often anthropogenic, forests.
- 6. Encourage use of more pest-specific pesticides, and pesticides that are not systemic in plant tissues.
- 7. Support and encourage prescribed burning as a routine rangeland management tool.
- 8. Work with farmers, state (LDEQ, LDNR) and federal (NRCS, U.S. Geological Survey (USGS)) agencies, university extension services, local and parish governments, and the legislature to develop a comprehensive statewide water rights/use plan.
- 9. Provide landowners with information on federal/state incentive programs through LDWF programs, and NRCS, to promote best management practices on working lands.
- 10. Continue to coordinate with NRCS on development of practices via the Farm Bill that are beneficial for SGCN.
- 11. Continue to participate in NRCS State Technical Advisory Committee (TAC) as well as annual meetings with NRCS.

b. Rice Agriculture and Aquaculture

Rarity Rank: N/A *Synonyms:* None

Ecological Systems: None

General Description:

This anthropogenic habitat encompasses rice agriculture, crawfish ponds, and catfish and baitfish ponds. Rice fields are fields of annual grasses and forbs, shallowly flooded for substantial portions of the year, and drawn-down during periods of active rice cultivation and harvest. Both before and during spring rice planting bare fields and mudflats provide foraging grounds for numerous species of wading birds, shorebirds, and other waterbirds. These birds feed on aquatic invertebrates, rice and weed seed, and green shoots. Fields with growing rice are then flooded where they provide nesting and brood rearing cover for resident waterfowl (Mottled Duck, Blackbellied Whistling Duck and Fulvous Whistling Duck), secretive marshbirds (King and Yellow Rails, Least Bittern, Purple Gallinule, Common Gallinule), and shorebirds (Black-necked Stilt). Flooded rice fields and crawfish ponds are extremely important to shorebirds. wading birds, and waterfowl and are integral components of the LMVJV and Gulf Coast Joint Venture (GCJV) plans





for meeting the present and future nutritional needs of these avian guilds. Vegetated rice levees may be used as nest sites by some of these species. The fields are drained in summer for harvest, at which point they are either left fallow, burned, rolled, or disked and sometimes flooded in late fall to suppress weed growth. These flooded fields are also regularly used for waterfowl hunting. Alternatively, after the first harvest, fields in the southern regions may be again flooded to grow a second "ratoon" crop which is harvested later. Preparation for this ratoon crop, most often mid-July – early August, including manipulation of harvested stubble and re-flooding, provides valuable habitat for waterbirds as most other water is removed from the landscape. Ratooned crops also increase food available for wintering waterfowl by as much as 15% compared to fields that are not ratooned. Rice is often cultivated in rotation with soybeans or sorghum or left fallow. Rice can also be rotated with crawfish. For crawfish production, a forage crop is grown during

the summer (often rice, sorghum, or volunteer wetland vegetation). Rather than a shallow flood, crawfish production requires deeper water (up to 24 in.) during the winter. These fields are used extensively by wading birds, waterfowl, and other water birds. Bald Eagle, Peregrine Falcon, and other raptors are often associated with crawfish and rice aquaculture landscapes due to the abundance of potential prey. Crawfish ponds typically retain water until harvest ends in June, at this point water is drawn down for summer management and planting. The resulting mudflats are used by resident and migrant shorebirds. These summer drawdowns concentrate aquatic prey into shallow pools that persist due to elevation differences and waterbirds including Roseate Spoonbills, Wood Storks, and other species of wading birds exploit this foraging opportunity. The expansion of sugarcane into the rice (formerly Coastal Prairie) region of southwest Louisiana has reduced the value of much agricultural land in the region for wildlife, particularly waterbirds.

Current Extent and Status:

In 2013, Louisiana had 405,220 acres of rice, as well as over 100,000 acres of ratoon crop rice. Louisiana has about 120,000 acres of crawfish ponds.

Rice Agriculture and Aquacultu	re SGCN (43)	
Amphibians (1)		
Southern Crawfish Frog	Lithobates areolatus areolatus	
	<u>.</u>	
Reptiles (2)		
Western Chicken Turtle	Deirochelys reticularia miaria	
Southern Painted Turtle	Chrysemys dorsalis	
Birds (40)		
Mottled Duck	Anas fulvigula	
Northern Pintail	Anas acuta	
Canvasback	Aythya valisineria	
Redhead	Aythya americana	
Lesser Scaup	Aythya affinis	
Wood Stork	Mycteria americana	
American Bittern	Botaurus lentiginosus	
Least Bittern	Ixobrychus exilis	
Little Blue Heron	Egretta caerulea	
Glossy Ibis	Plegadis falcinellus	
Roseate Spoonbill	Platalea ajaja	
Osprey	Pandion haliaetus	
Bald Eagle	Haliaeetus leucocephalus	
White-tailed Kite	Elanus leucurus	
Yellow Rail	Coturnicops noveboracensis	
King Rail	Rallus elegans	
Sandhill Crane	Antigone canadensis	

Whooping Crane Grus americana Upland Sandpiper Bartramia longicauda **Hudsonian Godwit** Limosa haemastica Dunlin Calidris alpina Buff-breasted Sandpiper Calidris subruficollis Short-billed Dowitcher Limnodromus griseus Interior Least Tern Sternula antillarum athalassos Gull-billed Tern Gelochelidon nilotica Caspian Tern Hydroprogne caspia Forster's Tern Sterna forsteri Common Ground-Dove Columbina passerina Short-eared Owl Asio flammeus Crested Caracara Caracara cheriway Peregrine Falcon Falco peregrinus Loggerhead Shrike Lanius ludovicianus Sedge Wren Cistothorus platensis Marsh Wren Cistothorus palustris Sprague's Pipit Anthus spragueii Field Sparrow Spizella pusilla Grasshopper Sparrow Ammodramus savannarum Le Conte's Sparrow Ammodramus leconteii Nelson's Sparrow Ammodramus nelsoni Dickcissel Spiza americana

Habitat Research Needs/Conservation Actions:

- 1. Encourage planting of native prairie species along field borders and filter strips to create habitat and improve connectivity for wildlife species.
- 2. Encourage management of ditches and canals associated with rice and aquaculture that favors development of emergent aquatic and wetland plants, as opposed to herbiciding ditches and canals to bare mud.
- 3. Encourage use of more pest-specific pesticides, and pesticides that are not systemic in plant tissues.
- 4. Pursue acquisition of large areas of rice and crawfish aquaculture from willing sellers within the coastal prairie region, including abandoned or unproductive land, for re-establishment of native grassland/wetland complexes.
- 5. Assist rice/crawfish producers in replacement of degraded infrastructure projects (levees/water control structures) to ensure working wetlands persist as opposed to being converted to dry land row crops (e.g., sugarcane).
- 6. When possible, encourage the provision of mudflat habitat in crawfish ponds for some period of time in late summer (July-September) for migrating shorebirds. This can be accomplished by either delaying the drawdown of water until later or disking and shallowly flooding dry fields during this time; these activities may be conducted using NRCS programs such as the

LA WAP—NOVEMBER 2019

Migratory Bird Habitat Initiative (MBHI), EQIP, and Conservation Stewardship Program (CSP).

- 7. Work with partners to promote the continued presence of rice acreage on the landscape to benefit native birds, including the use of incentive programs where available.
- 8. Promote the use of traditional rice production methods over dry-seeding techniques.

c. Pine Plantation

Rarity Rank: N/A

Synonyms: Loblolly Pine Plantation, Slash Pine Plantation

Ecological Systems: None

General Description:

Pine plantation is a general category encompassing single species or homogenous plantings typically for the purposes of commercial timber production. In Louisiana, both Loblolly Pine (*Pinus taeda*) and Slash Pine (*Pinus elliotii*) plantations are common, depending on geographic location. Loblolly Pine is planted most often by industrial and non-industrial private landowners throughout the WGCP and EGCP for timber production due to its productivity and adaptability to a wide range of site conditions. Slash Pine is better suited for wetter site conditions and is usually grown in southwest Louisiana. Most pine plantations are managed similarly for production of various wood products. These include many types of paper and packing products, fuel wood pellets, utility poles and piling, structural lumber, and engineered wood products. Demand for these products over the last several decades have driven the expansion of pine plantations to replace many other habitat types on private lands across the state. Pine plantation management generally includes intensive site preparation, high planting densities, one or more herbicide treatments, and multiple thinnings. Stands are usually regenerated by clear-cut harvest and re-planting at a rotation age of 25-30 years.

While some species of wildlife utilize pine plantations, overall this habitat type is not as beneficial as other habitat types in the Gulf Coastal Plain such as more open, grassy Longleaf Pine and Shortleaf Pine savannas and woodlands that historically dominated the landscape. Pine plantations have less plant species diversity in both the forest canopy and understory as a result of single species planting, high stocking (dense shading), more intensive use of herbicides, and exclusion of prescribed fire. Species diversity and diverse habitat structure are important for numerous species of birds and other wildlife. Habitat quality in pine plantations can greatly be improved by a few modifications to management regimes. Implementing site specific herbicide prescriptions for site preparation and mid-rotation treatments can help maintain structure and plant diversity for wildlife while decreasing competition and controlling invasive species. Thinning at regular intervals and implementing prescribed burning programs on many of these sites will provide improved understory conditions for many wildlife species.



Current Extent and Status:

Pine plantations can be found throughout the Gulf Coastal Plain of Louisiana. In addition, some portions of the Macon Ridge have been afforested to this habitat type. Over the years, Farm Bill programs such as the CRP have incentivized the establishment of pine plantations as a soil conservation measure. This habitat type is also preferred by forest industry and non-industrial private landowners as a means to maximize commercial timber production and derive revenue from their lands. There are also numerous programs which cost-share management activities such as site preparation, tree planting, invasive species control, and prescribed burning in pine plantations for private landowners.



Pine Plantation SGCN (85)*	
Crustaceans (2)	
Flatwoods Digger	Fallicambarus oryktes
Pine Hills Digger	Fallicambarus dissitus
Non-crustacean Arthropods (21)	
Texas Brown Tarantula	Aphonopelma hentzi
American Bumble Bee	Bombus pensylvanicus

Florida Harvester Ant	Pogonomyrmex badius
Comanche Harvester Ant	Pogonomyrmex comanche
Wild Indigo Duskywing	Erynnis baptisiae
Cobweb Skipper	Hesperia metea
Dusted Skipper	Atrytonopsis hianna
Meske's Skipper	Hesperia meskei
Yucca Giant-Skipper	Megathymus yuccae
Strecker's Giant-Skipper	Megathymus streckeri
Falcate Orangetip	Anthocharis midea
Monarch	Danaus plexippus
Brou's Mallow Moth	Bagisara brouana
Little Metalmark	Calephelis virginiensis
Creole Pearly-eye	Lethe creola
Yellow Brachycercus Mayfly	Sparbarus flavus
Texas Emerald	Somatochlora margarita
Frosted Elfin	Callophrys irus
Georgia Satyr	Neonympha areolatus
Mottled Duskywing	Erynnis martialis
Dusky Roadside-Skipper	Amblyscirtes alternata
	•
Amphibians (9)	
Eastern Tiger Salamander	Ambystoma tigrinum tigrinum
Ornate Chorus Frog	Pseudacris ornata
Strecker's Chorus Frog	Pseudacris streckeri
Southern Crawfish Frog	Lithobates areolatus areolatus
Eastern Spadefoot	Scaphiopus holbrookii
Hurter's Spadefoot	Scaphiopus hurterii
Dusky Gopher Frog	Lithobates sevosus
Southern Toad	Anaxyrus terrestris
Gray Treefrog	Hyla versicolor
Reptiles (17)	
Gopher Tortoise	Gopherus polyphemus
Western Slender Glass Lizard	Ophisaurus attenuatus attenuatus
Eastern Glass Lizard	Ophisaurus ventralis
Western Chicken Turtle	Deirochelys reticularia miaria
Eastern Diamond-backed Rattlesnake	Crotalus adamanteus
Coal Skink	Plestiodon anthracinus
Northern Mole Kingsnake	Lampropeltis rhombomaculata
Black Pinesnake	Pituophis melanoleucus lodingi
Louisiana Pinesnake	Pituophis ruthveni
Pine Woods Littersnake	Rhadinaea flavilata

Southeastern Crowned Snake	Tantilla coronata
Harlequin Coralsnake	Micrurus fulvius
Eastern Hog-nosed Snake	Heterodon platirhinos
Timber Rattlesnake	Crotalus horridus
Six-lined Racerunner	Aspidoscelis sexlineata
Eastern Coachwhip	Coluber flagellum
Scarlet Kingsnake	Lampropeltis elapsoides
Birds (26)	
Northern Bobwhite	Colinus virginianus
Swallow-tailed Kite	Elanoides forficatus
White-tailed Kite	Elanus leucurus
Bald Eagle	Haliaeetus leucocephalus
American Woodcock	Scolopax minor
Common Ground-Dove	Columbina passerina
Greater Roadrunner	Geococcyx californianus
Chuck-will's-widow	Antrostomus carolinensis
Chimney Swift	Chaetura pelagica
Red-headed Woodpecker	Melanerpes erythrocephalus
Red-cockaded Woodpecker	Picoides borealis
Southeastern American Kestrel	Falco sparverius paulus
Loggerhead Shrike	Lanius ludovicianus
Brown-headed Nuthatch	Sitta pusilla
Sedge Wren	Cistothorus platensis
Prairie Warbler	Setophaga discolor
Bachman's Sparrow	Peucaea aestivalis
Field Sparrow	Spizella pusilla
Lark Sparrow	Chondestes grammacus
Grasshopper Sparrow	Ammodramus savannarum
Henslow's Sparrow	Ammodramus henslowii
Le Conte's Sparrow	Ammodramus leconteii
Nelson's Sparrow	Ammodramus nelsoni
Painted Bunting	Passerina ciris
Dickcissel	Spiza americana
Rusty Blackbird	Euphagus carolinus
Mammals (10)	
Southeastern Shrew	Sorex longirostris
Bachman's Fox Squirrel	Sciurus niger bachmani
Oak Ridge Pocket Gopher	Geomys breviceps breviceps
Baird's Pocket Gopher	Geomys breviceps sagittatus
Golden Mouse	Ochrotomys nuttalli

Eastern Harvest Mouse Reithrodontomys humulis
Louisiana Black Bear Ursus americanus luteolus
Long-tailed Weasel Mustela frenata
Eastern Spotted Skunk Spilogale putorius
Ringtail Bassariscus astutus

Habitat Research Needs/Conservation Actions:

- 1. Promote multiple-use management (wildlife and timber) within this habitat type.
- 2. Provide education/outreach opportunities to landowners on the benefits and methods of managing these habitat types for wildlife.
- 3. Promote site specific herbicide prescriptions for site preparation and mid-rotation treatments that can maintain structure and plant diversity for wildlife while decreasing competition and controlling invasive species.
- 4. Promote thinning at regular intervals followed by application of prescribed fire within these habitat types.
- 5. Promote federal/state incentive programs such as EQIP, CRP, CSP, Working Lands for Wildlife Program, Forest Productivity Program, and others that provide cost-share assistance for management activities in pine plantations.
- 6. Consider targeting areas at high risk of urban development with conservation easements to maintain these areas in working forestlands.

^{*}This SGCN list includes many species that would only be expected in high-quality, well-managed examples of Pine Plantation

11. River Basins

Louisiana has over 66,000 miles of rivers and streams, which support diverse assemblages of crustaceans, mussels, fishes, turtles, and other wildlife, including many SGCN. Many of Louisiana's most diverse and productive wildlife habitats are associated with, or maintained by, these waterbodies. Rivers and streams are also important for agriculture, transportation and stormwater drainage, and they provide a livelihood for trappers and fishermen. Many streams are used for recreation, including fishing, hunting, paddling, boating, swimming, wildlife watching and wildlife photography.

However, in our water-rich state, we sometimes take streams for granted. According to the EPA, 76% of Louisiana's rivers and streams are impaired, meaning that because of poor water quality, the streams do not support all of their intended uses. Designated uses may include recreation (e.g., swimming and boating), fish and wildlife propagation (e.g., fishing and fish consumption), drinking water supply, and irrigation. Furthermore, impaired water quality is a significant threat to fish and wildlife populations and their supporting habitats.



Figure 5.1. Major waterbodies and river basins of Louisiana

Threats to River Basins:

Threats to rivers and streams are similar between basins and include ten of the eleven 1st level threats identified by Salafsky et al. (2008). Detailed accounts of which threats apply to each

basin and to what extent, are presented in the individual basin treatments below. A brief discussion of each of the applicable 1st level threats is given here, as this information will be similar across basins.

- Residential/Commercial Development this includes direct impacts to riparian areas and wetlands by clearing, draining, and filling.
- Agriculture/Aquaculture –silvicultural activities that do not follow BMPs may directly impact riparian areas, and clearing or draining and filling of riparian or wetland areas may also directly impact river basins.
- Energy Production & Mining sand and gravel mining within river floodplains and within streambeds poses a direct threat to habitat for many SGCN, and can alter ecosystems.
- Transportation & Service Corridors clearing of land for such corridors may have watershed level impacts and may also lead to increased sedimentation of waterbodies, resulting in reduced water quality.
- Human Intrusion & Disturbance this includes the use of ORVs within streams, which negatively impacts habitats, water quality, and SGCN.
- Natural System Modification one of the biggest threats to our rivers and streams is hydromodification (e.g., dredging, forced drainage, flow alterations, sediment resuspension, and water withdrawals).
- Invasive Species the introduction and proliferation of numerous invasive plant and animal species has had negative impacts within most aquatic systems in Louisiana.
- Pollution as illustrated by the water quality information presented for each basin, pollution of rivers and streams affects all systems in the state and comes from many sources. These sources include but are not limited to: wastewater from residential and industrial sources, anthropogenic mercury, litter and illegal dumping, and sedimentation resulting from numerous human activities.
- Geological Events subsidence can lead to shifts in salinities within the coastal reaches of rivers and streams, in turn causing habitat shifts and reducing habitat suitability for SGCN.
- Climate Change & Severe Weather decreases in precipitation may result in reductions in freshwater input. Changes in the frequency and intensity of tropical storms may also lead to shifts in salinities and habitat composition within coastal portions of river basins.

Many of these threats result in reduced water quality. In turn, poor water quality adversely affects fish and other aquatic life inhabiting streams and rivers and also limits opportunities to enjoy these diverse natural resources.

General Research Needs/Conservation Actions:

The Louisiana Wildlife Action Plan identifies the following actions for the conservation of riverine and riparian systems, including those contained within the Natural and Scenic Rivers System:

- 1. Provide technical assistance to federal, state and local regulatory agencies, private landowners, and commercial/residential developers for the purposes of conserving stream habitat, riparian corridors and SGCN, as well as improving stream water quality and quantity.
- 2. Consult with federal, state, and local government and NGOs in the development and/or revision of BMPs for sand and gravel mining, water withdrawals, timber harvesting, stream bank stabilization, pesticide application, general construction, and stormwater runoff.
- 3. Collaborate with Southeast Aquatic Resources Partnership (SARP) to conserve aquatic resources.
- 4. Investigate the possibility of providing incentives to protect and restore riparian forest to provide habitat for SGCN and improve water quality.
- 5. Promote existing funding programs (e.g., USDA NRCS Farm Bill programs) that support re-establishment of forested/vegetated SMZs.
- 6. Continue efforts to conserve aquatic habitat and improve water quality through educational outreach and enforcement of Scenic Rivers laws and regulations.
- 7. Coordinate with enforcement agencies at all levels to prevent or ameliorate damage to aquatic systems, including Scenic Rivers.
- 8. Support and strengthen LDWF's Scenic Rivers program by conducting regular monitoring and surveying of system streams as well as contributing data, expertise, and, if appropriate, State Wildlife Grant funding for the development of Scenic River Management Plans and regulatory programs.
- 9. Preserve and restore riparian corridors for SGCN on existing conservation lands and private lands.
- 10. Conduct scientifically defensible stream assessments that characterize water quality, gradient, in-stream flow, substrate composition, in-stream habitat, and stressors to inform management and regulatory decisions by federal and state regulators, including the Scenic Rivers Program.
- 11. Partner in efforts to eradicate or control invasive exotic species known to adversely affect native flora and fauna, including SGCN.
- 12. Address non-point source pollution and loss of riparian habitat through collaboration with state and federal agencies, NGOs, and the public.
- 13. Use GIS to analyze information such as stream migration patterns, land use changes, broad scale stressors, climate variability, species and habitat distributions, and water quality and quantity to inform management and regulatory decision-making.
- 14. Promote oil spill prevention (Spill Prevention Control, SPC) regulations and natural resource response mechanisms (Natural Resource Damage Assessments, NRDA).
- 15. Work with the Louisiana Aquatic Nuisance Species Task Force (LANSTF) to identify and address threats related to invasive species.

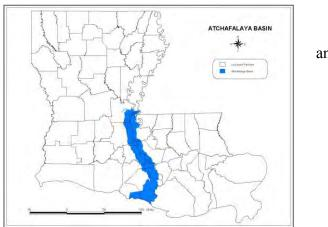
- 16. Develop partnerships with regulatory agencies to share data on habitat threats and to ensure compliance with existing regulations.
- 17. Continue LDWF involvement in the environmental review process of all river related projects. Identify potential impacts and recommend appropriate mitigation.
- 18. Prepare educational material on potential impacts of invasive species to the aquatic basins.
- 19. Develop programs to eliminate entanglement gear in all basins.
- 20. Encourage alternative bridge and culvert designs to lessen impacts to aquatic habitats and organisms.
- 21. Promote public awareness concerning soil erosion problems resulting from construction activities. Provide the public with contact information (e.g., hotline number) to report violations/problem sites.

a. Atchafalaya Basin

General Description:

The Atchafalaya Basin, at approximately 1 million acres, is the nation's largest river-swamp system (Demas et al. 2001), consisting primarily of Bottomland Hardwood Forest and Cypress-Tupelo-Blackgum Swamp. Located in south-central Louisiana, the system stretches from the river's origin near Simmesport to its terminus at the Atchafalaya Bay. It is contained on its east and west borders by flood protection levees. Water flow into the Atchafalava Basin is controlled at the Old River control structure, which diverts 30% of the combined Red and Mississippi River flow down through the Atchafalaya Basin (LDEQ 1993). A unique feature of the Atchafalaya Basin system is that it supplies sediment to the Atchafalaya and Wax Lake Deltas, which currently have the most significant accretion of land on the Louisiana coast (LCWCRTF 1993). Also contributing to land formation is the beneficial use of dredge material resulting from maintaining navigation channels. Much of this newly created land is contained within the 137,000 acre Atchafalaya Delta WMA, which consists primarily of tidal riverine Freshwater Marsh.

The Atchafalaya Basin has manly commercial uses including fishing, trapping, logging, oil and gas exploration production, nature tours, and limited shipping. Recreational activities include fishing, hunting, camping, bird watching, swimming, and boating. The Atchafalaya Basin contains a diversity of habitats, from Bottomland Hardwood Forests in the upper basin to coastal marshes, oyster reefs, and Vegetated Pioneer Emerging Delta in the lower portions of the basin. Much of the Atchafalaya Basin consists of public lands,



and

including Sherburne WMA, Atchafalaya NWR, and multiple USACE properties (e.g., Bayou des Ourses and Indian Bayou).

There are roughly 100 species of freshwater fishes (W. Kelso, personal communication), 22 species of mussels (Vidrine 1993), and ten species of crawfish (J. Walls, personal communication) found within the Atchafalaya Basin. For more information about this basin see the LDWF Inland Fisheries Management plan for the Atchafalava Basin (www.wlf.louisiana.gov/fishing/waterbodymanagement-plans-inland).

Water Quality:

The 2012 Water Quality Inventory Report (LDEQ 2012) indicated that only 50% of the 12 waterbody subsegments within the basin were fully supporting their designated use for fish and wildlife propagation. The causes of water quality issues in the other 50% of subsegments include: fecal coliform bacteria, suspended solids, mercury, turbidity, non-native aquatic invasive plants, and low concentration of dissolved oxygen.

Mollusks (2)	
Round Pearlshell	Glebula rotundata
Fawnsfoot	Truncilla donaciformis
Crustaceans (1)	<u>.</u>
Estuarine Ghost Shrimp	Lepidophthalmus louisianensis
Inland Fish (8)	
Pallid Sturgeon	Scaphirhynchus albus
Shovelnose Sturgeon	Scaphirhynchus platorynchus
Paddlefish	Polyodon spathula
American Eel	Anguilla rostrata
Shoal Chub	Macrhybopsis hyostoma
Bluehead Shiner	Pteronotropis hubbsi
Blue Sucker	Cycleptus elongatus
Saddleback Darter	Percina vigil
Marine Fish (14)	
Diamond Killifish	Adinia xenica
Saltmarsh Topminnow	Fundulus jenkinsi
Bayou Killifish	Fundulus pulvereus
Opossum Pipefish	Microphis brachyurus
Chain Pipefish	Syngnathus louisianae
Emerald Sleeper	Erotelis smaragdus
Frillfin Goby	Bathygobius soporator
Violet Goby	Gobioides broussonnetii
Broad Flounder	Paralichthys squamilentus
Southern Puffer	Sphoeroides nephelus
Large-scaled Spinycheek Sleeper	Eleotris amblyopsis
Lemon Shark	Negaprion brevirostris
Smalltooth Sawfish	Pristis pectinata
Tarpon	Megalops atlanticus
Reptiles (12)	
Loggerhead Sea Turtle	Caretta caretta
Green Sea Turtle	Chelonia mydas
Hawksbill Sea Turtle	Eretmochelys imbricata
Kemp's Ridley Sea Turtle	Lepidochelys kempii
Alligator Snapping Turtle	Macrochelys temminckii
Leatherback Sea Turtle	Dermochelys coriacea

Western Chicken Turtle	Deirochelys reticularia miaria
Mississippi Diamond-backed Terrapin	Malaclemys terrapin pileata
Ouachita Map Turtle	Graptemys ouachitensis ouachitensis
Razor-backed Musk Turtle	Sternotherus carinatus
Gulf Saltmarsh Snake	Nerodia clarkii clarkii
Southern Painted Turtle	Chrysemys dorsalis

Threats Affecting Basin:

The following table illustrates the threats identified for the Atchafalaya Basin and the scope and severity of those threats. Primary threats to this basin include natural system modification, which is largely related to changes in natural hydrology, as well as the negative impacts of invasive plants such as Common and Giant Salvinia.

Atchafalaya Basin Threats Assessmen	nt:		
1st Level Threat	Scope	Severity	Impact
Residential/Commercial Development	Small	Moderate	Low
Agriculture/Aquaculture	Restricted	Moderate	Low
Energy Production & Mining	Restricted	Moderate	Low
Transportation & Service Corridors	Small	Moderate	Low
Biological Resource Use	N/A	N/A	N/A
Human Intrusion/Disturbance	Small	Moderate	Low
Natural System Modification	Pervasive	Serious	High
Invasive & other Problematic Species	Pervasive	Serious	High
Pollution	Large	Moderate	Medium
Geological Events	Small	Slight	Low
Climate Change & Severe Weather	Restricted	Slight	Low
Overall Calculated Threat Impact: L	ow		

Basin Research Needs / Conservation Actions:

- 1. Restore historical flow regimes within the Atchafalaya Basin.
- 2. Work with LDEQ and USGS to increase monitoring of nutrient inputs and overall water quality within the Atchafalaya Basin.
- 3. Coordinate with Atchafalaya Basin Program (LDNR) and BTNEP to address threats to this basin.
- 4. Complete a comprehensive survey of oyster reef/hard bottom habitat acreage within the system.

HABITAT CONSERVATION

b. Barataria Basin

General Description:

The upper Barataria Basin was formed approximately 3,500-4,000 years ago as part of the Lafourche Delta complex. Encompassing approximately 300,000 acres, this basin is bordered on the north and east by the levees of the Mississippi River, which were constructed after the flood of 1927, on the west by Bayou Lafourche and the south by the Gulf of Mexico. The basin is mainly comprised of the following four terrestrial habitat types: agriculture/improved (primarily sugarcane), Bottomland Hardwood Forests, Cypress-Tupelo-Blackgum Swamps, and coastal marshes which range from fresh to



saltwater. Freshwater Floating Marsh is known from this basin and may occupy a substantial area. Freshwater input sources include local precipitation, minor inflow from the Greater Intracoastal Waterway (LaCoast 2005), and when possible, freshwater diverted from the Mississippi River at sites such as Davis Pond and Naomi freshwater diversions. Wetland loss due to coastal erosion is a major environmental issue affecting the basin, although many coastal restoration projects have been planned to address land loss in the area (CPRA 2012). LDWF properties in this basin include Pointe-aux-Chenes and Salvador WMAs and Elmer's Island Refuge. These sites are composed of Freshwater, Freshwater Floating, Intermediate, and Brackish Marshes that are threatened by subsidence and erosion from storms. This basin also includes Grand Isle, Elmer's Island, and Queen Bess Island, which is a highly productive island for colonial nesting waterbirds.

Approximately 60 species of freshwater fishes (W. Kelso, personal communication) and nine species of crawfish (J. Walls, personal communication) are found within the Barataria Basin. The basin supports many commercial activities ranging from sugarcane production and aquaculture to commercial fishing, trapping, logging, and oil and gas production. This basin is one of the most productive coastal Louisiana areas for commercial shrimp and oyster harvest. Recreational activities include fishing, hunting, bird watching, swimming, and boating.

For more information about this basin, see the LDWF Inland Fisheries management plan for the Barataria Basin (www.wlf.louisiana.gov/fishing/waterbody-management-plans-inland).

Water Quality:

The 2012 Water Quality Inventory Report (LDEQ 2012) indicated that 11% of the 27 water body subsegments within the basin fully support their designated use for fish and wildlife propagation. Causes of water quality issues include: nitrates and nitrites, non-native aquatic invasive plants, fecal coliform bacteria, low concentration of dissolved oxygen, dissolved and suspended solids, and turbidity. The suspected sources of these water quality problems include:

crop production, pastureland, urban runoff, septic tanks, spills, minor industrial point sources, petroleum activities, highway runoff, hydromodification, and dredging.

Barataria Basin SGCN (32)	
Mollusks (1)	
Round Pearlshell	Glebula rotundata
Crustaceans (4)	·
Beach Ghost Shrimp	Callichirus islagrande
Carolinian Ghost Shrimp	Callichirus major
Peppermint Shrimp	Lysmata wurdemanni
Estuarine Ghost Shrimp	Lepidophthalmus louisianensis
Inland Fish (3)	
Paddlefish	Polyodon spathula
American Eel	Anguilla rostrata
Alabama Shad	Alosa alabamae
Marine Fish (15)	
Diamond Killifish	Adinia xenica
Saltmarsh Topminnow	Fundulus jenkinsi
Bayou Killifish	Fundulus pulvereus
Dwarf Seahorse	Hippocampus zosterae
Opossum Pipefish	Microphis brachyurus
Chain Pipefish	Syngnathus louisianae
Lemon Shark	Negaprion brevirostris
Smalltooth Sawfish	Pristis pectinata
Tarpon	Megalops atlanticus
Large-scaled Spinycheek Sleeper	Eleotris amblyopsis
Emerald Sleeper	Erotelis smaragdus
Frillfin Goby	Bathygobius soporator
Violet Goby	Gobioides broussonnetii
Broad Flounder	Paralichthys squamilentus
Southern Puffer	Sphoeroides nephelus
Reptiles (9)	
Loggerhead Sea Turtle	Caretta caretta
Green Sea Turtle	Chelonia mydas
Hawksbill Sea Turtle	Eretmochelys imbricata
Kemp's Ridley Sea Turtle	Lepidochelys kempii
Alligator Snapping Turtle	Macrochelys temminckii
Leatherback Sea Turtle	Dermochelys coriacea

Mississippi Diamond-backed Terrapin	Malaclemys terrapin pileata
Gulf Saltmarsh Snake	Nerodia clarkii clarkii
Southern Painted Turtle	Chrysemys dorsalis

Threats Affecting Basin:

The following table illustrates the threats identified for the Barataria Basin and the scope and severity of those threats. Primary threats to this basin include changes to the natural hydrology of the system, negative impacts of invasive plants, and subsidence.

Barataria Basin Threats Assessment:	•		
1st Level Threat	Scope	Severity	Impact
Residential/Commercial Development	Restricted	Moderate	Low
Agriculture/Aquaculture	Restricted	Moderate	Low
Energy Production & Mining	Restricted	Serious	Medium
Transportation & Service Corridors	Restricted	Moderate	Low
Biological Resource Use	N/A	N/A	N/A
Human Intrusion/Disturbance	Small	Moderate	Low
Natural System Modification	Large	Serious	High
Invasive & other Problematic Species	Pervasive	Serious	High
Pollution	Pervasive	Moderate	Medium
Geological Events	Large	Serious	High
Climate Change & Severe Weather	Large	Moderate	Medium
Overall Calculated Threat Impact: M	ledium		

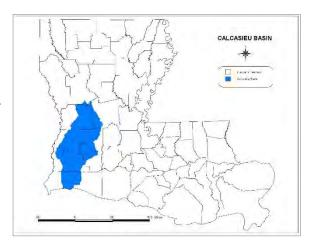
Basin Research Needs/Conservation Actions:

- 1. Maintain existing freshwater diversion canals from the Mississippi River into the Barataria Basin.
- 2. Inform other agencies (e.g., CPRA) and the public about the uniqueness of Freshwater Floating Marsh; protect such marshes from disturbance from canal development, and from input of nutrients and sediment.
- 3. Work with BTNEP and other partners to abate threats to this basin.
- 4. Promote coastal restoration and protection initiatives to maintain or enhance coastal marsh and Barrier Island habitat critical to SGCN.

c. Calcasieu Basin

General Description:

The Calcasieu Basin, located in southwest Louisiana, comprises approximately 4,105 square miles of drainage area and represents 8% of the area of the state. Headwaters of the river are found in the hills west of the city of Alexandria. Flow is in a southerly direction for about 215 miles to the Gulf of Mexico where it empties at a point 30 miles east of the Louisiana-Texas state line. From the upland hills with elevations ranging from 260-400 feet above mean sea level, the river flows through the Coastal Prairie and coastal marshes, which have an elevation ranging from one to two feet above mean sea level. The flood plains are extremely flat with



little relief and average two to three feet above mean sea level. The river flows through the following major lakes: Prien Lake, Moss Lake and Calcasieu Lake. Dominant features include Oxbow Lakes, natural levees, and the surrounding Pleistocene Uplands (Weston 1974). The city of Lake Charles lies in the southern portion of the basin and this area has been heavily industrialized by petro-chemical plants.

The Calcasieu River varies from a small fast flowing stream in the headwaters to a broad, sluggish estuary from the latitude of Lake Charles to its entrance into the Gulf of Mexico. Flows in the upper basin may range from a high of 180,000 cubic feet per second in the winter and spring to zero during the summer and fall. The lower portion of the river is subject to tidal variation. A semidiurnal tide extends 65 miles upstream and has mean tidal ranges of 1.7 feet at the river mouth and 0.7 foot at Lake Charles. An existing saltwater barrier across the Calcasieu River at Lake Charles divides the upper and lower basins and prevents saltwater intrusion from degrading this major source of irrigation for rice production. Navigation improvements have modified the Calcasieu from its mouth to approximately 52.6 river miles inland (Weston 1974).

Similar to other basins, saltwater intrusion and coastal land loss are significant threats to the southern portion of this basin, most notably the Brackish Marshes surrounding Calcasieu Lake. The dredging of the Calcasieu Ship Channel is the likely source behind a general increase in salinities in this area over the last half-century. Numerous water control structures have been constructed on bayous that connect Calcasieu Lake with surrounding marshes for salinity control, thereby decreasing ingress and egress opportunities for marine species which spend critical portions of their life history in coastal marshes. A variety of hydrologic restoration projects have been proposed for this area by the coastal restoration community in an attempt to address this threat (CPRA 2012).

Approximately 90 species of freshwater fishes (Maxwell 2012, LDWF unpublished data, B. Reed, personal communication), 30 species of mussels (Vidrine 1993), and 16 species of crawfish

(J. Walls, personal communication) are found within the Calcasieu Basin. At the southern terminus, Calcasieu Lake supports a small but viable commercial fishing industry, which includes the harvest of crabs, shrimp, and oysters. Unlike the estuarine area of most basins however, oyster harvests occur solely from public oyster areas (Calcasieu Lake) as no state-issued oyster leases exist within the basin. For more information about this basin, see the LDWF Inland Fisheries management plan for the Calcasieu River (www.wlf.louisiana.gov/fishing/waterbody-management-plans-inland).

Water Quality:

The 2012 Water Quality Inventory Report (LDEQ 2012) indicated that 31% of the 39 waterbody subsegments within the basin fully support their designated use for fish and wildlife propagation. The suspected causes for water quality problems include: metals, nutrients, fecal coliform bacteria, low concentration of dissolved oxygen, dissolved and suspended solids, turbidity, elevated levels of mercury, elevated water temperatures, and low pH. The suspected sources of the water quality problems include: home sewage systems, agriculture, silviculture, urban storm water runoff, and dredging.

Mollusks (7)		
Texas Pigtoe	Fusconaia askewi	
Round Pearlshell	Glebula rotundata	
Sandbank Pocketbook	Lampsilis satura	
Southern Hickorynut	Obovaria jacksoniana	
Louisiana Pigtoe	Pleurobema riddellii	
Southern Creekmussel	Strophitus subvexus	
Fawnsfoot	Truncilla donaciformis	
Crustaceans (8)		
Calcasieu Painted Crawfish	Orconectes blacki	
Pine Hills Digger	Fallicambarus dissitus	
Old Prairie Digger	Fallicambarus macneesei	
Calcasieu Creek Crawfish	Procambarus pentastylus	
Beach Ghost Shrimp	Callichirus islagrande	
Carolinian Ghost Shrimp	Callichirus major	
Peppermint Shrimp	Lysmata wurdemanni	
Estuarine Ghost Shrimp	Lepidophthalmus louisianensis	
Non-crustacean Arthropods (2)		
Yellow Brachycercus Mayfly	Brachycercus flavus	
Pitcher Plant Spiketail	Cordulegaster sarracenia	

Inland Fish (6)	
Paddlefish	Polyodon spathula
American Eel	Anguilla rostrata
Shoal Chub	Macrhybopsis hyostoma
Redspot Darter	Etheostoma artesiae
Gumbo Darter	Etheostoma thompsoni
Bigscale Logperch	Percina macrolepida
Marine Fish (10)	<u>.</u>
Diamond Killifish	Adinia xenica
Saltmarsh Topminnow	Fundulus jenkinsi
Bayou Killifish	Fundulus pulvereus
Opossum Pipefish	Microphis brachyurus
Chain Pipefish	Syngnathus louisianae
Large-scaled Spinycheek Sleeper	Eleotris amblyopsis
Frillfin Goby	Bathygobius soporator
Violet Goby	Gobioides broussonnetii
Broad Flounder	Paralichthys squamilentus
Southern Puffer	Sphoeroides nephelus
Amphibians (1)	
Gulf Coast Waterdog	Necturus beyeri
Reptiles (11)	<u>.</u>
Loggerhead Sea Turtle	Caretta caretta
Green Sea Turtle	Chelonia mydas
Hawksbill Sea Turtle	Eretmochelys imbricata
Kemp's Ridley Sea Turtle	Lepidochelys kempii
Alligator Snapping Turtle	Macrochelys temminckii
Leatherback Sea Turtle	Dermochelys coriacea
Sabine Map Turtle	Graptemys sabinensis
Western Chicken Turtle	Deirochelys reticularia miaria
Mississippi Diamond-backed Terrapin	Malaclemys terrapin pileata
Razor-backed Musk Turtle	Sternotherus carinatus
Gulf Saltmarsh Snake	Nerodia clarkii clarkii

Threats Affecting Basin:

The following table illustrates the threats identified for the Calcasieu Basin and the scope and severity of those threats. Among the primary threats to this basin are changes in the natural hydrology of the Calcasieu River, invasive plants, and pollution of many water bodies from multiple sources, including run-off from extensive agricultural lands.

Calcasieu Basin Threats Assessment:			
1st Level Threat	Scope	Severity	Impact
Residential/Commercial Development	Restricted	Serious	Medium
Agriculture/Aquaculture	Large	Serious	High
Energy Production & Mining	Restricted	Serious	Medium
Transportation & Service Corridors	Restricted	Serious	Medium
Biological Resource Use	N/A	N/A	N/A
Human Intrusion/Disturbance	Small	Moderate	Low
Natural System Modification	Large	Serious	High
Invasive & other Problematic Species	Pervasive	Serious	High
Pollution	Large	Serious	High
Geological Events	Restricted	Serious	Medium
Climate Change & Severe Weather	Restricted	Moderate	Low
Overall Calculated Threat Impact: High			

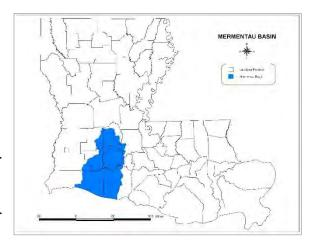
Basin Research Needs/Conservation Actions:

- 1. Support current initiatives and develop new programs that help reduce siltation and sedimentation, including the use of BMPs, throughout the Calcasieu Basin.
- 2. Support practical initiatives that will help address saltwater intrusion into and erosion of coastal marshes surrounding Calcasieu Lake while also allowing for adequate connectivity between the lake and marsh habitats.

d. Mermentau Basin

General Description:

The Mermentau Basin is located in the southwestern part of Louisiana and drains an area of approximately 6,730 square miles. This basin, located between the Vermilion-Teche and Calcasieu Basins, comprises a controlled system for the drainage of the Mermentau River and its tributaries. Catfish Point and Schooner Bayou Control Structures and Calcasieu and Leland Bowman Locks control the impoundment of winter runoff for irrigation use in the summertime and function to restrict inflow of waters from surrounding estuarine waters and the Gulf of Mexico (USACE 1998).



The basin is composed of three different and distinctive land forms which are arranged in broad bands from north to south. The northern part of the basin is a flatwoods area which gives way to an undulating landscape extending northward into the drainage basins of the Calcasieu and Red Rivers. To the south of the flatwoods area lies the Coastal Prairie region which extends from west, near Vinton, Louisiana (located in the Calcasieu Basin), to east, ending at Bayou Teche. This region is characterized by large expanses of flat grassland dissected by the numerous tributaries of the basin and dotted with "islands" of oak trees and other mixed hardwoods. The Coastal Prairie region, which is extensively cultivated, gives way to a band of marshland which extends along Louisiana's entire coastline. This marsh region is further subdivided into Freshwater Marsh, which borders the Coastal Prairie to the north, Intermediate and Brackish Marshes, and finally Salt Marsh which forms the coastline adjacent to the Gulf of Mexico and its bays (Domingue, Szabo & Assoc. Inc. 1975).

The lower portion of the basin is bounded on the east by Freshwater Bayou Channel, on the south by the Gulf of Mexico, on the west by Louisiana Highway 27, and on the north by the Gulf Intracoastal Waterway (GIWW). This portion of the basin contains about 450,000 acres of wetlands, consisting of 190,000 acres of Freshwater Marsh, 135,000 acres of Intermediate Marsh, and 101,000 acres of Brackish Marsh. A total of 104,380 acres of marsh converted to open water from 1932-2005, a loss of 19% of the historical wetlands in Mermentau Basin. This represents 9% of wetland loss in Louisiana over that time period (LaCoast 2005).

Approximately 75 species of freshwater fishes (Tulane 2008, LDWF unpublished data), 22 species of mussels (Vidrine 1993), and 13 species of crawfish (J. Walls, personal communication) are found within the Mermentau Basin.

Water Quality:

The 2012 Water Quality Inventory Report (LDEQ 2012) indicated that 11% of the 18 water body subsegments within the basin fully support their designated use for fish and wildlife propagation. Causes of water quality issues include: metals, nutrients, fecal coliform bacteria, low concentration of dissolved oxygen, pesticides, dissolved and suspended solids, sedimentation and siltation, and turbidity. The suspected sources of the water quality problems include: home sewage systems, agriculture, silviculture, urban stormwater runoff, and dredging.

Mermentau Basin SGCN (32)	
Mollusks (1)	
Round Pearlshell	Glebula rotundata
Crustaceans (5)	
Teche Painted Crawfish	Orconectes hathawayi
Old Prairie Digger	Fallicambarus macneesei
Carolinian Ghost Shrimp	Callichirus major
Peppermint Shrimp	Lysmata wurdemanni
Estuarine Ghost Shrimp	Lepidophthalmus louisianensis
Non-crustacean Arthropods (1)	
Yellow Brachycercus Mayfly	Brachycercus flavus
Inland Fish (3)	
Paddlefish	Polyodon spathula
American Eel	Anguilla rostrata
Gumbo Darter	Etheostoma thompsoni
Marine Fish (10)	
Diamond Killifish	Adinia xenica
Saltmarsh Topminnow	Fundulus jenkinsi
Bayou Killifish	Fundulus pulvereus
Opossum Pipefish	Microphis brachyurus
Chain Pipefish	Syngnathus louisianae
Large-scaled Spinycheek Sleeper	Eleotris amblyopsis
Frillfin Goby	Bathygobius soporator
Violet Goby	Gobioides broussonnetii
Broad Flounder	Paralichthys squamilentus
Southern Puffer	Sphoeroides nephelus
Amphibians (1)	
Gulf Coast Waterdog	Necturus beyeri

Reptiles (11)	
Loggerhead Sea Turtle	Caretta caretta
Green Sea Turtle	Chelonia mydas
Hawksbill Sea Turtle	Eretmochelys imbricata
Kemp's Ridley Sea Turtle	Lepidochelys kempii
Alligator Snapping Turtle	Macrochelys temminckii
Leatherback Sea Turtle	Dermochelys coriacea
Sabine Map Turtle	Graptemys sabinensis
Western Chicken Turtle	Deirochelys reticularia miaria
Mississippi Diamond-backed Terrapin	Malaclemys terrapin pileata
Razor-backed Musk Turtle	Sternotherus carinatus
Gulf Saltmarsh Snake	Nerodia clarkii clarkii

Threats Affecting Basin:

The following table illustrates the threats identified for the Mermentau Basin and the scope and severity of those threats. As with the neighboring Calcasieu Basin, two of the primary threats to this basin are invasive plants (e.g., Common and Giant Salvinia, Water Hyacinth, Hydrilla) and alterations to the natural hydrology of the system.

Mermentau Basin Threats Assessment:			
1st Level Threat	Scope	Severity	Impact
Residential/Commercial Development	Small	Slight	Low
Agriculture/Aquaculture	Pervasive	Serious	High
Energy Production & Mining	Small	Moderate	Low
Transportation & Service Corridors	Small	Moderate	Low
Biological Resource Use	N/A	N/A	N/A
Human Intrusion/Disturbance	Small	Moderate	Low
Natural System Modification	Pervasive	Serious	High
Invasive & other Problematic Species	Pervasive	Serious	High
Pollution	Pervasive	Serious	High
Geological Events	Large	Serious	High
Climate Change & Severe Weather	Restricted	Moderate	Low
Overall Calculated Threat Impact: High			

Basin Research Needs/Conservation Actions:

- 1. Partner with USDA NRCS to develop an initiative to improve water quality through conservation practices on working lands.
- 2. Partner with and support the Mississippi River Basin Initiative (www.la.nrcs.usda.gov/programs/MRBI/index.html) and the Gulf of Mexico Initiative

 $(\underline{www.la.nrcs.usda.gov/programs/GOMI/index.html})\ to\ address\ the\ causes\ of\ habitat\ impairment\ within\ the\ Mermentau\ Basin.$

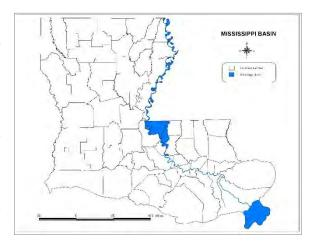
e. Mississippi Basin

General Description:

The portion of the Mississippi River which occurs in Louisiana is part of the Lower Mississippi Drainage Basin, which extends from Cairo, Illinois to Head-of-Passes at the Gulf of Mexico. Within Louisiana, the Mississippi Basin is comprised of the Mississippi River along with West Feliciana Parish, portions of East Feliciana Parish east of Redwood Creek, portions of East Baton Rouge Parish east of the Comite River and the city of Baton Rouge, and the Mississippi River delta. The river is completely leveed on its western side from the Arkansas line to Venice, Louisiana and on its eastern side from Baton Rouge to Venice.

The primary habitat types within the basin are Batture, Bottomland Hardwood Forests, and Sandbars. This basin also contains nearly all of the Southern Mesophytic Forest found in Louisiana. The delta is characterized by river channels with attendant channel banks, natural bayous, and manmade canals which are interspersed with Intermediate and Freshwater Marshes.

The Mississippi River contains at least 260 species of fish which comprises 25% of all fish species in North America (NPS 2004). Approximately 50 species of freshwater fishes (W.



Kelso, personal communication), three species of mussels (Vidrine 1993), and 13 species of crawfish (J. Walls, personal communication) are found within the Mississippi Basin in Louisiana.

Water Quality:

The 2012 Water Quality Inventory Report (LDEQ 2012) indicated that 43% of the 17 waterbody subsegments within the basin support their designated use for fish and wildlife propagation. Causes of water quality issues include: metals, nutrients, polychlorinated biphenyls (PCBs), hexachlorobenzene, fecal coliform bacteria, organic enrichment and low concentration of dissolved oxygen, oil and grease, non-native aquatic plants, and turbidity. The suspected sources of the water quality problems include: home sewage systems, agriculture, silviculture, urban storm water runoff, and dredging.

Mississippi Basin SGCN (67)	
Mollusks (13)	•
Butterfly	Ellipsaria lineolata
Elephant-ear	Elliptio crassidens
Ebonyshell	Fusconaia ebena
Round Pearlshell	Glebula rotundata

HABITAT CONSERVATION

Fatmucket White Heelsplitter Lasmignan complanata Southern Hickorynut Obovaria jacksoniana Pyramid Pigtoe Pleurobema rubrum Fat Pocketbook Potamilus capax Rabbitsfoot Quadrala cylindrica Southern Creekmussel Strophitus subvexus Fawnsfoot Truncilla donaciformis Crustaceans (5) Vernal Crawfish Procambarus viaeviridis Beach Ghost Shrimp Callichirus islagrande Carolinian Ghost Shrimp Lysmata wurdemanni Estuarine Ghost Shrimp Lepidophthalmus louisianensis Inland Fish (21) Pallid Sturgeon Scaphirhynchus albus Shovelnose Sturgeon Paddlefish Polyodon spathula American Eel Anguilla rostrata Alabama Shad Aloxa alabamae Central Stoneroller Campostoma anomalum Bluntface Shiner Cyprinella camura Steelool Shiner Cyprinella whipplei Sturgeon Chub Macrhybopsis meeki Bigeye Shiner Notropis boops Longjaw Minnow Notropis boops Chub Shiner Notropis chalybaeus Chub Shiner Notropis chalybaeus Chub Shiner Notropis potteri Blus Sucker Cycleptus elongatus Gulf Pipefish Syngnathus scovelli Redspot Darter Etheostoma caeruleum Bigscale Lopperch Percina vigil Marine Fish (15)	Plain Pocketbook	Lampsilis cardium
Southern Hickorynut Obovaria jacksoniana Pyramid Pigtoe Pleurobena rubrum Fat Pocketbook Potamilus capax Rabbitsfoot Quadrula cylindrica Southern Creekmussel Strophitus subverus Fawnsfoot Truncilla donaciformis Crustaceans (5) Vernal Crawfish Procambarus viaeviridis Beach Ghost Shrimp Callichirus islagrande Carolinian Ghost Shrimp Lepidophthalmus louisianensis Inland Fish (21) Pallid Sturgeon Scaphirhynchus albus Shovelnose Sturgeon Scaphirhynchus platorynchus Paddlefish Polyodon spathula American Eel Anguilla rostrata Alabama Shad Alosa alabamae Central Stoneroller Campostoma anomalum Bluntface Shiner Cyprinella camura Steelcolor Shiner Cyprinella whipplei Sturgeon Chub Macrhybopsis gelida Shoal Chub Macrhybopsis meeki Bigeye Shiner Notropis boops Longjaw Minnow Notropis amplamala Ironcolor Shiner Notropis chalybaeus Chub Shiner Notropis chalybaeus Chub Shiner Notropis chalybaeus Chub Shiner Syngnathus scovelli Blue Sucker Cycleptus elongatus Gulf Pipefish Syngnathus scovelli Redspot Darter Etheostoma caresiae Rainbow Darter Etheostoma carerolepida Saddleback Darter Percina vigil	Fatmucket	Lampsilis siliquoidea
Pyramid Pigtoe Peturobema rubrum Fat Pocketbook Polamilus capax Rabbitsfoot Quadrula cylindrica Southern Creekmussel Strophitus subvexus Fawnsfoot Truncilla donaciformis Crustaceans (5) Vernal Crawfish Procambarus viaeviridis Beach Ghost Shrimp Callichirus islagrande Carolinian Ghost Shrimp Lysmata wurdemanni Estuarine Ghost Shrimp Lepidophthalmus louisianensis Inland Fish (21) Pallid Sturgeon Scaphirhynchus albus Shovelnose Sturgeon Scaphirhynchus platorynchus Paddlefish Polyadin spathula American Eel Anguilla rostrata Alabama Shad Alosa alabamae Central Stoneroller Campostoma anomalum Blutface Shiner Cyprinella camura Steelcolor Shiner Cyprinella whipplei Sturgeon Chub Macrhybopsis gelida Shoal Chub Macrhybopsis hyostoma Sicklefin Chub Macrhybopsis hyostoma Sicklefin Chub Macrhybopsis hyostoma Ironcolor Shiner Notropis boops Longjaw Minnow Notropis amplamala Ironcolor Shiner Notropis potteri Blue Sucker Cycleptus elongatus Gulf Pipefish Syngnathus scovelli Redspot Darter Etheostoma areaculeum Bigscale Logperch Percina vigil	White Heelsplitter	Lasmigona complanata
Fat Pocketbook Potamilus capax Rabbitsfoot Quadrula cylindrica Southern Creekmussel Strophitus subvexus Fawnsfoot Truncilla donactformis Crustaceans (5) Vernal Crawfish Procambarus viaeviridis Beach Ghost Shrimp Callichirus islagrande Carolinian Ghost Shrimp Lepidophthalmus louisianensis Inland Fish (21) Pallid Sturgeon Scaphirhynchus albus Shovelnose Sturgeon Scaphirhynchus platorynchus Paddlefish Polyodon spathula American Eel Anguilla rostrata Alabama Shad Alosa alabamae Central Stoneroller Campostoma anomalum Bluntface Shiner Cyprinella camura Steelcolor Shiner Cyprinella whipplei Sturgeon Chub Macrhybopsis gelida Shoal Chub Macrhybopsis meeki Bigeye Shiner Notropis boops Longia Minnow Notropis amplamala Ironcolor Shiner Notropis chalybaeus Chub Shiner Notropis chalybaeus Chub Shiner Notropis chalybaeus Chub Shiner Syngnathus scovelli Redspot Darter Etheostoma artesiae Rainbow Darter Etheostoma careaeudum Bigscale Logperch Percina vigil	Southern Hickorynut	Obovaria jacksoniana
Rabbitsfoot Quadrula cylindrica Southern Creekmussel Strophitus subvexus Fawnsfoot Truncilla donaciformis Crustaceans (5) Vernal Crawfish Procambarus viaeviridis Beach Ghost Shrimp Callichirus islagrande Carolinian Ghost Shrimp Lysmata wurdemanni Estuarine Ghost Shrimp Lepidophthalmus louisianensis Inland Fish (21) Pallid Sturgeon Scaphirhynchus albus Shovelnose Sturgeon Scaphirhynchus platorynchus Paddlefish Polyodon spathula American Eel Anguilla rostrata Alabama Shad Alosa alabamae Central Stoneroller Campostoma anomalum Bluttace Shiner Cyprinella camura Steelcolor Shiner Cyprinella whipplei Sturgeon Chub Macrhybopsis gelida Shoal Chub Macrhybopsis meeki Bigeye Shiner Notropis boops Longjaw Minnow Notropis amplamala Ironcolor Shiner Notropis chalybaeus Chub Shiner Notropis chalybaeus Chub Shiner Notropis poteri Blue Sucker Cycleptus elongatus Gulf Pipefish Syngnathus scovelli Redspot Darter Etheostoma aresiae Rainbow Darter Etheostoma carearleum Bigscale Logperch Percina vigil	Pyramid Pigtoe	Pleurobema rubrum
Southern Creekmussel Fawnsfoot Truncilla donaciformis Crustaceans (5) Vernal Crawfish Beach Ghost Shrimp Callichirus islagrande Carolinian Ghost Shrimp Callichirus major Peppermint Shrimp Lysmata wurdemanni Estuarine Ghost Shrimp Lepidophthalmus louisianensis Inland Fish (21) Pallid Sturgeon Scaphirhynchus albus Shovelnose Sturgeon Scaphirhynchus platorynchus Paddlefish Polyodon spathula American Eel Anguilla rostrata Alabama Shad Alosa alabamae Central Stoneroller Campostoma anomalum Bluntface Shiner Cyprinella camura Steelcolor Shiner Cyprinella whipplei Sturgeon Chub Macrhybopsis gelida Shoal Chub Macrhybopsis hyostoma Sicklefin Chub Macrhybopsis meeki Bigeye Shiner Notropis bops Lepidophthalmus viaeviridis American Eel Anguilla rostrata Alosa alabamae Central Stoneroller Campostoma anomalum Bluntface Shiner Cyprinella camura Steelcolor Shiner Streelcolor Shiner Cyprinella whipplei Sturgeon Chub Macrhybopsis gelida Shoal Chub Macrhybopsis meeki Bigeye Shiner Notropis bops Longjaw Minnow Notropis amplamala Ironcolor Shiner Notropis chalybaeus Chub Shiner Notropis potteri Blue Sucker Cycleptus elongatus Gulf Pipefish Syngnathus scovelli Redspot Darter Etheostoma artesiae Etheostoma artesiae Baddleback Darter Percina nacrolepida Saddleback Darter	Fat Pocketbook	Potamilus capax
Fawnsfoot Crustaceans (5) Vernal Crawfish Beach Ghost Shrimp Callichirus islagrande Carolinian Ghost Shrimp Callichirus major Estuarine Ghost Shrimp Lepidophthalmus louisianensis Lepidophthalmus louisianensis Inland Fish (21) Pallid Sturgeon Scaphirhynchus albus Shovelnose Sturgeon Scaphirhynchus platorynchus Paddlefish Polyodon spathula Anerican Eel Anguilla rostrata Alabama Shad Alosa alabamae Central Stoneroller Campostoma anomalum Bluntface Shiner Cyprinella camura Steelcolor Shiner Cyprinella whipplei Sturgeon Chub Macrhybopsis gelida Shoal Chub Macrhybopsis meeki Bigeye Shiner Notropis boops Longjaw Minnow Notropis anplamala Ironcolor Shiner Notropis chalybaeus Chub Shiner Notropis potteri Blue Sucker Cycleptus elongatus Syngnathus scovelli Redspot Darter Etheostoma artesiae Bainbow Darter Etheostoma acaeruleum Bigscale Logperch Percina vigil	Rabbitsfoot	Quadrula cylindrica
Crustaceans (5) Vernal Crawfish Procambarus viaeviridis Beach Ghost Shrimp Callichirus islagrande Carolinian Ghost Shrimp Lysmata wurdemanni Estuarine Ghost Shrimp Lepidophthalmus louisianensis Inland Fish (21) Pallid Sturgeon Scaphirhynchus albus Shovelnose Sturgeon Scaphirhynchus platorynchus Paddefish Polyodon spathula American Eel Anguilla rostrata Alabama Shad Alosa alabamae Central Stoneroller Campostoma anomalum Bluntface Shiner Cyprinella camura Steelcolor Shiner Cyprinella whipplei Sturgeon Chub Macrhybopsis gelida Shoal Chub Macrhybopsis meeki Bigeye Shiner Notropis boops Longjaw Minnow Notropis anplamala Ironcolor Shiner Notropis chalybaeus Chub Shiner Notropis potteri Blue Sucker Cycleptus elongatus Gulf Pipefish Syngnathus scovelli Redspot Darter Etheostoma acaeruleum Bigscale Logperch Percina vigil	Southern Creekmussel	Strophitus subvexus
Vernal Crawfish Procambarus viaeviridis Beach Ghost Shrimp Callichirus islagrande Carolinian Ghost Shrimp Lysmata wurdemanni Estuarine Ghost Shrimp Lepidophthalmus louisianensis Inland Fish (21) Pallid Sturgeon Scaphirhynchus albus Shovelnose Sturgeon Scaphirhynchus platorynchus Paddlefish Polyodon spathula American Eel Anguilla rostrata Alabama Shad Alosa alabamae Central Stoneroller Campostoma anomalum Bluntface Shiner Cyprinella camura Steelcolor Shiner Cyprinella whipplei Sturgeon Chub Macrhybopsis gelida Shoal Chub Macrhybopsis meeki Bigeye Shiner Notropis boops Longjaw Minnow Notropis amplamala Ironcolor Shiner Notropis poteri Blue Sucker Cycleptus elongatus Gulf Pipefish Syngnathus scovelli Redspot Darter Etheostoma careuleum Bigscale Logperch Percina wigil	Fawnsfoot	Truncilla donaciformis
Vernal Crawfish Procambarus viaeviridis Beach Ghost Shrimp Callichirus islagrande Carolinian Ghost Shrimp Lysmata wurdemanni Estuarine Ghost Shrimp Lepidophthalmus louisianensis Inland Fish (21) Pallid Sturgeon Scaphirhynchus albus Shovelnose Sturgeon Scaphirhynchus platorynchus Paddlefish Polyodon spathula American Eel Anguilla rostrata Alabama Shad Alosa alabamae Central Stoneroller Campostoma anomalum Bluntface Shiner Cyprinella camura Steelcolor Shiner Cyprinella whipplei Sturgeon Chub Macrhybopsis gelida Shoal Chub Macrhybopsis meeki Bigeye Shiner Notropis boops Longjaw Minnow Notropis amplamala Ironcolor Shiner Notropis poteri Blue Sucker Cycleptus elongatus Gulf Pipefish Syngnathus scovelli Redspot Darter Etheostoma careuleum Bigscale Logperch Percina wigil		
Beach Ghost Shrimp Carolinian Ghost Shrimp Callichirus major Peppermint Shrimp Lysmata wurdemanni Estuarine Ghost Shrimp Lepidophthalmus louisianensis Inland Fish (21) Pallid Sturgeon Scaphirhynchus albus Shovelnose Sturgeon Scaphirhynchus platorynchus Paddlefish Polyodon spathula American Eel Anguilla rostrata Alabama Shad Alosa alabamae Central Stoneroller Campostoma anomalum Bluntface Shiner Cyprinella camura Steelcolor Shiner Cyprinella whipplei Sturgeon Chub Macrhybopsis gelida Shoal Chub Macrhybopsis hyostoma Sicklefin Chub Macrhybopsis meeki Bigeye Shiner Notropis boops Longjaw Minnow Notropis anplamala Ironcolor Shiner Notropis potteri Blue Sucker Cycleptus elongatus Gulf Pipefish Syngnathus scovelli Redspot Darter Etheostoma caeruleum Bigscale Logperch Percina wigil		•
Carolinian Ghost Shrimp Peppermint Shrimp Lysmata wurdemanni Estuarine Ghost Shrimp Lepidophthalmus louisianensis Inland Fish (21) Pallid Sturgeon Scaphirhynchus albus Shovelnose Sturgeon Scaphirhynchus platorynchus Paddlefish Polyodon spathula American Eel Anguilla rostrata Alabama Shad Alosa alabamae Central Stoneroller Campostoma anomalum Bluntface Shiner Cyprinella camura Steelcolor Shiner Cyprinella whipplei Sturgeon Chub Macrhybopsis gelida Shoal Chub Macrhybopsis meeki Bigeye Shiner Notropis boops Longjaw Minnow Notropis amplamala Ironcolor Shiner Notropis potteri Blue Sucker Cycleptus elongatus Gulf Pipefish Syngnathus scovelli Redspot Darter Etheostoma caeruleum Bigscale Logperch Percina wigil	Vernal Crawfish	Procambarus viaeviridis
Peppermint Shrimp Lepidophthalmus louisianensis Inland Fish (21) Pallid Sturgeon Scaphirhynchus albus Shovelnose Sturgeon Paddlefish Polyodon spathula American Eel Anguilla rostrata Alabama Shad Alosa alabamae Central Stoneroller Campostoma anomalum Bluntface Shiner Sturgeon Chub Macrhybopsis gelida Shoal Chub Macrhybopsis meeki Bigeye Shiner Notropis boops Longiaw Minnow Notropis amplamala Ironcolor Shiner Notropis poteri Blue Sucker Cycleptus elongatus Gulf Pipefish Syngnathus scovelli Redspot Darter Etheostoma caeruleum Bigscale Logperch Percina wigil	Beach Ghost Shrimp	Callichirus islagrande
Estuarine Ghost Shrimp Lepidophthalmus louisianensis Inland Fish (21) Pallid Sturgeon Scaphirhynchus albus Shovelnose Sturgeon Paddlefish American Eel Anguilla rostrata Alabama Shad Alosa alabamae Central Stoneroller Campostoma anomalum Bluntface Shiner Cyprinella camura Steelcolor Shiner Cyprinella whipplei Sturgeon Chub Macrhybopsis gelida Shoal Chub Macrhybopsis hyostoma Sicklefin Chub Macrhybopsis meeki Bigeye Shiner Longiaw Minnow Notropis boops Longiaw Minnow Notropis chalybaeus Chub Shiner Notropis poteri Blue Sucker Cycleptus elongatus Gulf Pipefish Syngnathus scovelli Redspot Darter Etheostoma caeruleum Bigscale Logperch Percina macrolepida Saddleback Darter Percina vigil	Carolinian Ghost Shrimp	Callichirus major
Inland Fish (21) Pallid Sturgeon Scaphirhynchus albus Shovelnose Sturgeon Scaphirhynchus platorynchus Paddlefish Polyodon spathula American Eel Anguilla rostrata Alabama Shad Alosa alabamae Central Stoneroller Campostoma anomalum Bluntface Shiner Cyprinella camura Steelcolor Shiner Cyprinella whipplei Sturgeon Chub Macrhybopsis gelida Shoal Chub Macrhybopsis meeki Bigeye Shiner Notropis boops Longjaw Minnow Notropis amplamala Ironcolor Shiner Notropis potteri Blue Sucker Cycleptus elongatus Gulf Pipefish Syngnathus scovelli Redspot Darter Etheostoma caeruleum Bigscale Logperch Percina vigil	Peppermint Shrimp	Lysmata wurdemanni
Pallid Sturgeon Scaphirhynchus albus Shovelnose Sturgeon Paddlefish Polyodon spathula American Eel Anguilla rostrata Alabama Shad Alosa alabamae Central Stoneroller Campostoma anomalum Bluntface Shiner Cyprinella camura Steelcolor Shiner Cyprinella whipplei Sturgeon Chub Macrhybopsis gelida Shoal Chub Macrhybopsis meeki Bigeye Shiner Notropis boops Longjaw Minnow Notropis amplamala Ironcolor Shiner Notropis potteri Blue Sucker Cycleptus elongatus Gulf Pipefish Syngnathus scovelli Redspot Darter Etheostoma caeruleum Bigscale Logperch Percina wigil	Estuarine Ghost Shrimp	Lepidophthalmus louisianensis
Pallid Sturgeon Scaphirhynchus albus Shovelnose Sturgeon Paddlefish Polyodon spathula American Eel Anguilla rostrata Alabama Shad Alosa alabamae Central Stoneroller Campostoma anomalum Bluntface Shiner Cyprinella camura Steelcolor Shiner Cyprinella whipplei Sturgeon Chub Macrhybopsis gelida Shoal Chub Macrhybopsis meeki Bigeye Shiner Notropis boops Longjaw Minnow Notropis amplamala Ironcolor Shiner Notropis potteri Blue Sucker Cycleptus elongatus Gulf Pipefish Syngnathus scovelli Redspot Darter Etheostoma caeruleum Bigscale Logperch Percina wigil		
Shovelnose Sturgeon Paddlefish Polyodon spathula American Eel Anguilla rostrata Alabama Shad Alosa alabamae Central Stoneroller Bluntface Shiner Steelcolor Shiner Cyprinella whipplei Sturgeon Chub Macrhybopsis gelida Shoal Chub Macrhybopsis hyostoma Sicklefin Chub Bigeye Shiner Notropis boops Longjaw Minnow Notropis amplamala Ironcolor Shiner Notropis potteri Blue Sucker Cycleptus elongatus Cyprinella value Macrhybopsis meeki Notropis potteri Blue Sucker Cycleptus elongatus Chub Shiner Redspot Darter Etheostoma caeruleum Bigscale Logperch Percina macrolepida Saddleback Darter Percina vigil	Inland Fish (21)	
Paddlefish Polyodon spathula American Eel Anguilla rostrata Alabama Shad Alosa alabamae Central Stoneroller Campostoma anomalum Bluntface Shiner Cyprinella camura Steelcolor Shiner Cyprinella whipplei Sturgeon Chub Macrhybopsis gelida Shoal Chub Macrhybopsis hyostoma Sicklefin Chub Macrhybopsis meeki Bigeye Shiner Notropis boops Longjaw Minnow Notropis amplamala Ironcolor Shiner Notropis chalybaeus Chub Shiner Notropis potteri Blue Sucker Cycleptus elongatus Gulf Pipefish Syngnathus scovelli Redspot Darter Etheostoma caeruleum Bigscale Logperch Percina macrolepida Saddleback Darter Percina vigil	Pallid Sturgeon	Scaphirhynchus albus
American Eel Anguilla rostrata Alabama Shad Alosa alabamae Central Stoneroller Campostoma anomalum Bluntface Shiner Cyprinella camura Steelcolor Shiner Cyprinella whipplei Sturgeon Chub Macrhybopsis gelida Shoal Chub Macrhybopsis hyostoma Sicklefin Chub Macrhybopsis meeki Bigeye Shiner Notropis boops Longjaw Minnow Notropis amplamala Ironcolor Shiner Notropis chalybaeus Chub Shiner Notropis potteri Blue Sucker Cycleptus elongatus Gulf Pipefish Syngnathus scovelli Redspot Darter Etheostoma artesiae Rainbow Darter Etheostoma caeruleum Bigscale Logperch Percina vigil	Shovelnose Sturgeon	Scaphirhynchus platorynchus
Alabama Shad Alosa alabamae Central Stoneroller Campostoma anomalum Bluntface Shiner Cyprinella camura Steelcolor Shiner Cyprinella whipplei Sturgeon Chub Macrhybopsis gelida Shoal Chub Macrhybopsis hyostoma Sicklefin Chub Macrhybopsis meeki Bigeye Shiner Notropis boops Longjaw Minnow Notropis amplamala Ironcolor Shiner Notropis chalybaeus Chub Shiner Notropis potteri Blue Sucker Cycleptus elongatus Gulf Pipefish Syngnathus scovelli Redspot Darter Etheostoma artesiae Rainbow Darter Bigscale Logperch Percina macrolepida Saddleback Darter Percina vigil	Paddlefish	Polyodon spathula
Central Stoneroller Bluntface Shiner Cyprinella camura Steelcolor Shiner Cyprinella whipplei Sturgeon Chub Macrhybopsis gelida Shoal Chub Macrhybopsis hyostoma Sicklefin Chub Macrhybopsis meeki Bigeye Shiner Notropis boops Longjaw Minnow Notropis amplamala Ironcolor Shiner Notropis chalybaeus Chub Shiner Notropis potteri Blue Sucker Cycleptus elongatus Gulf Pipefish Syngnathus scovelli Redspot Darter Etheostoma artesiae Rainbow Darter Bigscale Logperch Percina macrolepida Saddleback Darter Percina vigil	American Eel	Anguilla rostrata
Bluntface Shiner Steelcolor Shiner Cyprinella whipplei Sturgeon Chub Macrhybopsis gelida Shoal Chub Macrhybopsis hyostoma Sicklefin Chub Macrhybopsis meeki Bigeye Shiner Notropis boops Longjaw Minnow Ironcolor Shiner Notropis chalybaeus Chub Shiner Notropis potteri Blue Sucker Cycleptus elongatus Gulf Pipefish Syngnathus scovelli Redspot Darter Etheostoma artesiae Rainbow Darter Etheostoma caeruleum Bigscale Logperch Percina macrolepida Saddleback Darter Percina vigil	Alabama Shad	Alosa alabamae
Steelcolor Shiner Cyprinella whipplei Sturgeon Chub Macrhybopsis gelida Shoal Chub Macrhybopsis hyostoma Sicklefin Chub Macrhybopsis meeki Bigeye Shiner Notropis boops Longjaw Minnow Notropis amplamala Ironcolor Shiner Notropis chalybaeus Chub Shiner Notropis potteri Blue Sucker Cycleptus elongatus Gulf Pipefish Syngnathus scovelli Redspot Darter Etheostoma artesiae Rainbow Darter Etheostoma caeruleum Bigscale Logperch Percina macrolepida Saddleback Darter Percina vigil	Central Stoneroller	Campostoma anomalum
Sturgeon Chub Macrhybopsis gelida Shoal Chub Macrhybopsis hyostoma Sicklefin Chub Macrhybopsis meeki Bigeye Shiner Notropis boops Longjaw Minnow Notropis amplamala Ironcolor Shiner Notropis chalybaeus Chub Shiner Notropis potteri Blue Sucker Cycleptus elongatus Gulf Pipefish Syngnathus scovelli Redspot Darter Etheostoma artesiae Rainbow Darter Bigscale Logperch Percina macrolepida Saddleback Darter Percina vigil		Cyprinella camura
Shoal Chub Sicklefin Chub Macrhybopsis meeki Bigeye Shiner Longjaw Minnow Notropis amplamala Ironcolor Shiner Chub Shiner Notropis chalybaeus Chub Shiner Notropis potteri Blue Sucker Cycleptus elongatus Gulf Pipefish Syngnathus scovelli Redspot Darter Etheostoma artesiae Rainbow Darter Bigscale Logperch Percina macrolepida Saddleback Darter Percina vigil	Steelcolor Shiner	Cyprinella whipplei
Sicklefin Chub Bigeye Shiner Notropis boops Longjaw Minnow Notropis amplamala Ironcolor Shiner Notropis chalybaeus Chub Shiner Notropis potteri Blue Sucker Cycleptus elongatus Gulf Pipefish Syngnathus scovelli Redspot Darter Etheostoma artesiae Rainbow Darter Bigscale Logperch Percina macrolepida Saddleback Darter Percina vigil	Sturgeon Chub	Macrhybopsis gelida
Bigeye Shiner Longjaw Minnow Notropis amplamala Ironcolor Shiner Notropis chalybaeus Chub Shiner Notropis potteri Blue Sucker Cycleptus elongatus Gulf Pipefish Syngnathus scovelli Redspot Darter Etheostoma artesiae Rainbow Darter Etheostoma caeruleum Bigscale Logperch Percina macrolepida Saddleback Darter Percina vigil	Shoal Chub	Macrhybopsis hyostoma
Longjaw MinnowNotropis amplamalaIroncolor ShinerNotropis chalybaeusChub ShinerNotropis potteriBlue SuckerCycleptus elongatusGulf PipefishSyngnathus scovelliRedspot DarterEtheostoma artesiaeRainbow DarterEtheostoma caeruleumBigscale LogperchPercina macrolepidaSaddleback DarterPercina vigil	Sicklefin Chub	Macrhybopsis meeki
Ironcolor Shiner Chub Shiner Notropis potteri Blue Sucker Cycleptus elongatus Gulf Pipefish Syngnathus scovelli Redspot Darter Etheostoma artesiae Rainbow Darter Etheostoma caeruleum Bigscale Logperch Percina macrolepida Saddleback Darter Percina vigil	Bigeye Shiner	Notropis boops
Chub Shiner Blue Sucker Cycleptus elongatus Gulf Pipefish Syngnathus scovelli Redspot Darter Etheostoma artesiae Rainbow Darter Etheostoma caeruleum Bigscale Logperch Percina macrolepida Saddleback Darter Percina vigil	Longjaw Minnow	Notropis amplamala
Blue Sucker Cycleptus elongatus Gulf Pipefish Syngnathus scovelli Redspot Darter Etheostoma artesiae Rainbow Darter Etheostoma caeruleum Bigscale Logperch Percina macrolepida Saddleback Darter Percina vigil		Notropis chalybaeus
Gulf Pipefish Redspot Darter Etheostoma artesiae Rainbow Darter Etheostoma caeruleum Bigscale Logperch Percina macrolepida Saddleback Darter Percina vigil	Chub Shiner	Notropis potteri
Redspot Darter Rainbow Darter Etheostoma caeruleum Bigscale Logperch Percina macrolepida Saddleback Darter Percina vigil	Blue Sucker	Cycleptus elongatus
Rainbow Darter Bigscale Logperch Percina macrolepida Saddleback Darter Percina vigil	Gulf Pipefish	Syngnathus scovelli
Bigscale Logperch Saddleback Darter Percina macrolepida Percina vigil	Redspot Darter	Etheostoma artesiae
Saddleback Darter Percina vigil	Rainbow Darter	Etheostoma caeruleum
	Bigscale Logperch	Percina macrolepida
Marine Fish (15)	Saddleback Darter	Percina vigil
Marine Fish (15)		
	Marine Fish (15)	

Diamond Killifish	Adinia xenica
Saltmarsh Topminnow	Fundulus jenkinsi
Bayou Killifish	Fundulus pulvereus
Opossum Pipefish	Microphis brachyurus
Chain Pipefish	Syngnathus louisianae
Goliath Grouper	Epinephelus itajara
Large-scaled Spinycheek Sleeper	Eleotris amblyopsis
Frillfin Goby	Bathygobius soporator
Violet Goby	Gobioides broussonnetii
Broad Flounder	Paralichthys squamilentus
Southern Puffer	Sphoeroides nephelus
Lemon Shark	Negaprion brevirostris
Smalltooth Sawfish	Pristis pectinata
Tarpon	Megalops atlanticus
Dwarf Seahorse	Hippocampus zosterae
Reptiles (13)	
Loggerhead Sea Turtle	Caretta caretta
Green Sea Turtle	Chelonia mydas
Hawksbill Sea Turtle	Eretmochelys imbricata
Kemp's Ridley Sea Turtle	Lepidochelys kempii
Alligator Snapping Turtle	Macrochelys temminckii
Smooth Softshell	Apalone mutica
Leatherback Sea Turtle	Dermochelys coriacea
Western Chicken Turtle	Deirochelys reticularia miaria
Mississippi Diamond-backed Terrapin	Malaclemys terrapin pileata
Ouachita Map Turtle	Graptemys ouachitensis ouachitensis
Ouachita Map Turtle Razor-backed Musk Turtle	Graptemys ouachitensis ouachitensis Sternotherus carinatus
-	

Threats Affecting Basin:

The following table illustrates the threats identified for the Mississippi Basin and the scope and severity of those threats. Among the most serious threats to this basin are the impacts of invasive plants and animals, as well as modifications to the natural hydrology of the Mississippi River. Due to the high level of commercial use of the river, pollution is also a serious threat to water quality.

Mississippi Basin Threats Assessment:			
1st Level Threat	Scope	Severity	Impact
Residential/Commercial			
Development	Small	Moderate	Low
Agriculture/Aquaculture	Large	Moderate	Medium
Energy Production & Mining	Small	Moderate	Low
Transportation & Service Corridors	Large	Moderate	Medium
Biological Resource Use	N/A	N/A	N/A
Human Intrusion/Disturbance	Small	Moderate	Low
Natural System Modification	Pervasive	Extreme	Very High
Invasive & other Problematic			Very
Species	Pervasive	Extreme	High
Pollution	Large	Serious	High
Geological Events	Restricted	Moderate	Low
Climate Change & Severe Weather	Small	Serious	Low
Overall Calculated Threat Impact: High			

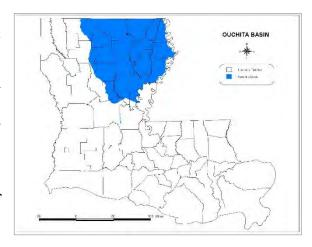
Basin Research Needs/Conservation Actions:

- 1. Develop a comprehensive biological survey methodology for the Mississippi River and its tributaries.
- 2. Explore the possibility of reconnecting the Mississippi River with portions of its floodplain by using controlled diversions, in order to restore the natural hydrology of forested wetlands.

f. Quachita Basin

General Description:

The Ouachita River system is the principal drainage for south Arkansas and northeast Louisiana, draining an approximate area of 26,000 square miles. The source of the river is in the Ouachita Mountains of west-central Arkansas, near the Oklahoma border. The river flows south through northeast Louisiana and joins with the Tensas River north of the town of Jonesville to form the Black River, which empties into the Red River. The total length of the river is 542 miles. In Louisiana, the Ouachita Basin covers 10,000 square miles of drainage area (LDEQ 1993) which mostly consists of rich alluvial plains cultivated in soybeans, cotton,



and corn. The northwest corner of the basin is cultivated in Loblolly Pine plantations. Bayou Bartholomew and Bayou D'Arbonne are the major tributaries of the Ouachita River. Bayou Bartholomew is home to one of the most diverse assemblages of freshwater mussels and fishes in Louisiana.

There are two lock and dams on the Ouachita River in Louisiana. The Jonesville and Columbia lock and dams were constructed by the USACE and opened to navigation in 1972. Each structure impounds a slack-water pool approximately 100 miles long. The Catahoula Diversion Channel and Control Structure and the Little River Closure Dam are located in the Jonesville Lock and Dam pool southwest of Jonesville. The diversion channel diverts flows from Catahoula Lake into Black River, downstream from the lock and dam. The control structure is used to regulate the flow entering the diversion channel from the lake. The closure dam is located on Little River. These features allow for regulation of stages in the lake to permit its continued use as a resting and feeding area for migratory waterfowl (USACE 1998).

Approximately 120 species of freshwater fishes (W. Kelso, personal communication), 49 species of mussels (Vidrine 1993), and 19 species of crawfish (J. Walls, personal communication) are found within the Ouachita Basin.

Water Quality:

The 2012 Water Quality Inventory Report (LDEQ 2012) indicated that 15% of the 60 water body subsegments within the basin fully support their designated use for fish and wildlife propagation. Causes of water quality issues include: metals, pesticides, nutrients, fecal coliform bacteria, organic enrichment and low concentration of dissolved oxygen, oil and grease, non-native aquatic plants, sedimentation/siltation, and turbidity. The suspected sources of the water quality problems include: home sewage systems, agriculture, silviculture, urban storm water runoff, surface mining, and dredging.

Ouachita Basin SGCN (61)	
Mollusks (23)	
Mucket	Actinonaias ligamentina
Western Fanshell	Cyprogenia aberti
Round Pearlshell	Glebula rotundata
Butterfly	Ellipsaria lineolata
Spike	Elliptio dilatata
Ebonyshell	Fusconaia ebena
Pink Mucket	Lampsilis abrupta
Sandbank Pocketbook	Lampsilis satura
Plain Pocketbook	Lampsilis cardium
Southern Pocketbook	Lampsilis ornata
Fatmucket	Lampsilis siliquoidea
White Heelsplitter	Lasmigona complanata
Black Sandshell	Ligumia recta
Southern Hickorynut	Obovaria jacksoniana
Hickorynut	Obovaria olivaria
Pyramid Pigtoe	Pleurobema rubrum
Fat Pocketbook	Potamilus capax
Ouachita Kidneyshell	Ptychobranchus occidentalis
Rabbitsfoot	Quadrula cylindrica
Monkeyface	Quadrula metanevra
Creeper	Strophitus undulatus
Fawnsfoot	Truncilla donaciformis
Silty Hornsnail	Pleurocera canaliculata
Crustaceans (4)	
Vernal Crawfish	Procambarus viaeviridis
Elegant Creek Crawfish	Procambarus elegans
Ouachita Fencing Crawfish	Faxonella creaseri
Pine Hills Digger	Fallicambarus dissitus
Non-crustacean Arthropods (10)	
Texas Emerald	Somatochlora margarita
Texas Forestfly	Amphinemura texana
Louisiana Needlefly	Leuctra szczytkoi
Little Dubiraphian Riffle Beetle	Dubiraphia parva
Yellow Brachycercus Mayfly	Brachycercus flavus
Schoolhouse Springs Net-spinning Caddisfly	Diplectrona rossi
Morse's Net-spinning Caddisfly	Cheumatopsyche morsei

Holzenthal's Philopotamid Caddisfly	Chimarra holzenthali
Ceraclean Caddisfly	Ceraclea spongillovorax
Schoolhouse Springs Purse Casemaker Caddisfly	Hydroptila ouachita
Inland Fish (17)	
Shovelnose Sturgeon	Scaphirhynchus platorynchus
Paddlefish	Polyodon spathula
American Eel	Anguilla rostrata
Central Stoneroller	Campostoma anomalum
Steelcolor Shiner	Cyprinella whipplei
Shoal Chub	Macrhybopsis hyostoma
Bigeye Shiner	Notropis boops
Ironcolor Shiner	Notropis chalybaeus
Bluehead Shiner	Pteronotropis hubbsi
Blue Sucker	Cycleptus elongatus
River Redhorse	Moxostoma carinatum
Western Sand Darter	Ammocrypta clara
Crystal Darter	Crystallaria asprella
Redspot Darter	Etheostoma artesiae
Channel Darter	Percina copelandi
Stargazing Darter	Percina uranidea
Saddleback Darter	Percina vigil
Amphibians (1)	
Red River Mudpuppy	Necturus louisianensis
Reptiles (6)	
Alligator Snapping Turtle	Macrochelys temminckii
Smooth Softshell	Apalone mutica
Western Chicken Turtle	Deirochelys reticularia miaria
Ouachita Map Turtle	Graptemys ouachitensis ouachitensis
Razor-backed Musk Turtle	Sternotherus carinatus
Southern Painted Turtle	Chrysemys dorsalis

Threats Affecting Basin:

The following table illustrates the threats identified for the Ouachita Basin and the scope and severity of those threats. Invasive species, including carp of several species and Common Salvinia, are one of the most pressing threats to this basin. As with most river systems in Louisiana, changes to natural hydrological regimes within this basin are of concern. Finally, due to the large amount of agricultural land within this basin, sedimentation and agricultural runoff impact many waterbodies.

Ouachita Basin Threats Assessment:				
1st Level Threat	Scope	Severity	Impact	
Residential/Commercial Development	Small	Moderate	Low	
Agriculture/Aquaculture	Large	Moderate	Medium	
Energy Production & Mining	Restricted	Serious	Medium	
Transportation & Service Corridors	Small	Moderate	Low	
Biological Resource Use	N/A	N/A	N/A	
Human Intrusion/Disturbance	Small	Moderate	Low	
Natural System Modification	Large	Serious	High	
Invasive & other Problematic Species	Pervasive	Serious	High	
Pollution	Pervasive	Serious	High	
Geological Events	Small	Slight	Low	
Climate Change & Severe Weather	Small	Serious	Low	
Overall Calculated Threat Impact: Medium				

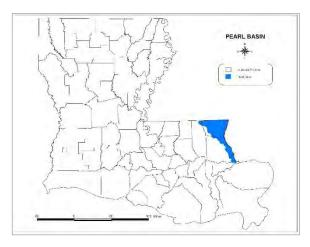
- 1. Improve partnerships with LDEQ, NRCS, TNC, LSU Co-op Extension Service, and others to share data on threats to this watershed and participate in the development of future strategies to abate these identified threats.
- 2. Partner with USDA NRCS to reduce impacts from agriculture sediments within the Ouachita Basin, particularly in Bayou Bonne Idee.
- 3. Address the impacts of adjacent agricultural practices on Bayou Bartholomew SGCN.
- 4. Address the impacts of habitat alteration and development on Bayou DeSiard.

g. Pearl Basin

General Description:

The Pearl Basin's drainage area covers about 7,800 square miles (Storm 2005) and lies within two states, Mississippi and Louisiana. Land use within the basin is predominately agriculture, including industrial timberland. Urbanization is steadily increasing as residents from the metropolitan area of New Orleans continue to immigrate into St. Tammany and Washington Parishes

The East Pearl River system is one of Louisiana and Mississippi's principal rivers, draining an area of 8,760 square miles. The river divides into two



distinct channels west of Picayune, Mississippi where the main stream is known as the West Pearl River. The East Pearl River is formed by a confluence of Hobolochitto Creek and Farrs Slough, and forms the boundary between Mississippi and Louisiana. The East Pearl River drains into Lake Borgne and eventually into the Mississippi Sound.

The Pearl Basin is among the most unaltered of all the state's basins; however, future development pressures and changes in land use practices could seriously degrade habitat in this basin. Main channel and side channel habitats throughout the basin are threatened by the operation of dams and creation of reservoirs. The headwater dam (Ross Barnett Reservoir) at Jackson, Mississippi has changed normal historic flow patterns in the lower Pearl Basin. Future proposals for new or expanded reservoirs could further compound the interruption of normal flow patterns to the river below such reservoirs, with unknown impacts to coastal species within the Lake Borgne/Mississippi Sound receiving waters. Degradation of other habitats (tributaries, backwaters, and swamps) has been less severe, primarily due to a lack of accessibility to most of these areas. Erosion and sedimentation, exacerbated by agricultural practices, are the prime contributors to non-point source pollution. Historic mining practices on the Pearl and Bogue Chitto Rivers have interfered with the spawning cycle of the Alabama Shad, as removal of sand and gravel has greatly reduced the available substrate necessary for reproduction.

The USACE project "Pearl River Navigation Channel" completed in the 1950's has had a lasting impact on the habitat of the basin. The placement of two low water sills and three navigation locks on the Pearl River have altered the historic migration routes and the overall life cycles of the Gulf Sturgeon. Other species affected include the Alabama Shad, which has experienced significant declines in the last century due to these structures blocking spawning routes, and the Paddlefish, whose spawning and rearing areas have been altered.

With the decline of commercial traffic in the 1970's, maintenance dredging was suspended, and the locks were placed in caretaker status. A request by local business interests in Slidell and

Bogalusa to reevaluate the economic and environmental feasibility of maintaining the locks and navigation channel was submitted to the USACE in the 1980's, and dredging of the river began in 1989. However, dredging was discontinued due to environmental concerns, and the project is currently awaiting concurrence from federal and state regulators before it will continue (USACE 1998).

Construction of Interstate-10 had an impact on the forested wetlands located along the Pearl River north of the highway. The ground-level sections of the highway act as a dam and have altered the natural hydrology and have substantially increased sedimentation in many areas, including within Pearl River WMA.

Approximately 100 species of freshwater fishes (W. Kelso, personal communication), 20 species of mussels (Vidrine 1993), and 15 species of crawfish (J. Walls, personal communication) are found within the Pearl Basin. For more information about this basin, see the LDWF Inland Fisheries management plan for the Pearl River (www.wlf.louisiana.gov/fishing/waterbody-management-plans-inland).

Water Quality:

The 2012 Water Quality Inventory Report (LDEQ 2012) indicated that 26% of the 23 water body subsegments within the basin fully support their designated use for fish and wildlife propagation. Causes of water quality issues include: metals, nutrients, fecal coliform bacteria, organic enrichment and low concentration of dissolved oxygen, low pH levels, and turbidity. The suspected sources of the water quality problems include: home sewage systems, agriculture (particularly pasturelands), silviculture, urban stormwater runoff, and surface mining.

Mollusks (14)		
Rayed Creekshell	Anodontoides radiatus	
Elephant-ear	Elliptio crassidens	
Ebonyshell	Fusconaia ebena	
Round Pearlshell	Glebula rotundata	
Southern Pocketbook	Lampsilis ornata	
White Heelsplitter	Lasmigona complanata	
Black Sandshell	Ligumia recta	
Southern Hickorynut	Obovaria jacksoniana	
Alabama Hickorynut	Obovaria unicolor	
Mississippi Pigtoe	Pleurobema beadleianum	
Inflated Heelsplitter	Potamilus inflatus	
Southern Creekmussel	Strophitus subvexus	
Fawnsfoot	Truncilla donaciformis	
Southern Rainbow	Villosa vibex	

Crustaceans (7)	
Flatnose Crawfish	Procambarus planirostris
Pearl Blackwater Crawfish	Procambarus penni
Pontchartrain Painted Crawfish	Orconectes hobbsi
Gulf Crawfish	Procambarus shermani
Ribbon Crawfish	Procambarus bivittatus
Flatwoods Digger	Fallicambarus oryktes
Estuarine Ghost Shrimp	Lepidophthalmus louisianensis
Non-crustacean Arthropods (2)	
Molson's Microcaddisfly	Hydroptila molsonae
Southern Snaketail	Ophiogomphus australis
Inland Fish (20)	
Gulf Sturgeon	Acipenser oxyrinchus desotoi
Paddlefish	Polyodon spathula
American Eel	Anguilla rostrata
Alabama Shad	Alosa alabamae
Clear Chub	Hybopsis winchelli
Shoal Chub	Macrhybopsis hyostoma
Longjaw Minnow	Notropis amplamala
Ironcolor Shiner	Notropis chalybaeus
Flagfin Shiner	Pteronotropis signipinnis
Bluenose Shiner	Pteronotropis welaka
Southeastern Blue Sucker	Cycleptus meridionalis
River Redhorse	Moxostoma carinatum
Frecklebelly Madtom	Noturus munitus
Crystal Darter	Crystallaria asprella
Redspot Darter	Etheostoma artesiae
Pearl Darter	Percina aurora
Channel Darter	Percina copelandi
Freckled Darter	Percina lenticula
Gulf Logperch	Percina suttkusi
Saddleback Darter	Percina vigil
Marine Fish (13)	
Diamond Killifish	Adinia xenica
Saltmarsh Topminnow	Fundulus jenkinsi
Bayou Killifish	Fundulus pulvereus
Opossum Pipefish	Microphis brachyurus
Chain Pipefish	Syngnathus louisianae

Frillfin Goby Bathygobius soporator Violet Goby Gobioides broussonnetii **Broad Flounder** Paralichthys squamilentus Southern Puffer Sphoeroides nephelus Large-scaled Spinycheek Sleeper Eleotris amblyopsis Lemon Shark Negaprion brevirostris Smalltooth Sawfish Pristis pectinata Tarpon Megalops atlanticus Amphibians (1) Gulf Coast Waterdog Necturus beyeri Reptiles (14) Loggerhead Sea Turtle Caretta caretta Green Sea Turtle Chelonia mydas Hawksbill Sea Turtle Eretmochelys imbricata Kemp's Ridley Sea Turtle Lepidochelys kempii Alligator Snapping Turtle Macrochelys temminckii Smooth Softshell Apalone mutica Leatherback Sea Turtle Dermochelys coriacea Ringed Map Turtle Graptemys oculifera Pearl River Map Turtle Graptemys pearlensis Mississippi Diamond-backed Terrapin Malaclemys terrapin pileata Stripe-necked Musk Turtle Sternotherus minor peltifer Razor-backed Musk Turtle Sternotherus carinatus Gulf Saltmarsh Snake Nerodia clarkii clarkii Common Watersnake Nerodia sipedon

Threats Affecting Basin:

The following table illustrates the threats identified for the Pearl Basin and the scope and severity of those threats. Although this basin is not as threatened as many other systems in Louisiana, there are still threats that need to be addressed. One of the primary threats to the Pearl Basin is the modification of the natural flow regime described above. Sedimentation associated with transportation infrastructure construction has also impacted water quality within this basin.

Pearl Basin Threats Assessment:				
1st Level Threat	Scope	Severity	Impact	
Residential/Commercial Development	Small	Moderate	Low	
Agriculture/Aquaculture	Large	Moderate	Medium	
Energy Production & Mining	Restricted	Moderate	Low	
Transportation & Service Corridors	Restricted	Moderate	Low	
Biological Resource Use	N/A	N/A	N/A	
Human Intrusion/Disturbance	Small	Moderate	Low	
Natural System Modification	Pervasive	Serious	High	
Invasive & other Problematic Species	Pervasive	Serious	High	
Pollution	Pervasive	Serious	High	
Geological Events	Small	Moderate	Low	
Climate Change & Severe Weather	Restricted	Moderate	Low	
Overall Calculated Threat Impact: Low				

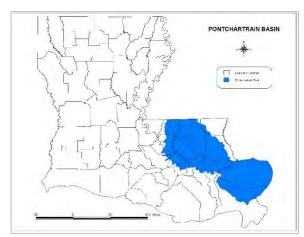
- 1. Coordinate with USACE, Mississippi Department of Wildlife, Fisheries, and Parks (MDWFP), Mississippi Department of Environmental Quality (MDEQ), LDEQ, USDA NRCS, TNC, and others to develop a comprehensive management strategy for the entire Pearl Basin, to include plans for restoring, to the extent possible, historic flow patterns in the lower Pearl River.
- 2. Work with LDEQ, the Lake Pontchartrain Basin Foundation (LPBF), TNC, and other partners to address water quality issues in the Pearl Basin.
- 3. Support establishing levee breaks or set-backs to develop or replenish backwater areas.

h. Pontchartrain Basin

General Description:

The Pontchartrain Basin is a 4,700 square mile watershed in southeast Louisiana and southwest Mississippi. The topography of the basin ranges from more than 300 feet above sea level in the rolling hills along the Louisiana and Mississippi state line to sea level throughout the coastal wetlands to more than 10 feet below sea level in some areas of New Orleans.

The northern half of the basin is commonly referred to as the Florida Parishes and contains all or portions of seven parishes: East Baton Rouge, East Feliciana, Livingston, St. Helena, St. Tammany, Tangipahoa, and Washington. Many rivers drain the Florida Parishes, introducing freshwater into Lakes Maurepas, Pontchartrain, and Borgne. The largest of these, the Pearl and Amite Rivers, have headwaters in Mississippi. The rivers of this basin have eroded and incised the uplands to form distinct river valleys. Lakes Maurepas, Pontchartrain, and Borgne form a shallow brackish receiving basin for freshwater from the Amite,



Tickfaw, Blind, Tangipahoa, Tchefuncte, and Pearl Rivers, as well as Bayou Lacombe and Bayou Bonfouca. Freshwater is also introduced through regional drainage and diversion canals, whereas salt water enters these lakes from the Gulf of Mexico via the Mississippi Sound, Mississippi River Gulf Outlet (MRGO), Chef Menteur Pass, and Rigolets Pass. The Mississippi River Deltaic Plain lies to the south of these lakes. The extreme eastern edge of the basin is bordered by thin ribbons of sand and marsh known as the Chandeleur Islands. These islands are the headland remnants of the St. Bernard delta of the Mississippi River, but have undergone extensive erosion through the years, most recently due to strong hurricanes such as Katrina, Gustav, and Isaac. These islands are of critical importance to a number of SGCN, including many species of birds.

Land use within this basin is varied, ranging from high-density urban areas that drain metropolitan Baton Rouge and New Orleans to rural pastures in the Florida Parishes. In 1995, the LPBF released a comprehensive management plan for the basin that details management strategies to address sewage and agricultural runoff, stormwater runoff, and saltwater intrusion/wetland loss. Additionally, numerous coastal restoration projects, including marsh creation and shoreline protection, have been proposed for this basin to address coastal wetland loss (CPRA 2012).

The Pontchartrain Basin contains some of the greatest aquatic species diversity in the state. Approximately 100 species of freshwater fishes (W. Kelso, personal communication), 35 species of mussels (Vidrine 1993), and 13 species of crawfish (J. Walls, personal communication) are found within the Pontchartrain Basin. Additionally, the Chandeleur Islands likely provide the only existing habitat in Louisiana for certain species of saltwater invertebrates and seagrasses. If erosion

continues and the islands are lost, SGCN such as Bay Scallops may be extirpated from Louisiana waters. For more information on this basin, see the LDWF Inland Fisheries management plan for the lower Ponchartrain Basin (www.wlf.louisiana.gov/fishing/waterbody-management-plans-inland).

Water Quality:

The 2012 Water Quality Inventory Report (LDEQ 2012) indicated that 31% of the 86 waterbody subsegments within the basin fully support their designated use for fish and wildlife propagation. The suspected causes of water quality issues include: metals, nutrients, fecal coliform bacteria, non-native aquatic plants, organic enrichment and low concentration of dissolved oxygen, oil and grease, dissolved and suspended solids, pH levels, sedimentation/siltation, elevated water temperatures, and turbidity. The suspected sources of the water quality problems include: home sewage systems, agriculture (particularly pasturelands), silviculture, urban development, urban storm water runoff, industry, and sand and gravel mining.

Pontchartrain Basin SGCN (64)	
Mollusks (16)	
Rayed Creekshell	Anodontoides radiatus
Elephant-ear	Elliptio crassidens
Round Pearlshell	Glebula rotundata
Southern Pocketbook	Lampsilis ornata
Southern Hickorynut	Obovaria jacksoniana
Alabama Hickorynut	Obovaria unicolor
Mississippi Pigtoe	Pleurobema beadleianum
Inflated Heelsplitter	Potamilus inflatus
Southern Creekmussel	Strophitus subvexus
Fawnsfoot	Truncilla donaciformis
Southern Rainbow	Villosa vibex
Bay Scallop	Argopecten irradians
Sawtooth Penshell	Atrina serrata
Half-Naked Penshell	Atrina seminuda
Channeled Whelk	Busycotypus canaliculatus
Lightning Whelk	Busycon sinistrum
Crustaceans (6)	
Flatnose Crawfish	Procambarus planirostris
Gulf Crawfish	Procambarus shermani
Ribbon Crawfish	Procambarus bivittatus
Pontchartrain Painted Crawfish	Orconectes hobbsi

Flatwoods Digger	Fallicambarus oryktes
Estuarine Ghost Shrimp	Lepidophthalmus louisianensis
Non-crustacean Arthropods (3)	
Hodges' Clubtail	Gomphus hodgesi
Southern Snaketail	Ophiogomphus australis
Molson's Microcaddisfly	Hydroptila molsonae
Inland Fish (12)	
Gulf Sturgeon	Acipenser oxyrinchus desotoi
Paddlefish	Polyodon spathula
American Eel	Anguilla rostrata
Alabama Shad	Alosa alabamae
Clear Chub	Hybopsis winchelli
Longjaw Minnow	Notropis amplamala
Ironcolor Shiner	Notropis chalybaeus
Flagfin Shiner	Pteronotropis signipinnis
River Redhorse	Moxostoma carinatum
Broadstripe Topminnow	Fundulus euryzonus
Gulf Logperch	Percina suttkusi
Saddleback Darter	Percina vigil
Marine Fish (14)	•
Diamond Killifish	Adinia xenica
Saltmarsh Topminnow	Fundulus jenkinsi
Bayou Killifish	Fundulus pulvereus
Dwarf Seahorse	Hippocampus zosterae
Opossum Pipefish	Microphis brachyurus
Chain Pipefish	Syngnathus louisianae
Frillfin Goby	Bathygobius soporator
Violet Goby	Gobioides broussonnetii
Broad Flounder	Paralichthys squamilentus
Southern Puffer	Sphoeroides nephelus
Large-scaled Spinycheek Sleeper	Eleotris amblyopsis
Lemon Shark	Negaprion brevirostris
Smalltooth Sawfish	Pristis pectinata
Tarpon	Megalops atlanticus

Amphibians (1) Gulf Coast Waterdog Necturus beyeri Reptiles (12) Loggerhead Sea Turtle Caretta caretta Green Sea Turtle Chelonia mydas Hawksbill Sea Turtle Eretmochelys imbricata Kemp's Ridley Sea Turtle Lepidochelys kempii Alligator Snapping Turtle Macrochelys temminckii Smooth Softshell Apalone mutica Leatherback Sea Turtle Dermochelys coriacea Mississippi Diamond-backed Terrapin Malaclemys terrapin pileata Razor-backed Musk Turtle Sternotherus carinatus Gulf Saltmarsh Snake Nerodia clarkii clarkii Southern Painted Turtle Chrysemys dorsalis Common Watersnake Nerodia sipedon

Threats Affecting Basin:

The following table illustrates the threats identified for the Pontchartrain Basin and the scope and severity of those threats.

Pontchartrain Basin Threats Assessment:			
1st Level Threat	Scope	Severity	Impact
Residential/Commercial Development	Restricted	Serious	Medium
Agriculture/Aquaculture	Large	Moderate	Medium
Energy Production & Mining	Large	Serious	High
Transportation & Service Corridors	Restricted	Serious	Medium
Biological Resource Use	N/A	N/A	N/A
Human Intrusion/Disturbance	Small	Moderate	Low
Natural System Modification	Pervasive	Serious	High
Invasive & other Problematic Species	Pervasive	Serious	High
Pollution	Large	Serious	High
Geological Events	Large	Serious	High
Climate Change & Severe Weather	Large	Moderate	Medium
Overall Calculated Threat Impact: Very High			

Basin Research Needs/Conservation Actions:

1. Develop a comprehensive stream survey methodology for the Pontchartrain Basin.

2. Work with LPBF and NRCS to promote conservation efforts within this basin and address water quality issues. Implement habitat conservation strategies presented in LPBF plan.

- 3. Complete a comprehensive inventory of marine invertebrates at the Chandeleur Islands.
- 4. Promote coastal restoration and protection initiatives to maintain or enhance coastal marsh and Barrier Island habitat critical to SGCN.

i. Red Basin

General Description:

The headwaters of the Red River begin in Curry County, New Mexico, and the river ends 1,360 miles downstream at the Mississippi River. The Red River watershed is 69,200 square miles (44,287,823 acres) (Ken Guidry, personal communication) and receives drainage from five states including New Mexico, Texas, Oklahoma, Arkansas, and Louisiana. The Red River drains approximately 7,760 square miles within Louisiana (USACE 1998).

RED BASIN

A STATE OF THE STATE

The Red River enters Louisiana from Arkansas in the northwest corner of the state and follows a

southeasterly course, passing through or forming the boundary of ten parishes, until it reaches its terminus at the Mississippi River. Shreveport and Alexandria are the principle cities located along the river. The Red River received its name from the high concentration of red soil present in the river following flood periods. Much of the basin is wooded, and significant agricultural lands are located within the Red River's historic floodplain.

Navigational improvements on the Red River began in the early part of the 19th century. The most recent improvements, part of the \$1.9 billion Red River Waterway Project (RRWP) authorized by Congress with the Rivers and Harbors Act of 1968, consisted of dredging a channel nine feet deep and 200 feet wide and adding a series of five lock and dam complexes to improve navigation from the Mississippi River to Shreveport. Other improvements within the RRWP consisted of developing a comprehensive plan for bank stabilization from the Denison Dam on the Texas/Oklahoma border to the Mississippi River.

Approximately 100 species of freshwater fishes (W. Kelso, personal communication), 36 species of mussels (Vidrine 1993), and 18 species of crawfish (J. Walls, personal communication) are found within the Red Basin.

Water Quality:

The 2012 Water Quality Inventory Report (LDEQ 2012) indicated that 23% of the 70 waterbody subsegments within the basin fully support their designated use for fish and wildlife propagation. Causes of water quality issues include: metals, nutrients, polychlorinated biphenyls (PCBs), fecal coliform bacteria, non-native aquatic plants, organic enrichment and low concentration of dissolved oxygen, dissolved and suspended solids, low pH levels, sedimentation/siltation, and turbidity. The suspected sources of the water quality problems include: silvicultural activities, crop production, pasture lands, home sewage systems, land development and urban runoff, channelization or dredging of streams, removal of riparian vegetation, and road construction

M. II(11)	
Mollusks (11)	Ellintia dilatata
Spike Tanag Pietes	Elliptio dilatata Fusconaia askewi
Texas Pigtoe	
Ebonyshell	Fusconaia ebena
Round Pearlshell	Glebula rotundata
Louisiana Pearlshell	Margaritifera hembeli
Southern Hickorynut	Obovaria jacksoniana
Pyramid Pigtoe	Pleurobema rubrum
Louisiana Pigtoe	Pleurobema riddellii
Southern Creekmussel	Strophitus subvexus
Creeper	Strophitus undulatus
Fawnsfoot	Truncilla donaciformis
Crustaceans (7)	
Kisatchie Painted Crawfish	Orconectes maletae
Twin Crawfish	Procambarus geminus
Javelin Crawfish	Procambarus jaculus
Pine Hills Digger	Fallicambarus dissitus
Sabine Fencing Crawfish	Faxonella beyeri
Ouachita Fencing Crawfish	Faxonella creaseri
Caddo Chimney Crawfish	Procambarus machardyi
Non-crustacean Arthropods (11)	
Texas Emerald	Somatochlora margarita
Texas Forestfly	Amphinemura texana
Louisiana Needlefly	Leuctra szczytkoi
Little Dubiraphian Riffle Beetle	Dubiraphia parva
Yellow Brachycercus Mayfly	Brachycercus flavus
Pitcher Plant Spiketail	Cordulegaster sarracenia
Schoolhouse Springs Net-spinning Caddisfly	Diplectrona rossi
Morse's Net-spinning Caddisfly	Cheumatopsyche morsei
Holzenthal's Philopotamid Caddisfly	Chimarra holzenthali
Ceraclean Caddisfly	Ceraclea spongillovorax
Schoolhouse Springs Purse Casemaker Caddisfly	Hydroptila ouachita
Inland Fish (15)	
Pallid Sturgeon	Scaphirhynchus albus
Shovelnose Sturgeon	Scaphirhynchus platorynchus

Paddlefish	Polyodon spathula
American Eel	Anguilla rostrata
Shoal Chub	Macrhybopsis hyostoma
Ironcolor Shiner	Notropis chalybaeus
Chub Shiner	Notropis potteri
Suckermouth Minnow	Phenacobius mirabilis
Bluehead Shiner	Pteronotropis hubbsi
Blue Sucker	Cycleptus elongatus
River Redhorse	Moxostoma carinatum
Western Sand Darter	Ammocrypta clara
Crystal Darter	Crystallaria asprella
Redspot Darter	Etheostoma artesiae
Saddleback Darter	Percina vigil
Amphibians (1)	
Red River Mudpuppy	Necturus louisianensis
Reptiles (6)	
Alligator Snapping Turtle	Macrochelys temminckii
Smooth Softshell	Apalone mutica
Western Chicken Turtle	Deirochelys reticularia miaria
Ouachita Map Turtle	Graptemys ouachitensis ouachitensis
Razor-backed Musk Turtle	Sternotherus carinatus
Southern Painted Turtle	Chrysemys dorsalis

Threats Affecting Basin:

The following table illustrates the threats identified for the Red Basin and the scope and severity of those threats. As with several other basins in Louisiana, invasive plants such as Hydrilla and Common Salvinia threaten the Red Basin in several ways. Also, the presence of significant agricultural lands within this basin has led to sedimentation issues within some waterbodies. Finally, changes to the natural flow regime of the Red River have caused impacts to both the system and SGCN that utilize it.

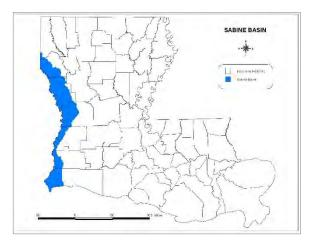
Red Basin Threats Assessment:				
1st Level Threat	Scope	Severity	Impact	
Residential/Commercial Development	Small	Moderate	Low	
Agriculture/Aquaculture	Large	Moderate	Medium	
Energy Production & Mining	Large	Serious	High	
Transportation & Service Corridors	Restricted	Moderate	Low	
Biological Resource Use	N/A	N/A	N/A	
Human Intrusion/Disturbance	Small	Moderate	Low	
Natural System Modification	Large	Serious	High	
Invasive & other Problematic Species	Pervasive	Serious	High	
Pollution	Pervasive	Serious	High	
Geological Events	Small	Slight	Low	
Climate Change & Severe Weather	Small	Slight	Low	
Overall Calculated Threat Impact: Medium				

- 1. Develop a comprehensive biological stream survey methodology for the Red Basin.
- 2. Conduct a detailed inventory of the Red River above Shreveport that focuses on habitats and SGCN.
- 3. Implement education, outreach, and cost-share programs with USDA NRCS and other partners to reduce sediments and nutrient loading within the Red Basin.

j. Sabine Basin

General Description:

The Sabine River arises in northern Hunt County and eastern Collin and Rockwall counties in north central Texas, and flows in an easterly direction to the Texas and Louisiana boundary near Logansport, Louisiana. The Sabine flows as boundary waters between the two states for some 270 river miles to the Gulf of Mexico, and drains an area of approximately 9,700 square miles, 7,190 square miles of which are above the Toledo Bend Reservoir (A.I.D. Associates 1981). Roughly 2,510 square miles of drainage are situated below the dam which is located at river mile 200. The entire basin drains 3,257 square miles within the state. The



Toledo Bend Reservoir was constructed in the 1960s and became operational in 1969. Operation of a hydroelectric plant on the Sabine River has affected water flows on the lower portions of the river since that time. However, as part of the Federal Energy Regulatory Commission (FERC) relicensing process in 2013, several new requirements were incorporated into plant operations. Intended to benefit fish and wildlife in the system, those new operating license requirements included eliminating hypo-limnetic releases, enabling passage of American Eels past the dam, and changes to generating schedules that will reduce impacts to fishes.

The northern and central portions of the basin are primarily wooded with scattered agricultural lands throughout. Most of the basin supports cultivated and ruderal pinelands, with the majority of hardwoods located along principle drainages. Along the coastal zone, almost all Freshwater Marsh was converted to Intermediate and Brackish Marsh by the late 1970s as a result of saltwater intrusion and increased tidal influence (LaCoast 2005). Within lower Sabine Lake, one of the largest unharvested oyster reefs in the world exists, estimated at ten square kilometers (Moore 2008; Nevins et al. 2014). This reef habitat has received extensive interest in recent years as the state of Texas and coastal protection/restoration advocates in Louisiana have pushed strongly for the continuance of a commercial harvest prohibition. To date, the Louisiana Wildlife and Fisheries Commission has resisted oyster industry requests to open the lake to commercial oyster harvest.

Approximately 100 species of freshwater fishes (Texas State University 2013), 33 species of mussels (Vidrine 1993), and 13 species of crawfish (J. Walls, personal communication) are found within the Sabine Basin. For more information on this basin, see the LDWF Inland Fisheries management plan for the Sabine River (www.wlf.louisiana.gov/fishing/waterbody-management-plans-inland).

Water Quality:

The 2012 Water Quality Inventory Report (LDEQ 2012) indicated that 63% of the 19 waterbody subsegments support their designated use for fish and wildlife propagation. Causes of

water quality issues include: mercury, fecal coliform bacteria, non-native aquatic plants, organic enrichment and low concentration of dissolved oxygen, and turbidity. The suspected sources of the water quality problems include: major industrial point sources, silvicultural activities, surface mining, agriculture, and urban runoff.

Sabine Basin SGCN (51)		
Mollusks (9)		
Texas Pigtoe	Fusconaia askewi	
Round Pearlshell	Glebula rotundata	
Sandbank Pocketbook	Lampsilis satura	
Southern Hickorynut	Obovaria jacksoniana	
Louisiana Pigtoe	Pleurobema riddellii	
Texas Heelsplitter	Potamilus amphichaenus	
Southern Creekmussel	Strophitus subvexus	
Creeper	Strophitus undulatus	
Fawnsfoot	Truncilla donaciformis	
Crustaceans (7)		
Calcasieu Painted Crawfish	Orconectes blacki	
Southwestern Creek Crawfish	Procambarus dupratzi	
Pine Hills Digger	Fallicambarus dissitus	
Beach Ghost Shrimp	Callichirus islagrande	
Carolinian Ghost Shrimp	Callichirus major	
Peppermint Shrimp	Lysmata wurdemanni	
Estuarine Ghost Shrimp	Lepidophthalmus louisianensis	
Non-crustacean Arthropods (1)		
Yellow Brachycercus Mayfly	Brachycercus flavus	
Inland Fish (10)	•	
Paddlefish	Polyodon spathula	
American Eel	Anguilla rostrata	
Shoal Chub	Macrhybopsis hyostoma	
Ironcolor Shiner	Notropis chalybaeus	
Suckermouth Minnow	Phenacobius mirabilis	
Blue Sucker	Cycleptus elongatus	
Western Sand Darter	Ammocrypta clara	
Redspot Darter	Etheostoma artesiae	
Gumbo Darter	Etheostoma thompsoni	
Bigscale Logperch	Percina macrolepida	

Marine Fish (11) Diamond Killifish Adinia xenica Saltmarsh Topminnow Fundulus jenkinsi Bayou Killifish Fundulus pulvereus Texas Pipefish Syngnathus texanus Opossum Pipefish Microphis brachyurus Chain Pipefish Syngnathus louisianae Large-scaled Spinycheek Sleeper Eleotris amblyopsis Frillfin Goby Bathygobius soporator Violet Goby Gobioides broussonnetii Broad Flounder Paralichthys squamilentus Southern Puffer Sphoeroides nephelus Amphibians (1) Gulf Coast Waterdog Necturus beyeri Reptiles (12) Loggerhead Sea Turtle Caretta caretta Green Sea Turtle Chelonia mydas Hawksbill Sea Turtle Eretmochelys imbricata Kemp's Ridley Sea Turtle Lepidochelys kempii Alligator Snapping Turtle Macrochelys temminckii Smooth Softshell Apalone mutica Leatherback Sea Turtle Dermochelys coriacea Western Chicken Turtle Deirochelys reticularia miaria Sabine Map Turtle Graptemys sabinensis Mississippi Diamond-backed Terrapin Malaclemys terrapin pileata Razor-backed Musk Turtle Sternotherus carinatus Gulf Saltmarsh Snake Nerodia clarkii clarkii

Threats Affecting Basin:

The following table illustrates the threats identified for the Sabine Basin and the scope and severity of those threats. As with many other systems in Louisiana, invasive species and changes to the natural hydrology pose the greatest threats within this basin. Also, as discussed above, historically there have been negative impacts from operation of the Toledo Bend dam, but recent changes in requirements may reduce those impacts.

Sabine Basin Threats Assessment:				
1st Level Threat	Scope	Severity	Impact	
Residential/Commercial Development	Small	Slight	Low	
Agriculture/Aquaculture	Large	Moderate	Medium	
Energy Production & Mining	Large	Serious	High	
Transportation & Service Corridors	Restricted	Moderate	Low	
Biological Resource Use	N/A	N/A	N/A	
Human Intrusion/Disturbance	Small	Moderate	Low	
Natural System Modification	Large	Extreme	High	
Invasive & other Problematic Species	Pervasive	Serious	High	
Pollution	Large	Moderate	Medium	
Geological Events	Small	Serious	Low	
Climate Change & Severe Weather	Restricted	Moderate	Low	
Overall Calculated Threat Impact: Medium				

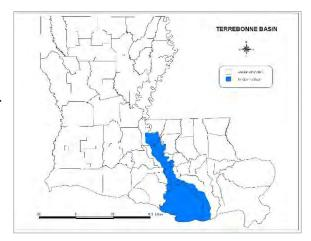
- 1. Support initiatives and programs that help reduce siltation and sedimentation throughout the Sabine Basin.
- 2. Continue LDWF participation in Sabine River Aquatic Resource Working Group to provide input to the Sabine River Authority (SRA) in regard to reducing impacts of power generation on fish and wildlife below Toledo Bend Dam.

k. Terrebonne Basin

General Description:

The Terrebonne Basin covers approximately 1,712,500 acres in south-central Louisiana (LCWRCTF 1993), bordered by Bayou Lafourche to the east, the Atchafalaya Basin floodway to the west, the Mississippi River to the north, and the Gulf of Mexico to the south. It includes all of Terrebonne Parish and parts of Lafourche, Assumption, St. Martin, St. Mary, Iberville, and Ascension Parishes.

The extreme northern portion of the basin is primarily agricultural lands which continue south along its eastern edge within the historic



floodplains of the Mississippi River and Bayou Lafourche. The western half of the basin consists of Bottomland Hardwood Forests and Cypress-Tupelo-Blackgum Swamps. The coastal zone consists of Freshwater, Freshwater Floating, and Intermediate Marshes inland, and Brackish and Salt Marshes near the bays and Gulf (LaCoast 2005). Approximately 729,000 acres of the Terrebonne Basin are wetlands, which consist of about 21% freshwater swamp and 79% marsh (LaCoast 2005). The two primary water sources that enter this system are rain water and flood water from the Atchafalaya River containing nutrient-rich sediments which inundate the southwestern coastal marshes (LaCoast 2005). As is the case in other basins, however, coastal land loss is a significant threat, and numerous projects have been proposed to address the issue (CPRA) 2012). The lower Terrebonne estuary is separated from the open Gulf by the Isles Dernieres and Timbalier barrier island chains. Water exchange with the Gulf of Mexico is accomplished through numerous tidal inlets and passes. The Barrier Islands of the Terrebonne Basin are considered some of the most rapidly deteriorating barrier shorelines in the United States. These islands, including the Isle Dernieres Barrier Islands Refuge and East Timbalier Island NWR, are critically important for multiple bird SGCN, which makes maintenance and restoration of these areas of the utmost importance. Many of these islands have received restoration/nourishment through state and federal projects, but will continue to need attention to remain emergent and buffer mainland marshes from the tidal processes of the Gulf. The southeastern coastal marshes are isolated from any type of riverine input and with high rates of subsidence, show the highest incidence of wetland loss within the basin.

Approximately 60 species of freshwater fishes (W. Kelso, personal communication), 12 species of mussels (Vidrine 1993), and ten species of crawfish (J. Walls, personal communication) are found within the Terrebonne Basin.

Water Quality:

The 2012 Water Quality Inventory Report (LDEQ 2012) indicated that 22% of the 58 waterbody subsegments within the basin fully support their designated use for fish and wildlife propagation. Causes of water quality issues include: metals, nutrients, fecal coliform bacteria, nonnative aquatic plants, organic enrichment and low concentration of dissolved oxygen, dissolved

and suspended solids, low pH levels, sedimentation/siltation, and turbidity. The suspected sources

of the water quality problems include: non-irrigated crop production, pasture land, urban runoff, hydromodification, combined sewers and unsewered areas, surface runoff, and spills.

Terrebonne Basin SGCN (32)	
Crustaceans (4)	
Beach Ghost Shrimp	Callichirus islagrande
Carolinian Ghost Shrimp	Callichirus major
Peppermint Shrimp	Lysmata wurdemanni
Estuarine Ghost Shrimp	Lepidophthalmus louisianensis
Inland Fish (2)	
Paddlefish	Polyodon spathula
American Eel	Anguilla rostrata
Marine Fish (15)	
Diamond Killifish	Adinia xenica
Saltmarsh Topminnow	Fundulus jenkinsi
Bayou Killifish	Fundulus pulvereus
Dwarf Seahorse	Hippocampus zosterae
Opossum Pipefish	Microphis brachyurus
Chain Pipefish	Syngnathus louisianae
Large-scaled Spinycheek Sleeper	Eleotris amblyopsis
Emerald Sleeper	Erotelis smaragdus
Frillfin Goby	Bathygobius soporator
Violet Goby	Gobioides broussonnetii
Broad Flounder	Paralichthys squamilentus
Southern Puffer	Sphoeroides nephelus
Lemon Shark	Negaprion brevirostris
Smalltooth Sawfish	Pristis pectinata
Tarpon	Megalops atlanticus
Reptiles (11)	
Loggerhead Sea Turtle	Caretta caretta
Green Sea Turtle	Chelonia mydas
Hawksbill Sea Turtle	Eretmochelys imbricata

Kemp's Ridley Sea Turtle	Lepidochelys kempii
Alligator Snapping Turtle	Macrochelys temminckii
Smooth Softshell	Apalone mutica
Leatherback Sea Turtle	Dermochelys coriacea
Mississippi Diamond-backed Terrapin	Malaclemys terrapin pileata
Razor-backed Musk Turtle	Sternotherus carinatus
Gulf Saltmarsh Snake	Nerodia clarkii clarkii
Southern Painted Turtle	Chrysemys dorsalis

Threats Affecting Basin:

The following table illustrates the threats identified for the Terrebonne Basin and the scope and severity of those threats. Subsidence is a major threat to this basin, and is of particular concern with regard to the important islands contained within Terrebonne Bay. As with many other basins, changes in natural hydrology and negative impacts of invasive plants are also among the primary threats.

Terrebonne Basin Threats Assessment:			
1st Level Threat	Scope	Severity	Impact
Residential/Commercial Development	Restricted	Moderate	Low
Agriculture/Aquaculture	Large	Moderate	Medium
Energy Production & Mining	Restricted	Serious	Medium
Transportation & Service Corridors	Restricted	Moderate	Low
Biological Resource Use	N/A	N/A	N/A
Human Intrusion/Disturbance	Small	Moderate	Low
Natural System Modification	Large	Serious	High
Invasive & other Problematic Species	Pervasive	Serious	High
Pollution	Pervasive	Moderate	Medium
Geological Events	Large	Serious	High
Climate Change & Severe Weather	Large	Moderate	Medium
Overall Calculated Threat Impact: High			

- 1. Restore historical flow regimes within the Terrebonne Basin.
- 2. Work with LDEQ and USGS to increase monitoring of nutrient inputs and overall water quality within the Terrebonne Basin.
- 3. Coordinate with the Atchafalaya Basin Program (LDNR) and BTNEP to abate identified threats from invasive flora and fauna to this basin.
- 4. Promote coastal restoration and protection initiatives to maintain or enhance coastal marsh and Barrier Island habitat critical to SGCN.

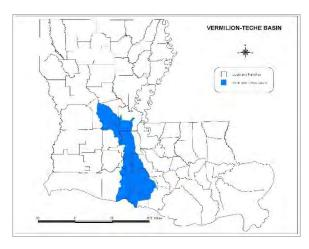
5. Conduct field inventory to determine the amount and condition of Freshwater Floating Marsh in this basin; publish results and educate agencies and the public about this unique marsh type.

6. Discourage river diversion projects that would introduce nutrients and sediment into Freshwater Floating Marshes.

I. Vermilion-Teche Basin

General Description:

The Vermilion-Teche Basin's drainage area covers approximately 4,047 square miles. Land-cover within the basin ranges from upland pine woodlands northwest of Alexandria and corn and soybean agriculture in the northern portion of the basin to rice and sugarcane in the central and southern basin. The coastal zone is primarily Freshwater Marsh from Bayou Cypremort east to LA Hwy 317. Intermediate and Brackish Marsh occupy all of the coastal zone west of Bayou Cypremort with small areas of Salt Marsh on Marsh Island WMA and Paul J. Rainey Wildlife Sanctuary.



Authorized by the Flood Control Act of 1966, supplemental freshwater from the Atchafalaya River upstream of Krotz Springs is diverted to the head of Bayou Teche at Port Barre. The supplemental freshwater is distributed among Bayou Teche, the Vermilion River, and the west side borrow pit along the Atchafalaya Basin protection levee for municipal, industrial, irrigation, and water-quality control uses (USACE 1998). Coastal land loss is a significant threat, most notably on Marsh Island, and numerous projects have been proposed to address this issue (CPRA 2012).

Approximately 60 species of freshwater fishes (W. Kelso, personal communication), 30 species of mussels (Vidrine 1993), and 17 species of crawfish (J. Walls, personal communication) are found within the Vermilion-Teche Basin. Many marine fish species exist within the southern portion of the basin supporting both commercial and recreational fishing industries. Commercial crabbing, shrimping and oystering occur both within the coastal bay system and in waters offshore of Marsh Island.

Water Quality:

The 2012 Water Quality Inventory Report (LDEQ 2012) indicated that 11% of the 44 waterbody subsegments within the basin fully support their designated use for fish and wildlife propagation. Causes of water quality issues include: metals, pesticides, nutrients, fecal coliform bacteria, non-native aquatic plants, organic enrichment and low concentration of dissolved oxygen, dissolved and suspended solids, sedimentation/siltation, and turbidity. The suspected sources of the water quality problems include: crop production, aquaculture, urban runoff, petroleum activities, hydromodification, surface mining, construction, and dredging.

Vermilion-Teche Basin SGCN (36)	
Mollusks (4)	
Round Pearlshell	Glebula rotundata
Louisiana Pearlshell	Margaritifera hembeli
Louisiana Pigtoe	Pleurobema riddellii
Fawnsfoot	Truncilla donaciformis
Crustaceans (5)	
Teche Painted Crawfish	Orconectes hathawayi
Javelin Crawfish	Procambarus jaculus
Old Prairie Digger	Fallicambarus macneesei
Peppermint Shrimp	Lysmata wurdemanni
Estuarine Ghost Shrimp	Lepidophthalmus louisianensis
Inland Fish (3)	<u> </u>
Paddlefish	Polyodon spathula
American Eel	Anguilla rostrata
Redspot Darter	Etheostoma artesiae
Marine Fish (14)	
Diamond Killifish	Adinia xenica
Saltmarsh Topminnow	Fundulus jenkinsi
Bayou Killifish	Fundulus pulvereus
Opossum Pipefish	Microphis brachyurus
Chain Pipefish	Syngnathus louisianae
Large-scaled Spinycheek Sleeper	Eleotris amblyopsis
Emerald Sleeper	Erotelis smaragdus
Frillfin Goby	Bathygobius soporator
Violet Goby	Gobioides broussonnetii
Broad Flounder	Paralichthys squamilentus
Southern Puffer	Sphoeroides nephelus
Lemon Shark	Negaprion brevirostris
Smalltooth Sawfish	Pristis pectinata
Tarpon	Megalops atlanticus
Reptiles (10)	
Loggerhead Sea Turtle	Caretta caretta
Green Sea Turtle	Chelonia mydas
Hawksbill Sea Turtle	Eretmochelys imbricata
Kemp's Ridley Sea Turtle	Lepidochelys kempii
Alligator Snapping Turtle	Macrochelys temminckii
Timbutor Shapping Turtic	mucroenceys termination

Leatherback Sea Turtle	Dermochelys coriacea
Western Chicken Turtle	Deirochelys reticularia miaria
Mississippi Diamond-backed Terrapin	Malaclemys terrapin pileata
Razor-backed Musk Turtle	Sternotherus carinatus
Gulf Saltmarsh Snake	Nerodia clarkii clarkii

Threats Affecting Basin:

The following table illustrates the threats identified for the Vermilion-Teche Basin and the scope and severity of those threats. Primary threats to the Vermilion-Teche Basin are similar to those of neighboring basins and include natural system modifications, invasive plants (e.g., Hydrilla and Common Salvinia), and sedimentation from agricultural lands.

Vermilion-Teche Basin Threats Assessment:			
1st Level Threat	Scope	Severity	Impact
Residential/Commercial Development	Restricted	Moderate	Low
Agriculture/Aquaculture	Large	Serious	High
Energy Production & Mining	Restricted	Moderate	Low
Transportation & Service Corridors	Restricted	Moderate	Low
Biological Resource Use	N/A	N/A	N/A
Human Intrusion/Disturbance	Small	Moderate	Low
Natural System Modification	Pervasive	Serious	High
Invasive & other Problematic Species	Pervasive	Serious	High
Pollution	Pervasive	Serious	High
Geological Events	Restricted	Serious	Medium
Climate Change & Severe Weather	Restricted	Moderate	Low
Overall Calculated Threat Impact: Medium			

- 1. Develop a comprehensive stream survey methodology for the Vermillion-Teche Basin.
- 2. Conduct a detailed inventory of the Vermillion-Teche Basin that focuses on habitats and SGCN.
- 3. Work with USDA NRCS to develop a watershed initiative to address water quality issues associated with agriculture and water management practices.
- 4. Promote methods to restore historical flow regimes within the Vermillion-Teche Basin.
- 5. Promote coastal restoration and protection initiatives to maintain or enhance coastal marsh habitat critical to marine SGCN.
- 6. Complete a comprehensive survey of oyster reef/hard bottom habitat acreage within the system.

HABITAT CONSERVATION

12. Marine Habitats

Synonyms: Coastal, Estuarine

General Description:

The following marine habitats are all submerged, primarily non-vegetated habitats and are described based on characteristics such as seafloor composition and the presence of seagrass beds. Although listed as "marine" habitats the following substrates, except State Territorial Open Water, can be found adjacent to all marsh types and across all salinity regimes; thus, it is the prevailing hydrology above these substrates that will determine the species using these habitats.

SGCN:

The table below lists SGCN for all of the following marine habitats combined.

Marine SGCN (39; All substrat	te types and open water)
Mollusks (5)	
Bay Scallop	Argopecten irradians
Sawtooth Penshell	Atrina serrata
Half-Naked Penshell	Atrina seminuda
Channeled Whelk	Busycotypus canaliculatus
Lightning Whelk	Busycon sinistrum
Crustaceans (4)	
Beach Ghost Shrimp	Callichirus islagrande
Carolinian Ghost Shrimp	Callichirus major
Peppermint Shrimp	Lysmata wurdemanni
Estuarine Ghost Shrimp	Lepidophthalmus louisianensis
Inland Fish (2)	·
Gulf Sturgeon	Acipenser oxyrinchus desotoi
American Eel	Anguilla rostrata
Marine Fish (18)	
Lemon Shark	Negaprion brevirostris
Smalltooth Sawfish	Pristis pectinata
Tarpon	Megalops atlanticus
Gold Brotula	Gunterichthys lonigpenis
Diamond Killifish	Adinia xenica
Saltmarsh Topminnow	Fundulus jenkinsi
Bayou Killifish	Fundulus pulvereus
Dwarf Seahorse	Hippocampus zosterae
Opossum Pipefish	Microphis brachyurus

Chain Pipefish Syngnathus louisianae Texas Pipefish Syngnathus texanus Goliath Grouper Epinephelus itajara Large-scaled Spinycheek Sleeper Eleotris amblyopsis Emerald Sleeper Erotelis smaragdus Frillfin Goby Bathygobius soporator Violet Goby Gobioides broussonnetii Broad Flounder Paralichthys squamilentus Southern Puffer Sphoeroides nephelus Reptiles (7) Loggerhead Sea Turtle Caretta caretta Green Sea Turtle Chelonia mydas Hawksbill Sea Turtle Eretmochelys imbricata Kemp's Ridley Sea Turtle Lepidochelys kempii Leatherback Sea Turtle Dermochelys coriacea Mississippi Diamond-backed Terrapin Malaclemys terrapin pileata Gulf Saltmarsh Snake Nerodia clarkii Mammals (3) West Indian Manatee Trichechus manatus Bottlenose Dolphin Tursiops truncatus Sperm Whale Physeter macrocephalus

Threats Affecting Habitats:

Marsh loss and associated changes in wetland, estuarine, and marine habitats have occurred at extraordinary rates across the Louisiana coast within the last 50 years, and such changes are expected to continue for the foreseeable future. Additionally, as human populations continue to utilize these areas for transportation, industry, commercial and recreational harvest of natural resources, and other uses, increased and new stresses will be placed on these environments.

General Marine Habitat Research Needs/Conservation Actions:

- 1. Initiate new research and monitoring projects for all marine habitats to identify their locations, assess their current condition and extent, and develop management recommendations.
- 2. Develop conservation plans for all marine habitats and incorporate BMPs for restoration activities into such plans.
- 3. Conduct additional research and monitoring to rigorously assess impacts of navigation and access canals.
- 4. Map distribution and community composition of SAV of all types to inform conservation and restoration.

- 5. Conduct basin-wide sampling of larval fishes to determine if SGCN are utilizing different habitats during different portions of their life cycle and determine the value of those habitats to those life cycle stages.
- 6. Estimate recruitment and retention rates of fishes within the estuaries before and after diversion influence.
- 7. Include additional monitoring before and after implementation of projects involving hydrological modifications. Those monitoring efforts should extend for an adequate duration to assess habitat changes associated with those hydrological changes. Before hydrologic projects are implemented, a system-wide model of the basin (above and below the proposed footprint of the project) should be developed which includes direct and indirect impacts to existing hydrologic flows and barriers (e.g., levees, floodgates, CWPPRA projects) in the system.
- 8. Optimize the statistical power of current biological and environmental sampling designs.
- 9. Develop and implement workshops in cooperation with partner agencies for identification of estuarine/marine species in life history stages when they inhabit estuarine/nearshore territorial sea waters in order to enhance data quality, and develop a species ID guide to marine SGCN to supplement these efforts.
- 10. Evaluate the distribution of existing sampling locations, especially with regard to habitat type, and develop and implement a process to ensure sampling coverage of habitats over time. Consider using Barataria Bay as a pilot study area for implementation.
- 11. Evaluate existing data to identify surrogate species for monitoring secretive species.
- 12. Work with university researchers to verify and monitor status of secretive species.
- 13. Use existing project review process to minimize impacts to marine habitats and SGCN, and require mitigation where applicable.
- 14. Through the authority of the Fish and Wildlife Coordination Act, LDWF will continue to provide recommendations to federal regulators aimed at preventing loss of and damage to wildlife resources from federally permitted activities that impound, divert, or otherwise control or modify waters of any stream or other body of water.
- 15. Review pre-permitted marsh management plans to determine their impacts and coordinate with LDNR and USFWS refuges to allow for tidal exchange.
- 16. Review proposed structures that require Coastal Use Permit (CUP) and USACE permits.
- 17. Support installation of low sill, raised berm, or other structure development on channel bottoms to slow salinity encroachment in estuarine areas where hypoxia is exacerbated by stratification.
- 18. Continue to work with state coastal zone regulators, as outlined in a 2005 MOU between LDNR and LDWF, to ensure that proposed water control structures are designed and operated in a manner that provide adequate aquatic organism ingress and egress.
- 19. Promote upstream BMPs in riparian zones to reduce nutrient loading and sedimentation in coastal waters
- 20. Manage man-made structures to mimic natural hydrologic systems. Conduct a review of established structures to ensure they are meeting permit requirements. Recommend appropriate changes as needed.
- 21. LDWF will continue to coordinate with federal and state regulators (i.e., USACE and LDNR) to ensure that authorizations for bulkheads are properly justified. Furthermore, when

- appropriate, LDWF will recommend alternatives to bulkheads that will not result in the loss of shallow-water spawning, rearing and foraging habitat.
- 22. In areas where there are local zoning laws, coordinate with local governments to identify alternative means of shoreline stabilization.
- 23. Support appropriate river diversion projects where sediment deposition in coastal marshes can be achieved and/or where there is a high likelihood of increase in coastal marsh biomass.
- 24. Support research to identify alternative diversion techniques where needed.
- 25. Support education of upstream agricultural and landscape users regarding the effects of fertilization runoff and its effects on the Gulf of Mexico and its estuaries.
- 26. Support development of methods to reduce discharge of excess nutrients into waters off coastal Louisiana, including floodplain management, freshwater diversions through wetlands, and regulatory measures for fertilizer users.

a. Soft Mud Bottom

General Description:

Soft Mud Bottoms are estuarine water bottoms dominated by fine, relatively unconsolidated sediments. In lower salinity regimes, these bottoms may be vegetated by Water Milfoils (Myriophyllum spp.), Bladderworts (Utricularia spp.), Widgeon Grass (Ruppia maritima), Southern Naiad (Najas guadalupensis), and other SAV. The presence of SAV provides additional structure, shelter, and food sources to the animals dependent upon these habitats. SAV is more likely to be abundant in smaller, sheltered areas of soft mud bottoms and less likely to be present or abundant in areas where wave action or other factors causing turbulence and turbidity are persistent.

Typically high in organic matter, soft mud bottoms also form a substrate that is suitable for easy burrowing. Animals may use this substrate both as a refuge from predators and as a food source. Productivity of animal biomass may be related to allochthonous or autochthonous sources, depending upon the productivity of SAV, adjacent marshes, and phytoplankton.

Soft mud bottoms of open lakes, bayous and bays tend to have higher levels of large predatory species (vertebrate and invertebrate) than do the more cryptic habitats of the soft mud bottoms of small ponds, marsh creeks, and similar habitats. Such habitats therefore provide a more suitable area as nursery grounds for postlarval or young juveniles. Predation within these cryptic habitats tends to be more from terrestrial sources (e.g., wading birds, shorebirds, and mammals) than in open-water habitats. One of the major issues associated with the ongoing changes to the geomorphology in the coastal zone is the loss of these cryptic habitats as waterbodies expand and merge into larger areas less suitable for nursery habitat.

- 1. Adopt coastal restoration strategies when developed/finalized.
- 2. Recommend maximum boat horsepower uses in particularly sensitive areas such as shallow SAV beds, and provide education about methods for boaters to reduce negative, unintentional impacts.
- 3. Establish marked channels or no wake zones in sensitive areas.
- 4. Improve zoning laws on the Northshore of Lake Pontchartrain to address water quality issues.
- 5. Generate greater public awareness of the importance of SAV.

b. Shell/Shell Hash Bottom

General Description:

Shell/Shell Hash Bottoms are estuarine water bottoms with significant coverage of mollusk shells. These bottoms have high potential for settlement of oysters, barnacles, or other invertebrate larvae that require hard substrates and also serve as shelter for many fish species, including several SGCN. These relatively hard substrates may reduce shoreline erosion along shallow, sloped shorelines, providing physical protection for the adjacent marshlands. They also may cause changes in currents, creating environments that are beneficial for many species of fish and invertebrates. In very low-salinity environments, relatively fewer species utilize shell as a settlement substrate, but the other values of the habitat remain.

Eastern Oysters (*Crassostrea virginica*) provide the majority of the shell substrate in Louisiana and are also a major commercial fishery resource. Mussels, barnacles, worms, fishes, and a variety of other animals are either found in increasing abundance around oyster reefs or are dependent upon these types of bottoms to survive. Other shell bottoms include Rangia Clam (*Rangia cuneata*) and mixed shell hash. Extensive Rangia beds are found in Lakes Maurepas and Pontchartrain, in the more northern areas of the Vermilion/East & West Cote Blanche/Atchafalaya bays, and in mid to northern Sabine Lake. A number of bivalve mollusk species can co-exist in a single area, providing a variety of food sources and substrates to the animal communities. Shell and shell hash bottoms tend to be more resistant to erosion than mud bottoms. They create relief to the bottom and modify tidal currents, especially near passes.

An assumption among fishery managers in the Gulf of Mexico is that estuarine hard bottoms support more diverse, complex communities than adjacent soft bottoms. This assumption has prompted an increase in low profile artificial reefs.

- 1. Identify activity windows appropriate for resource extraction to minimize impacts to wildlife. Use existing process of project reviews to identify issues during pre-application meetings.
- 2. Develop shell budget models to help better manage the volume of shell removed during commercial harvest activities.
- 3. Prior to large investments and efforts to create and restore historical shell reefs, acquire a better understanding of the real value and functionality of these hard bottom habitats to aquatic species.

c. Hard Mud/Clay Bottom

General Description:

Hard Mud/Clay Bottoms are estuarine and territorial seawater bottoms dominated by fine or coarse sediments, often relatively low in organic matter. These habitat types are often widely represented in larger lakes and bays, especially in areas where the sediments of the surrounding marshes are dominated by mineral materials, and are typically remnants of eroded or submerged shorelines. Productivity in these areas tends to be derived from terrestrial (marshland) allochthonous sources and phytoplankton.

- 1. Use existing project review process to document miles of Hard Mud/Clay Bottoms impacted, and coordinate with partners to assure proper mitigation.
- 2. Determine the value of this substrate type to marine SGCN fishes.

d. Sandy Bottom

General Description:

Sandy Bottoms are estuarine and seawater bottoms dominated by coarse sediments, often relatively low in organic matter. These habitats are usually maintained by relatively high energy influences (waves, currents, etc.) that remove or prevent the deposition of finer sediment fractions. As such, there is a continuum of sediment types ranging from nearly pure sand to silt or clay bottoms with a relatively small fraction of sand. High energy sand bottoms are limited to the foreshore environments of Barrier Islands, and to a lesser extent, to beaches of the Chenier plain. They are also often found in association with Marine Seagrass Beds at the Chandeleur Islands. Other sandy bottoms may be found in submerged sandbars, remnants of former Barrier Islands, and offshore shoals. High-energy beaches are nursery areas for a unique suite of marine organisms, including the Florida Pompano (*Trachinotus carolinus*), Gulf Kingfish (*Menticirrhus littoralis*) and Broad Flounder (*Paralichthys squamilentus*).

Habitat Research Needs/Conservation Actions:

1. Support the Barrier Island Comprehensive Monitoring program (BICM) with CPRA and promote barrier shoreline restoration projects through partnerships with CWWPRA and other coastal restoration organizations.

e. State Territorial Open Water

General Description:

This comprises all open waters from the beach shoreline to the limit of state jurisdiction. Habitats range from sandy beaches and shoals in relatively high-energy environments to soft mud bottoms in low-energy environments. Oyster reef environments are found in the central area of the state offshore of Marsh Island, one of the few areas where significant offshore oyster reefs occur in the eastern United States. Generally, moderate slopes prevail from the beachline outward, but very steep bottom slopes are found near the mouth of the Mississippi River. Conversely, very shallow slopes are found in the area between Vermilion Bay and Caillou Bay.

Salinities vary widely by location and by season. Near-freshwater conditions may be found near the mouths of the major rivers in high-water conditions, especially during the spring, whereas salinities above 30 ppt may be regularly found in the waters along the Chandeleur and Timbalier Islands. Other areas of the state may have similarly high salinities in years with drier conditions.

- 1. Fill data gaps regarding status of species and habitats in existing open water areas.
- 2. Develop a better understanding of potential future impacts of mariculture, Liquid Natural Gas (LNG) development, and other industrial impacts in this habitat.
- 3. Continue with coastal research and monitoring to increase our understanding of the processes of hypoxia and anoxia development and their effects on vertebrate and invertebrate species populations and movements.

This Page Intentionally Left Blank

CHAPTER 6. INVASIVE SPECIES

Invasive species are one of the most widespread and serious threats to Species of Greatest Conservation Need (SGCN) and their habitats in Louisiana. Furthermore, the threat of invasive species continues to expand spatially and taxonomically, and is, perhaps, a threat that may be best addressed by private landowners and managers. Therefore, during the 2015 revision of the Louisiana Wildlife Action Plan (WAP), a more comprehensive approach to this issue was taken. This chapter will raise public awareness of this pervasive threat to Louisiana's wildlife resources and natural communities and will spur increased action. A list of invasive species that are known to occur or have the potential to occur within the next 10 years in Louisiana can be found in this chapter. In addition, we also present information on those invasive species that pose the greatest threat to SGCN and their habitats.

A. The Invasive Species Problem

Important distinctions must be made between two closely related and oftentimes confusing terms in invasion biology, namely "exotic" and "invasive." These terms are discussed in detail in Mack et al. (2000) and McGlynn (1999), but will be defined in simple terms here. Exotic species, also known as alien, introduced, or non-native species, are simply those transferred to a new geographic location previously unoccupied by that species. Such transfer might occur through natural means (e.g., high winds, flooding, etc) or through anthropogenic means (e.g., movement of nursery stock, intentional stocking, etc.). No matter the means, exotic species that are introduced have a roughly 10% chance of success in their new range (Mack et al. 2000). A clear dichotomy exists between exotic species intentionally introduced and those accidentally introduced. The vast majority of vertebrates, especially fish, mammals, and birds, have been intentionally introduced, usually for game or aesthetic reasons, and, occasionally, at a great expense to our native organisms (Enserink 1999). However, with the exception of biological control agents, very few intentional introductions of invertebrates have occurred.

The term "exotic" alone should not necessarily connote negative impacts to ecosystems. For example, exotic plant and animal species also include a large number of organisms found in zoos, aquariums, arboretums, and botanical gardens, as well as many species sold at pet stores and nurseries. When cared for responsibly, these flora and fauna should not cause any detrimental effects to native species or habitats. The vast majority of problems caused by exotic species involve species that are also *invasive*.

Invasive exotic species are those that have escaped captivity or have been intentionally or accidentally released and have aggressively spread and become established in an area. Once established, these species have the potential to cause significant harm to native species and natural communities. Invasive exotic species often have life history traits that allow them to outcompete other species, particularly native species. Such traits may include better-adapted root structures, faster growth rates, more efficient seed dispersal methods, a marked preference for disturbance, and higher fecundity rates. Only 1% of exotic species may reach invasive status (Mack et al. 2000).

Native species can become invasive as well, but such invasions are typically facilitated by humans. In those cases, a native species may undergo rapid or significant expansion into areas where it was not historically found, or it may simply become more common. Therefore, via novelty or abundance, the invasive native species is likely to have negative impacts to other native species. One such invasive native species is the Brown-headed Cowbird (*Molothrus ater*), which has become much more abundant in the United States as a result of habitat fragmentation and the resulting increase in edge habitat. This species is a brood parasite; female Brown-headed Cowbirds deposit eggs into the nests of other bird species ("hosts"), which then raise the cowbird chicks at the expense of the hosts' own young. Invasive species are not exclusively non-native, however, the majority of invasives are exotic. Hereafter, for the purposes of this chapter, invasive species will be synonymous with invasive exotic species (with the exception of feral Canada Geese).

Louisiana's humid subtropical climate puts it at high risk for invasive species introductions and increases the potential for those introductions to lead to established populations. Long, hot summers and short, mild winters, along with high precipitation levels, allow for a plethora of invasive species to survive year-round in Louisiana. Once established, these species can cause significant negative impacts to the invaded environment such as decreased food availability and habitat quality for native species, decreased species diversity, increased habitat fragmentation, and weakened ecosystem defenses. Invasive organisms, therefore, represent an additional stressor for native species, particularly SGCN, and natural communities.

Invasive species have far reaching consequences impacting industrial, agricultural, commercial, and private business sectors. The approximately 50,000 invasive species in the U.S. cause major environmental damage and losses of approximately \$137 billion annually (Pimentel et al. 2000); note that with inflation, this estimate may be greater than \$200 billion annually in 2019. Those species that cause economic losses or become nuisances to humans are deemed "pests," a term that may be applied to native or exotic organisms. To limit the spread of invasive species, federal and state governments have passed laws regulating the transport of exotic species and have created legal consequences for violators. Perhaps the most well-known of these laws is the Lacey Act of 1900. Under the Lacey Act, it is unlawful to import, export, sell, purchase, or acquire fish, wildlife, or plants that are taken, possessed, transported, or sold in violation of federal, tribal, state, or foreign law. In 2008, the Lacey Act was amended to restrict a wider variety of prohibited plants and plant products, including products made from illegally harvested woods. These laws were enacted not only to protect native species and habitats from illegal harvest within the United States, but also to mitigate the astonishing costs of dealing with the consequences of invasive species. Whereas monetary figures of economic damages are difficult to comprehend, the greatest damages may come in the unknown extent of degradation to our habitats, as well as the decline of our native wildlife, especially SGCN.

Trapping, shooting, and utilization of herbicides and pesticides are the most common methods of control of many invasive species. However, the rate at which invasive species spread is frequently faster than the rate at which these removal techniques can be implemented. This lag in response time is in part due to insufficient invasive species removal resources for land managers and state agencies. Sam Hamilton, the former director of the U.S. Fish and Wildlife

Service, called invasive species "probably the single greatest threat in our country to our native wildlife." Invasive species will remain a major threat to our nation's natural environment if greater action is not taken towards funding more effective management programs for invasive species. Addressing gaps in invasive species legislation, along with properly educating the public about owning and safe-handling of known or potentially invasive species, may be the best chances of preventing further introductions and may help focus resources on addressing damage to our native wildlife and habitats.

B. Additional Sources of Information on Invasive Species

- 1. Laws and Regulations
 - U.S. laws and regulations (www.fws.gov/invasives/laws.html)
 - Louisiana regulations (http://www.invasivespeciesinfo.gov/laws/la.shtml)
 - Lacey Act Information (<u>www.fws.gov/le/pdffiles/Lacey.pdf</u>)
- 2. General Invasive Species Information
 - Louisiana Invasive species (http://is.cbr.tulane.edu/index.html)
 - Invasive species introduction pathways (www.invasivespeciesinfo.gov/docs/toolkit/pathways.doc)
 - Invasive species distribution and mapping (http://www.eddmaps.org)
 - Invasive species reporting (http://pest.ceris.purdue.edu/state.php?code=LA)
 - Southeast Exotic Pest Plant Council (http://www.se-eppc.org/index.cfm)
 - Aquatic Nuisance Species Taskforce (http://www.anstaskforce.gov/default.php)
 - USDA APHIS (http://www.aphis.usda.gov/wps/portal/aphis/home/)
 - USGS Aquatic Invasives Database (http://nas.er.usgs.gov/)
 - BTNEP Invasive Species Website (http://invasive.btnep.org/InvasiveHome.aspx)
 - USFWS Aquatic Nuisance Species (http://www.fws.gov/Fisheries/ANS/index.html)
 - <u>ISSG Global Invasive Species Database</u> (http://www.issg.org/database/species/search.asp?st=100ss&fr=1&str=&lang=EN)

3. Identification and Control of Invasive Species

- A Field Guide for the Identification of Invasive Plants in Southern Forests
 (http://www.privatelandownernetwork.org/pdfs/IdentificationofInvasivePlantsinSouthernForests.pdf)
- A Management Guide for Invasive Plants in Southern Forests (http://www.privatelandownernetwork.org/pdfs/Management%20Guide%20for%20invasive%20plants%20in%20southern%20forests.pdf)
- Invasive Plant Responses to Silvicultural Practices in the South (http://www.privatelandownernetwork.org/pdfs/silvicsforinvasives.pdf)

INVASIVE SPECIES

C. Louisiana Invasive Species List

The list that follows includes all invasive species that are known to occur in Louisiana that have, or are likely to have, impacts on SGCN or their habitats. This list, divided into four Tiers of invasiveness, also includes species that have the potential to invade within the next 10 years. Species within the Tiers are sorted by taxonomy rather than by magnitude of impact.

- Tier I Species currently causing severe or widespread negative impacts on wildlife or natural communities in Louisiana. This includes species that have a limited distribution in the state, but have severe impacts where found.
- Tier II Species currently causing moderately negative impacts on wildlife or natural communities in Louisiana; such impacts may be of limited concern and/or extent. This list includes species that have severe impacts in other states, but that have not reached Tier 1 status in Louisiana.
- Tier III Species that currently occur (or have occurred in recent past) in Louisiana, but have no known or anticipated significant or moderate impact on wildlife or natural communities in Louisiana.
- <u>Tier IV</u> Species not known to currently occur in Louisiana (even those known to have occurred in recent past) but have the potential to invade (or reinvade) in the near future.

Common Name	Scientific Name
TIER I	
Channeled Apple Snail	Pomacea canaliculata & Pomacea maculata
Argentine Ant	Linepithema humile
Red Imported Fire Ant	Solenopsis invicta
Rio Grande Cichli	Herichthys cyanoguttatus
Grass Carp	Ctenopharyngodon idella
Common Carp	Cyprinus carpio
Silver Carp	Hypophthalmichthys molitrix
Bighead Carp	Hypophthalmichthys nobilis
Black Carp	Mylopharyngodon piceus
Lionfish	Pterois volitans & P. miles
European Starling	Sturnus vulgaris
House Sparrow	Passer domesticus
Norway Rat	Rattus norvegicus
Black Rat	Rattus rattus
Nutria	Myocastor coypus
Feral/Domestic Cat	Felis catus
Feral Hog	Sus scrofa

Coral Ardisia Ardisia crenata Camphor Tree Cinnamomum camphora Elephant Ear Colocasia esculenta Bermuda Grass Cynodon dactylon Japanese Twin-Sorus Fern Deparia petersenii Air Yam Dioscorea alata & D. bulbifera Brazilian Waterweed Egeria densa Water Hyacinth Pontederia crassipes Chinese Parasol Tree Firmiana simplex Hydrilla or Waterthyme Hydrilla verticillata Cogon Grass Imperata cylindrica Yellow Flag Iris Iris pseudacorus Chinese Privet Ligustrum sinense Japanese Climbing Fern Lygodium japonicum Torpedo Grass Panicum repens Water Paspalum Paspalum modestum (=P. hydrophyllum) Vasey Grass Paspalum urvillei Trifoliate Orange Poncirus trifoliata Kudzu Pueraria montana McCartney Rose Rosa bracteata Cherokee Rose Rosa laevigata Common Salvinia (Water Spangles) Salvinia minima Giant Salvinia Salvinia molesta Smut Grass Sporobolus indicus Chinese Tallow Tree Triadica sebifera Tungoil Tree Vernicia fordii TIER II Asian Clam Corbicula fluminea Zebra Mussel Dreissena polymorpha Brown Widow Latrodectus geometricus Water Flea Daphnia lumholtzi Asian Tiger Shrimp Penaeus monodon Formosan Termite Coptotermes formosanus Asian Tiger Mosquito Aedes albopictus Tawny Crazy Ant Nylanderia fulva European Honeybee Apis mellifera Cactus Moth Cactoblastis cactorum Eleutherodactylus coqui Puerto Rican Coqui Rio Grande Chirping Frog Eleutherodactylus cystignathoides Greenhouse Frog Eleutherodactylus planirostris

Florida Softshell Apalone ferox Brown Anole Anolis sagrei Rock Pigeon Columba livia Eurasian Collared-Dove Streptopelia decaocto House Mouse Mus musculus Yellow Floating Heart Nymphoides peltata Tree-of-Heaven Ailanthus altissima Mimosa Albizia julibrissin Alligatorweed Alternanthera philoxeroides Sessile Joyweed Alternanthera sessilis Giant Reed Arundo donax Mosquito Fern Azolla pinatta Australian Bluestem Bothriochloa bladhii Bothriochloa ischaemum var. songarica King Ranch Bluestem Little Quaking Grass Briza minor Paper Mulberry Broussonetia papyrifera Balloon Vine Cardiospermum halicacabum Nodding Thistle Carduus nutans Bushkiller Cayratia japonica Water Sprite Ceratopteris thalictroides Paraguayan Windmill Grass Chloris canterai **Bull Thistle** Cirsium vulgare Large-Head Horseweed Conyza bonariensis Deep-rooted Sedge Cyperus entrerianus Ricefield Flatsedge Cyperus iria Fuzzy Flatsedge Cyperus pilosus Purple Nutsedge Cyperus rotundus Asian Net-veined Holly Fern Cyrtomium fortunei Kleberg Bluestem Dichanthium annulatum Smooth Crabgrass Digitaria ischaemum Hairy Crabgrass Digitaria sanguinalis Dopatrium junceum Dopatrium Echinochloa colona Junglerice Barnyardgrass Echinochloa crus-galli Thorny Olive Elaeagnus pungens Autumn Olive Elaeagnus umbellata Elodea canadensis Elodea Centipedegrass Eremochloa ophiuroides Reed Fescue Festuca arundinacea Groundivy Glechoma hederacea

Hedera helix **English Ivy** West Indian Marshgrass Hymenachne amplexicaulis Tropical White Morning-Glory Ipomoea alba Mile-a-Minute Vine Ipomoea cairica Cypress Vine Ipomoea quamoclit Tie Vine Jacquemontia tamnifolia Japanese Clover Kummerowia striata West India Camara Lantana camara Trailing Shrub Verbena Lantana montevidensis Shrubby Lespedeza Lespedeza bicolor Japanese Privet Ligustrum japonicum Glossy Privet Ligustrum lucidum Common Privet Ligustrum vulgare Indian Marshweed Limnophila indica Marshweed Limnophila x ludoviciana Asian Marshweed Limnophila sessiliflora Liriope muscari Monkeygrass Perennial Ryegrass Lolium perenne Japanese Honeysuckle Lonicera japonica Uruguayan Waterprimrose Ludwigia hexapetala Peruvian Water Grass Luziola peruviana Purple Loosestrife Lythrum salicaria Catclaw Vine Macfadyena unguis-cati Big-foot Water Clover Marsilea macropoda Chinaberry Melia azedarach Parrotfeather Myriophyllum aquaticum Eurasian Watermilfoil (Spike Milfoil) Myriophyllum spicatum Brittle Naiad (Brittle Waternymph) Najas minor Nandina Nandina domestica Watercress Nasturtium officinale Nymphaea lotus White Egyptian Lotus Sacred Lotus Nelumbo nucifera Nymphoides cristata Crested Floating Heart Duck Lettuce Ottelia alismoides Cuban Bulrush Oxycaryum cubense Stinkvine Paederia foetida **Dallis Grass** Paspalum dilatatum Common Bahia Grass Paspalum notatum Beefsteak Plant Perilla frutescens **Timothy Grass** Phleum pratense

Golden Bamboo Phyllostachys aurea Water Lettuce Pistia stratiotes Japanese Knotweed Polygonum cuspidatum Curly Pondweed Potamogeton crispus Spider Brake Fern Pteris multifida Pyrus calleryana Callery Pear Sawtooth Oak Quercus acutissima Castorbean Ricinus communis Multiflora Rose Rosa multiflora Indian Toothcup Rotala indica Itch Grass Rottboellia cochinchinensis Linear Leaf Wild Petunia Ruellia simplex Curly Dock Rumex crispus Indian Cupscale Sacciolepis indica Guyana Arrowhead Sagittaria guyanensis Brazilian Rattlebox Sesbania punicea Thin-Spike Bristlegrass Setaria pumila ssp. pallidefusca Jerusalem Cherry Solanum pseudocapsicum Tropical Soda Apple Solanum viarum Johnson Grass Sorghum halepense African Saltcedar Tamarix africana Canary Island Saltcedar Tamarix canariensis French Tamarisk Tamarix gallica Saltcedar Tamarix ramosissima False Maiden Fern Macrothelypteris torresiana Guinea Grass Urochloa maxima Urochloa mutica Para Grass Brazilian Vervain Verbena brasiliensis Winter Vetch Vicia villosa Chinese Wisteria Wisteria sinensis Japanese Hawksbeard Youngia japonica TIER III Chinese Mystery Snail Cipangopaludina chinensis Japanese Mystery Snail Cipangopaludina japonica Spotted Jellyfish Phyllorhiza punctata Red-Rim Melania Melanoides tuberculata Blue Land Crab Cardisoma guanhumi Exotic Pheidole Pheidole sp. Spotted-Wing Drosophila Drosophila suzukii Mexican Rice Borer Eoreuma loftini

Red-streaked Leafhopper Balclutha rubrostriata Red-bay Ambrosia Beetle Xyleborus glabratus Pantropical Huntsman Spider Heteropoda venatoria Southeast Asian Cellar Spider Crossopriza lyoni Pantropical Jumping Spider Plexippus paykulli Swamp Eel Monopterus cuchia Astronotus ocellatus Oscar Goldfish Carassius auratus Convict Cichlid Amatitlania nigrotasciata Red-bellied Pacu Piaractus brachypomus Tessellated Blenny Hypsoblennius invemar Suckermouth Catfish Hypostomus sp. Paradisefish Macropodus opercularis Oriental Weatherfish Misgurnus anguillicaudatus Oreochromis sp., Sarotherodon sp., Tilapia sp. Tilapia Rudd Scardinius erythrophthalmus Green Swordtail Xiphophorus hellerii Southern Platyfish Xiphophorus maculatus Mediterranean Gecko Hemidactylus turcicus Brahminy Blindsnake Indotyphlops braminus Canada Goose (Feral only) Branta canadensis Mute Swan Cygnus olor Monk Parakeet Myiopsitta monachus Brazilian Water-hyssop Bacopa egensis Blyxa Blyxa aubertii Ethiopian Rattlebox Crotalaria brevidens var. intermedia Lanceleaf Rattlebox Crotalaria lanceolata Rattleweed Crotalaria retusa Showy Rattle Crotalaria spectabilis Eucalyptus Eucalyptus spp. Asian Spiderwort Murdannia keisak Crownvetch Securigera varia Tier IV Freshwater Jellyfish Craspedacusta sowerbyi Brown (Mexihalo) Mussel Perna perna (Asian) Green Mussel Perna viridis Crassostrea gigas Pacific Oyster Suminoe Oyster Crassostrea ariakensis Giant African Land Snails Achatina sp., Archachatina sp., Limicolaria sp. Chinese Mitten Crab Eriocheir sinensis

Green Crab Carcinus maenas Rusty Crayfish Faxonius rusticus Virile Crayfish Faxonius virilis Papershell Crawfish Faxonius immunis **Emerald Ash Borer** Agrilus planipennis Asian Longhorn Beetle Anoplophora glabripennis Africanized Honeybee Apis mellifera scutellata Gypsy Moth Lymantria dispar Snakehead family Channidae Walking Catfish family Clariidae Freshwater Electric Eel Electrophorus spp. Asian Swamp Eel family Synbranchidae Pencil Catfish family Trichomycteridae Tench Tinca tinca Cuban Treefrog Osteopilus septentrionalis Argentine Giant Tegu Salvator merianae **Boa Constrictor** Boa constrictor Burmese Python Python molurus Python sp. **Pythons** Brown Tree Snake Boiga irregularis Australian Pine Casuarina spp. "Cylindro" Blue Green Algae Cylindrospermopsis raciborskii Rooting Water Hyacinth Eichhornia azurea Indian Swampweed Hygrophila polysperma Water Spinach Ipomoea aquatica African Elodea Lagarosiphon major & L. muscoides Old World Climbing Fern Lygodium microphyllum

D. General Invasive Species Management Actions

Water Clovers

Marine Naiad

False Pickerelweeds

Water Floatinghearts

Roundleaf Toothcup

Brazilian Peppertree

Aquatic Soda Apple

Water Chestnut

Punktree

The following management actions apply to many or all invasive species. Implementation of these actions will benefit multiple natural communities and SGCN. This list represents actions

Trapa natans

Najas marina

Nymphoides indica

Rotala rotundifolia

Solanum tampicense

Schinus terebinthifolius

Marsilea minuta & M. mutica

Monochoria hastata & M. vaginalis

Melaleuca quinquenervia

that were identified by the Louisiana Department of Wildlife and Fisheries (LDWF) WAP invasive species committee during the 2015 WAP revision, and should not be considered exhaustive. Given the extreme threat posed by invasives to SGCN, any and all opportunities for control and removal should be seized.

- Establish and maintain an occurrence database for emerging invasives, including rigorous documentation of newly discovered populations of such species.
- Document current range extent and ongoing expansion of invasives to allow for more effective management at the landscape level.
- Promote education about identification and impact of invasive plant and animal species on natural communities and methods for control or eradication.
- Promote the utilization of federal cost share programs (e.g., Natural Resource Conservation Service (NRCS) Farm Bill programs) to address invasive species problems.
- Encourage landowners to control invasive species whenever possible to benefit SGCN and natural communities.
- Control invasive species (Nutria, Feral Hogs, etc.) as appropriate, particularly when the species is documented to have specific negative impacts on SGCN or natural communities.
- Pursue the creation, implementation, and enforcement of regulations prohibiting the commercial sale of invasive exotic plants and animals that are not currently covered by existing regulations, in conjunction with increasing awareness about such species that are commonly used as ornamentals and promoting the use of native species for landscaping.
- Educate the public on preventative measures to curb the spread of invasive plants; Examples include cleaning protocols for equipment, vehicles, and clothing, mowing and/or hand removing invasive plants before seed production, targeting invasive plants along roadsides to prevent spread, and providing wash stations at trail heads, boat launches, and parking lots in parks and recreation areas.
- Conduct research into temperature and salinity tolerance of Tier I invasive aquatic plants to ensure the application of Best Management Practices for control following storm or freeze events.
- Work with partners, including Plant Conservation Alliance, NRCS, and the Louisiana Department of Transportation and Development (DOTD), to develop native-based seed mixes to replace existing seed mixes that contain exotics.

E. Tier I Species Accounts

This section presents species accounts for each of the Tier I invasive species. These accounts include the following information:

- General information about the species
- Distribution in Louisiana
- Communities/SGCN Impacted
- Research Needs and Management Actions

1. Apple Snail (Pomacea canaliculata and Pomacea

maculata): Apple Snails were first reported in the state in Gretna, LA in 2006, and have since spread throughout southeast Louisiana. Pomacea species attain much larger sizes than native snails, and can out-compete native species for resources, as well as cause habitat degradation by consuming large quantities of aquatic vegetation. Apple Snails have high fecundity and excellent dispersal capabilities, which further enhance their ability to outcompete native aquatic species. These snails may be introduced either accidentally or intentionally from aquaria, including via the improper disposal of



aquatic plants infested with eggs or juvenile snails. Apple Snails serve as hosts for the Rat Lung Worm (*Angiostrongylus cantonensis*) which has been shown to infect humans and other mammals. Louisiana regulations prohibit the possession of live Apple Snails.

Distribution: Primarily southeast Louisiana, but expanding.

Communities/Species Impacted: All freshwater aquatic systems throughout the state are potentially vulnerable to invasion by Apple Snails. Although exact impacts remain unknown, all native aquatic species are potentially at risk.

Research Needs & Management Actions:

• Quantify impacts to native aquatic species and communities from competition or herbivory; identify which plant species Apple Snails consume.

- Investigate parasite prevalence in Apple Snails and transference to native species to determine potential detrimental impacts.
- Investigate salinity and temperature tolerances to determine potential limiting factors for Apple Snails.
- Develop effective trapping techniques to improve control.
- Engage local stakeholders in documentation of Apple Snail occurrence and active control of egg masses.
- Develop integrated pest control recommendations for Apple Snails, especially for smaller isolated water bodies where infestations can potentially be contained.

2. Argentine Ant (*Linepithema humile*): Introduced to the U.S. through the Port of New Orleans in the late 1800's, this species now occurs throughout the southern U.S. and areas of the arid west where there is irrigation. Although the species does not sting, like the more recognizable Red Imported Fire Ant, the Argentine Ant overwhelms by sheer number – "supercolonies" may contain millions of workers and thousands of queens. Elimination of colonies is therefore highly unlikely. In most studies, the species' distribution appears tightly linked to presence of available surface water.



Distribution: Statewide, primarily near water bodies. The shoreline of Toledo Bend Reservoir is densely infested.

Communities/Species Impacted: All terrestrial communities are potentially vulnerable to invasion, with the greatest likelihood of Argentine Ant occurrence in open, disturbed habitats near water. Terrestrial vertebrate and invertebrate species are at greatest risk, particularly those found near water, including species that occur in riparian zones.

- Quantify impacts to ecosystem function and native wildlife, particularly nesting birds and reptiles.
- Determine current range, habitat utilization, and microhabitat requirements.
- Prioritize control efforts to target areas of highest density or areas of greatest potential impact to native species.
- Decrease likelihood of spread to un-infested areas by educating private landowners on basic identification and control measures.

3. Red Imported Fire Ant (Solenopsis invicta):

The Red Imported Fire Ant is an invasive, exotic, pestiferous species that occurs throughout most of the southeastern U.S. This species outcompetes native ants, causes significant reductions in other ground-dwelling arthropods, attacks and kills eggs and hatchlings of birds and reptiles, and causes shifts in entire communities. Impacts from the Red Imported Fire Ant, a disturbance dependent species, can be difficult to disentangle from effects of the disturbance itself,



but the polygynous, or multi-queen form of this species, is altering ecosystems.

Distribution: Statewide.

Communities/Species Impacted: All terrestrial communities, including Barrier Islands, are impacted. The greatest likelihood of Red Imported Fire Ant occurrence is in open, disturbed habitats near water, grasslands, and open pine systems and rarely found in areas with dense canopy cover. Terrestrial vertebrates (including ground nesting birds and turtles) and invertebrate species are potentially vulnerable to invasion.

- Quantify impacts of monogyne (single queen) and polygyne (multi-queen) forms on native wildlife and ecosystem function.
- Examine efficacy of broad scale pesticide treatments on suppression or elimination of Red Imported Fire Ants on Barrier Islands or other colonial nesting waterbird sites and important Mottled Duck nest sites such as islands at Atchafalaya Delta WMA.
- Be cognizant of possible negative impacts to non-target species of ants when utilizing pesticides for management; fire ants may recolonize at greater rates and higher densities than the native species.

4. Rio Grande Cichlid (Herichthys

cyanoguttatus): The Rio Grande Cichlid is native to south Texas and Mexico, but has spread through the aquarium trade to other parts of the U.S. This species is very similar to native sunfishes in habitat and prey preferences, but has been shown to be more aggressive. Characteristics of community structure and composition within the native range may give insight into the interactions we can expect in Louisiana fish communities. Rio Grande Cichlids may impact native species by



competing for nesting habitats or prey, as well as by direct predation on smaller native fishes and juveniles of larger species.

Distribution: The first reports of Rio Grande Cichlids in Louisiana were from City Park in New Orleans. Since then, specimens have been found in Bayou St. John, and other connecting water ways. An isolated population was reported in 2013 from Destrehan in St. Charles parish.

Communities/Species Impacted: Native fish species are at greatest risk. All freshwater aquatic habitats in the southern half of the state are potentially at risk for invasion.

- Quantify impacts to native aquatic species, including interactions with native fishes.
- Determine salinity and temperature tolerances of this species to determine the extent of potential range expansion, as well as movement during periods of cold weather.
- Develop effective trapping techniques for passive control of this species.
- Develop integrated pest management strategies for this species, especially in smaller isolated water bodies where elimination could be possible.

5. Carp: Five species of non-native carp are currently found in Louisiana, having been established through both deliberate and accidental releases. Four species, including Grass Carp, Silver Carp, Bighead Carp and Black Carp are collectively known as Asian Carp. Neither water temperature nor salinity gradients have thus far proved to be effective barriers to non-native carp, leaving the majority of Louisiana waters subject to invasion, with exceptions possibly due to water chemistry.

- **a.** Common Carp (*Cyprinus carpio*): Common Carp were introduced from Europe into the U.S. in the late 1800s. Deliberate releases as a food fish and accidental releases from fish farms have aided in this species becoming so widespread that it is often mistaken as a native. Koi is a variety of Common Carp sometimes kept as ornamental fish in water gardens. Common Carp are omnivores that consume both phytoplankton and zooplankton which may include fish eggs and larvae. Common Carp increase turbidity by disturbing rooted vegetation while searching for food.
- b. Grass Carp (*Ctenopharyngodon idella*): In 1963, Grass Carp (also called White Amur) were introduced into aquaculture facilities in Alabama and Arkansas to control vegetation. They escaped from the aquaculture ponds and since then have legally and illegally been introduced to many water bodies. Arkansas and Mississippi presently have no restrictions on the stocking and possession of Grass Carp, whereas Louisiana allows triploid Grass Carp to be stocked with a permit. Grass Carp can have a serious effect on aquatic ecosystems by decreasing aquatic vegetation; although used to control targeted aquatic weeds, this species is a generalist herbivore. Removal of submersed aquatic vegetation can change the phytoplankton community composition which could alter the food web of the water body.
- **c. Black Carp** (*Mylopharyngodon piceus*): This species is native to China and parts of eastern Russia. It consumes mollusks as well as crustaceans and insects. The first U.S. introduction was via a shipment of Grass Carp in the early 1970s. Black Carp was introduced to aquaculture facilities as a biological control agent for snails in the 1980s. The only known release of this carp to native waters occurred in 1994 when an aquaculture facility near the Missouri River was flooded, resulting in escape of Black Carp. At this time it is not known if Black Carp have established reproducing populations.
- d. Silver Carp (*Hypophthalmichthys molitrix*) and Bighead Carp (*Hypophthalmichthys nobilis*): Silver Carp and Bighead Carp were first introduced into the U.S. around 1973 for phytoplankton control and to improve water quality in aquaculture ponds. By the 1980s, both species were found in natural water bodies. These species are primarily planktivorous but are also detritivores.

Distribution:



Communities/Species Impacted: Many native aquatic species may be negatively impacted by Common and Grass Carp, through direct competition for resources or habitat degradation. Silver and Bighead Carp may cause negative impacts to native filter-feeding planktivores, such as Paddlefish and native mussels. Black Carp may consume native aquatic crustaceans and mollusks, including SGCN. Additionally, these species may harbor parasites and diseases that could spread to native fishes, including SGCN.

- Determine salinity tolerances of all species of non-native carp.
- Increase accuracy of triploid confirmation for Grass Carp and Black Carp used as bio-control agents in aquaculture facilities.
- Conduct research into the necessary conditions for reproduction, including flow rate and water chemistry.
- Investigate community impacts of non-native carp on native species.
- Develop passive trapping methods to aid in reduction of numbers, possibly by using the jumping behavior of some species to assist in low by-catch trapping or by targeting areas of dense concentrations.
- Conduct research into the parasites and diseases carried by non-native carp and the potential impacts on native species.

6. Lionfish (*Pterois volitans and P. miles*): Lionfish are predatory marine fish native to the Pacific Ocean that became established in the Atlantic Ocean through aquarium releases. These releases were either accidental or from hurricane damage to the Miami Aquarium. These species are associated with reefs and other hard substrates. Lionfish are ambush predators that consume large quantities of prey and may alter reef fish communities by limiting prey availability or via direct predation. Juveniles have been documented offshore in Louisiana, indicating that some level of reproduction is occurring in the Gulf of Mexico. Currently this species has not been shown to occur in nearshore habitats, although there was an unconfirmed report of a Lionfish captured by a shrimp trawler in Terrebonne Bay in 2013.

Distribution: Throughout the Gulf of Mexico, usually associated with hard structures such as oil rigs, wrecks, reefs and rock outcroppings.

Communities/Species Impacted: Native marine species associated with hard structure, including SGCN.

- Quantify the direct and indirect impacts to reef fish communities through resource competition or direct predation of reef fish, as well as the potential for native-species to exert top-down control of Lionfish.
- Determine salinity, turbidity and temperature tolerances of Lionfish to determine invasion potential for near-shore habitats.
- Conduct inshore surveys, especially along jetties and reefs, as well as research into nesting, migration patterns, and distribution.
- Develop cost-effective control and removal techniques.
- Promote awareness of the invasive nature of these species, as well as the potential invasive qualities of other closely related species.

7. European Starling (Sturnus vulgaris): This highly pestiferous species was successfully introduced into the U.S. via New York in the early 1890's. Since that introduction, the species

has spread across the country. Although potentially beneficial in some agricultural settings (e.g., removal of insect pests), this species forms extremely large roosts (i.e. millions of individuals in some winter roosts) that cause substantial economic burdens and potential environmental impacts. The degree of impact on native birds has been shown to vary.



but negative impacts (e.g., nest usurping) have been documented for multiple native species, particularly cavity nesters.

Distribution: Statewide, particularly near agricultural or urban areas; less commonly encountered in heavily forested regions.

Communities/Species Impacted: European Starling impacts terrestrial communities, particularly near agricultural and urban areas; unlikely to be a major threat to any undisturbed, natural community. Cavity-nesting birds, such as woodpeckers (including Red-headed Woodpecker), and secondary cavity-nesting birds, such as Eastern Bluebird and Purple Martin, are most likely to be negatively affected.

- Quantify impacts to ecosystem function and native wildlife, particularly cavity-nesting birds.
- Prioritize control efforts to target areas of highest density or areas of greatest potential impact to native species.

8. House Sparrow (*Passer domesticus*): Found on six continents, the House Sparrow may be the most successful of all invasive bird species. The species was introduced to the U.S. via New York in the mid-1800's and rapidly spread, with multiple introductions, to the west coast by the early 1900's. Within 40 years of its introduction, government agencies were already attempting eradication. House Sparrows are particularly aggressive during nesting and usurp cavity nest sites from native birds, occasionally killing the native birds in the process.



Successful eradication is not likely given the species' current geographic extent and abundance.

Distribution: Statewide, particularly near agricultural or urban areas; rarely encountered in heavily forested regions.

Communities/Species Impacted: House Sparrow impacts terrestrial communities, particularly near agricultural and urban areas; highly unlikely to be major threat to any undisturbed, natural community. Cavity-nesting birds, such as woodpeckers (including Red-headed Woodpecker), and secondary cavity-nesting birds, such as Eastern Bluebird and Purple Martin, are most likely to be affected by House Sparrows.

- Quantify impacts to ecosystem function and native wildlife, particularly cavity-nesting birds.
- Prioritize control efforts to target areas of highest density or areas of greatest potential impact to native species.

9. Norway Rat (*Rattus norvegicus*) and Black Rat (*Rattus rattus*): Originating in Asia, but now cosmopolitan, both of these invasive rodents damage crops, destroy or despoil great quantities of foods and stored grains, harbor diseases to which man is susceptible (Lowery 1974) and have negative impacts on native wildlife. Both species are omnivorous and have been documented to kill fish, young rabbits,

mice, birds and other animals (Burger 1999). Island ecosystems are especially susceptible to disturbance by rats. Rats are also common



disease and parasite vectors, and carry diseases such as typhus and bubonic plague that may impact native species and humans (Chapman and Feldhamer 1982). Both of these species have high reproductive potential, with breeding occurring year round. Females are capable of producing up to 7 litters per year (Jackson 1982), with up to 12 young per litter.

Distribution: Statewide.

Communities/Species Impacted: Barrier Islands are especially vulnerable to invasion by these species. Invertebrates, reptiles, amphibians, mammals and ground nesting birds, including colonial nesting waterbirds, are most at risk of direct predation.

- Quantify impacts of both species on native wildlife, particularly on Barrier Islands.
- Conduct trapping or other control methods to eliminate invasive rats from Barrier Islands where they are reducing productivity of SGCN, especially waterbirds.
- Conduct research to determine the role these species play as disease vectors for native species.
- Investigate novel control methods to reduce the negative impacts of these species.

10. Nutria (Myocastor coypus): Nutria are large herbivorous aquatic rodents brought to Louisiana from Argentina in the early 20th century for fur farming. Some animals were deliberately released into Louisiana marshes, while others escaped confinement (Bernard 2002). Whether intentionally released or escaped, Nutria are now established throughout the state. Nutria typically feed on the roots of semiaquatic and aquatic vegetation (Jones and Leopold 2001). This leads to a loss of vegetative cover, which in turn leaves the



denuded substrate subject to erosion. The end result of this process is the conversion of marsh to open water.

Distribution: Statewide in fresh, brackish, and saltwater.

Communities/Species Impacted: Aquatic communities, particularly Fresh, Intermediate, Brackish, and Salt Marsh, are impacted via herbivory, accelerated land loss, and direct destruction through burrow construction. Potentially all native species, including SGCN, that depend on marsh. Recent observations on a Louisiana Barrier Island implicate nutria as a nest predator (Furfey, personal communication).

- Determine the role of Nutria as predators in colonies of beach-nesting birds.
- Continue to support the Coastwide Nutria Control Program.

11. Feral/Domestic Cats (Felis catus): Freeranging, outdoor cats may be the number one anthropogenic-related cause of wildlife mortality in the U.S. Meta-analysis of several predation studies suggests that cats may kill more than 2.4 billion birds, more than 12 billion mammals, and more than 700 million reptiles and amphibians annually (Loss et al. 2013). Cats also spread infectious diseases parasites such as rabies, toxoplasmosis and hookworms to native wildlife and humans. Few invasive species have been as thoroughly



proven by science to cause significant impacts to native species, yet largely ignored.

Distribution: Statewide, typically with greater concentrations near urban centers.

Communities/Species Impacted: All terrestrial communities, including Barrier Islands. Terrestrial and, rarely, aquatic vertebrate and invertebrate species may be affected. Most prey targeted is <3.5 ounces, but items >1 pound may be taken.

- Quantify impacts to migratory birds and terrestrial wildlife by outdoor cats, particularly at migrant stopover sites.
- Promote American Bird Conservancy's Cats Indoors® program.
- Educate public on human health impacts created by outdoor cats (e.g., rabies, toxoplasmosis, etc.).
- Provide education on why Trap, Neuter, and Release programs are not effective.
- Ensure laws and statutes regarding free-ranging cats are upheld and enforced.
- Promote humane removal from Barrier Islands and other migrant stopover sites.

12. Feral Hogs (Sus scrofa): Feral hogs, which are also commonly referred to as feral swine, wild hogs, wild boar, and Russian boar, are swine, which have spent any portion of their life outside of confinement. Feral Hogs are omnivores and commonly reach weights exceeding 250 lbs. This species reaches sexual maturity between six and eight months of age and is capable of producing two litters of piglets per year. The average litter size is six piglets, but litters of up to 20 piglets have been observed. Adult boars may lead somewhat



solitary lives except when pursuing sows to breed. The sows and piglets typically travel in groups known as "sounders". These sounders may contain as many as 40 hogs. The overall population of feral hogs in Louisiana is unknown but surveys indicate that deer hunters alone harvest over 150,000 annually, with no reduction in visible hog damage on the landscape. These animals compete directly with native wildlife for mast crops, consume untold numbers of reptiles, amphibians and invertebrates, and prey opportunistically on deer fawns as well as eggs of ground-nesting birds and reptiles. Additionally, Feral Hogs uproot tree seedlings, consume native plants, initiate erosion problems, and contaminate waterways with coliform bacteria. They harbor a multitude of diseases contagious to other wildlife and humans such as swine brucellosis, pseudorabies, leptospirosis, salmonellosis and *Escherichia coli*.

Distribution: Statewide.

Communities/Species Impacted:

All communities are at risk, including marshes of all types, prairies, bogs, forested wetlands, and Barrier Islands. Terrestrial mammals, ground-nesting birds, reptiles, amphibians, and invertebrates may be affected. Additionally, native plants are consumed and otherwise destroyed. Watershed ecology may be significantly impacted.

- Research is needed on swine-specific toxicants and immunocontraceptives.
- Educate the public on disease transmission, zoonotic diseases, and the detriments of intentional translocation of this species.
- Promote control through hunting, trapping, and snaring.

13. Coral Ardisia (*Ardisia crenata*): Coral Ardisia is an evergreen shrub native to East Asia that has become naturalized in Florida, Georgia, Louisiana and Texas. It was introduced into the U.S. as an ornamental and is still used in landscaping. The presence of Coral Ardisia can significantly decrease native plant species richness, as densities may reach more than 100 plants/m² in infested areas (Langeland and Burks 2007). Such densities are partially due to the poor dispersal typical of this species, as well as high germination rates, which lead to dense stands in the vicinity of parent plants. This species is typically



Distribution from Thomas and Allen (1998) and field observations

found in areas with moist rich soils and is tolerant of deep shade.

Distribution: Scattered throughout central and southern Louisiana. The true distribution is likely under reported.

Communities/Species Impacted:

Bottomland Hardwood Forest, Mixed Hardwood-Loblolly Pine Forest, Salt Dome Hardwood Forest, Small Stream Forest, and Southern Mesophytic Forest may be impacted. Native plants may be negatively impacted, as well as any animal species that depend on those plants for food and shelter.

- Establish a Coral Ardisia occurrence database; rigorously document newly discovered populations.
- Conduct outreach to inform the public of the threat of Coral Ardisia and discourage its use in landscaping.
- Support control of Coral Ardisia; methods could include hand-pulling and/or herbicide application.

EX WILL TO VEHIBER 2017

14. Camphor Tree (Cinnamomum camphora):

Camphor Tree is a small to medium sized tree that can grow to about 50 feet tall. Crushed leaves emit a strong camphor odor, hence the common name. Camphor Tree is commonly seen in disturbed areas along roads and fence and hedge rows (Godfrey 1988). The fruits are consumed and spread by birds (Langeland et. al. 2008). In southern Louisiana, Camphor Tree can invade moist forests. It is especially problematic in Salt Dome Hardwood Forests on Cote Blanche and Weeks Islands, where it displaces native species. Despite its invasive nature, Camphor Tree is still available at nurseries and is planted in yards and urban areas.



Distribution from Thomas and Allen (1998)

Distribution: Moist rich soils mainly in the southern half of the state.

Communities/Species Impacted: Natural communities impacted include: Bottomland Hardwood Forest, Live Oak Natural Levee Forest, and Salt Dome Hardwood Forest.

- Support site-level control of this species.
- Document response and recovery of native species following control of Camphor Tree.
- Provide education regarding the invasive nature of this species, with the goal of eliminating use as an ornamental plant.

15. Bermuda Grass (Cynodon dactylon):

Bermuda Grass is a sod-forming grass native to the tropics of Africa and Asia. It is a short grass that spreads vegetatively by both rhizomes and stolons ("runners"). Bermuda Grass is used as a forage grass for cattle and is often used for pastures and hay fields. Where it has not been intentionally introduced, Bermuda Grass is mostly encountered as a weed of disturbed areas. Bermuda Grass has some salt tolerance and is one of the only exotic species that competes well in Saline Prairies. This species can also be a weed of Calcareous Prairie and Coastal Prairie, and can dominate Sandbars.



Distribution from Thomas and Allen (1993)

Distribution: Statewide.

Communities/Species Impacted: Natural communities impacted include: Calcareous Prairie, Coastal Prairie, Louisiana Beach, Saline Prairie, and Sandbars (can be dominant here). SGCN that utilize native grasslands, such as Northern Bobwhite, may be most impacted by Bermuda Grass.

- Support control of local infestations in natural areas with either grass-selective or broad spectrum herbicides.
- Conduct research on the effectiveness of rest from grazing and prescribed fire on the persistence of Bermuda Grass.
- Discourage use of this species where native bunch grasses are a viable alternative.

16. Air Yam (*Dioscorea bulbifera*): Air Yam is an aggressive twining herbaceous vine native to either Asia or Africa, with morphological differences between plants from these continents. Air Yam found in the southeast U.S. is likely to be the African type. Plants die back to the ground line in winter, but dead vines serve as trellises for regrowth in the spring (Miller et al. 2010). In Florida, Air Yam is naturalized (Gucker 2009) and it extends across the Gulf States westward to Texas. This species is extremely fast growing, at a rate of roughly eight inches per day, and can climb up to 70 feet high. Yam spreads primarily through the profuse production



Distribution from USDA, NRCS (2013) and other reports

Air of

aerial tubers called bulbils (Langeland 2008). This fast reproduction via bulbils has already been documented in Louisiana. In a study of forest regeneration in Florida following Hurricane Andrew, Air Yam was found to impede regeneration of trees following canopy disturbance (Horvitz et al. 1998).

Distribution: Scattered, most frequent in southern Louisiana.

Communities/Species Impacted: Natural areas impacted include: Barrier Island Live Oak Forest, Bottomland Hardwood Forest, Natural Levee Live Oak Forest, and Salt Dome Hardwood Forest. SGCN that depend on the impacted natural communities may suffer the greatest impact, including Neotropical migrant birds which may be negatively impacted by decreased quality of stopover habitat associated with heavy infestations.

- Conduct outreach to educate the public and land managers on the identification and negative impacts of this species, as well as on the options available for control.
- Support and organize efforts to control this species.

17. Japanese Twin-Sorus Fern (*Deparia*

petersenii): Japanese Twin-Sorus Fern is currently a lesser known invasive, but is spreading in the southeastern U.S. This species is listed as an invasive in southern forests by Miller et al. (2010), but its impacts are apparently not known. Japanese Twin-Sorus Fern can be found growing among native ferns in rich woods, ravines, riparian forests, and wooded seeps (Nelson 2000). The distribution of this species in Louisiana is certainly underreported.



Distribution based on specimens housed at LSU Herbarium

Distribution: Eastern Florida Parishes, Weeks Island and possibly other salt domes.

Communities/Species Impacted: Natural communities impacted include: Bayhead Swamp, Hardwood Slope Forest, Salt Dome Hardwood Forest, Small Stream Forest, and Southern Mesophytic Hardwood Forest.

- Conduct field surveys involving collection of voucher specimens to better determine distribution and abundance in Louisiana.
- Conduct research to determine the ecological impact of this fern on native species in Louisiana.

18. Chinese Parasol Tree (Firmiana simplex):

This species is extremely fast growing, and in Louisiana has demonstrated the ability to aggressively invade mesic forests. Chinese Parasol Tree is self-fertile and produces large amounts of seed (Servis 2013). These characteristics, coupled with a fast growth rate, make it a serious threat. Chinese Parasol Tree is still sold in nurseries and planted in gardens and urban areas, increasing the likelihood of continued introductions. As with many exotic plants, this species has the potential to alter the composition of natural communities, degrading habitat quality.



Distribution from Thomas and Allen (1998)

Distribution: Widely scattered; well established colonies exist in Tunica Hills in West Feliciana parish.

Communities/Species Impacted: Natural communities impacted include: Hardwood Slope Forest, Mixed Hardwood-Loblolly Pine Forest, and Southern Mesophytic Hardwood Forest.

- Produce and distribute educational materials to raise awareness of this lesser-known invasive.
- Pursue regulations prohibiting the commercial sale of this species.
- Conduct research into control methods and document habitat change following implementation of control.

19. Cogon Grass (*Imperata cylindrica*, including *I. brasiliensis*): Cogon Grass has been in the southeastern U.S. for about 100 years. It has been introduced several times, bo

years. It has been introduced several times, both accidentally in packaging material and intentionally as a potential forage grass. This species is a coarse, robust grass with extensive rhizomes forming dense colonies. The foliage is not palatable to grazing animals and fire is beneficial to this plant. These attributes make Cogon Grass a formidable weed. Cogon Grass ranges from one foot to several feet in height.

The midrib of the leaf blade is noticeably off-centered and the leaf blade margins have a scratchy texture.



Distribution from Kartesz 2014

Cogon Grass flowers in the spring, producing a white silky contracted panicle that is exerted above the foliage.

Distribution: Mainly the Florida Parishes and the area between Baton Rouge and New Orleans, but with several reports west of the Mississippi River.

Communities/Species Impacted: Natural communities impacted include: Eastern and Western Longleaf Pine Flatwoods Savannas, Eastern and Western Upland Longleaf Pine Woodlands, and Sandbars (particularly in the Florida Parishes). Many SGCN, including Gopher Tortoise and turtles nesting on Sandbars may be negatively impacted due to reductions in forage plants and suitable nesting sites, respectively.

- Encourage diligent cleaning of highway mowing equipment after use.
- Conduct field surveys for timely detection of new occurrences, especially those outside the known range of Cogon Grass.
- Intensive control of existing occurrences.
- Target landowners and the public for education and outreach.
- Support additional research on the control of Cogon Grass, and research documenting habitat recovery where control efforts have been implemented.

20. Chinese Privet (Ligustrum sinense):

Chinese Privet is one of the most problematic weeds in the southern U.S. Since its introduction in 1852, it has become naturalized throughout the southeast. Once introduced to an area, Chinese Privet can quickly outcompete native shrubs and trees, reduce ground layer species cover, and alter community structure. Chinese Privet prefers mesic soils, but will also grow on drier sites, and tolerates both heavy shade and direct sunlight. These characteristics allow Chinese Privet to invade a range of habitat types. Chinese Privet creates large seedbanks in infested areas (USDA, NRCS 2013)



Distribution from Thomas and Allen (1998)

and

also spreads through root suckers, making this species difficult to eradicate from an area.

Distribution: Statewide.

Communities/Species Impacted: Natural communities impacted include: Bottomland Hardwood Forest, Coastal Prairie, Eastern and Western Upland Longleaf Pine Woodland, Hardwood Slope Forest, Mixed Hardwood-Loblolly Pine Forest, Small Stream Forest, and Southern Mesophytic Hardwood Forest.

- Promote control measures such as mechanical removal, prescribed burning, and herbicide application, where appropriate.
- Synthesize and publish information pertaining to chemical control of Chinese Privet for use by land managers and owners.
- Provide education regarding the threats posed by this species and discourage its use as an ornamental.

21. Japanese Climbing Fern (Lygodium

japonicum): Japanese Climbing Fern is a true fern that climbs by twining fronds. The frond (leaf) is the climbing structure, while the stem (rhizome) is present in the ground. The fronds of Japanese Climbing Fern are light green and, especially when fertile, appear "feathery". Reproduction is by spores and rhizomes. Japanese Climbing Fern is a very frequent, almost ubiquitous invasive, that climbs on trees and over understory shrubs and herbs, preventing sunlight from reaching native species. Additionally, the climbing fronds are ladder



Distribution from Thomas and Allen (1993)

fuels, enabling fire to reach the forest canopy. While this species can invade relatively undisturbed forests, Japanese Climbing Fern is usually much more abundant in disturbed forest, along forest edges in utility corridors, and along roadsides.

Distribution: Nearly statewide.

Communities/Species Impacted: Natural communities impacted include: Bottomland Hardwood Forest, Hardwood Slope Forest, Mixed Hardwood-Loblolly Pine Forest, Salt Dome Hardwood Forest, Small Stream Forest, Southern Mesophytic Forest, Spruce Pine-Hardwood Flatwoods, Eastern and Western Upland Longleaf Pine Woodlands.

Research Needs & Management Actions:

 Synthesize and publish information pertaining to chemical and other methods and combinations of treatments to control Japanese Climbing Fern, for use by land managers and owners. LA WAP-NOVEMBER 2019

22. Water Paspalum (Paspalum modestum; **synonym** = *P. hydrophilum*): Water Paspalum, also known as Holmwood Grass, is native to South America (Allen and Hall 2003). This species occupies a relatively small range in Louisiana, but is a significant threat where it does occur. Water Paspalum may have been introduced in contaminated rice seed and is particularly well-established in the rice country of southwestern Louisiana. Water Paspalum is problematic in Coastal Prairie remnants, where it can form dense stands in wet depressions.



Distribution from Allen et al. (2004) **Distribution:** Restricted to the southwest corner of the state, corresponding to Louisiana's main rice-growing region.

Communities/Species Impacted: Natural communities impacted include: Coastal Prairie and Western Longleaf Pine Flatwoods Savanna.

- Determine the effects of prescribed fire on this species.
- Identify herbicides and application times that are effective in controlling Water Paspalum, while minimizing damage to desirable natives.

23. Vasey Grass (Paspalum urvillei): Vasey

Grass is native to South America and is a frequent invader in Louisiana. Vasey Grass thrives in open, moist to wet disturbed areas and is commonly seen on roadsides and in neglected agricultural fields where it can be problematic for land managers (Allen et. al. 2004). On grazed lands it is avoided by livestock due to its unpalatability, allowing it to freely proliferate on rangeland and pasture. Vasey Grass requires soil disturbance to gain a foothold, and will not often invade undisturbed high quality grasslands, with the possible exception of wetter prairies. However, as many remaining native



Distribution from Thomas and Allen (1993)

grasslands are regularly disturbed, this species poses a threat to habitats that are valuable though slightly degraded.

Distribution: Statewide.

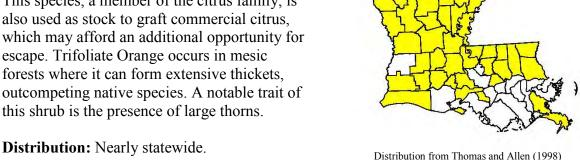
Communities/Species Impacted: Natural communities impacted include: Calcareous Prairie, Coastal Prairie, Eastern and Western Longleaf Pine Flatwoods Savanna. Vasey Grass can also be found in disturbed areas throughout the state.

Research Needs & Management Actions:

• Conduct research to determine the effects of resting land from grazing combined with prescribed fire on the abundance and persistence of Vasey Grass.

24. Trifoliate Orange (*Poncirus trifoliata*):

Trifoliate Orange is native to China, and was introduced as an ornamental and hedge plant. This species, a member of the citrus family, is also used as stock to graft commercial citrus, which may afford an additional opportunity for escape. Trifoliate Orange occurs in mesic forests where it can form extensive thickets. outcompeting native species. A notable trait of this shrub is the presence of large thorns.



Communities/SGCN Impacted: Natural communities impacted include: Bottomland Hardwood Forest, Hardwood Flatwoods, Hardwood Slope Forest, and Southern Mesophytic Forest.

- Support chemical control of this species.
- Conduct research to document habitat recovery following control of Trifoliate Orange, especially where dense thickets were eliminated.

25. Kudzu (*Pueraria montana*): Kudzu is a fast growing deciduous legume that spreads by twining, and will blanket large expanses if left uncontrolled. These monospecific expanses may suppress all other vegetation, leading to decreased structural and species diversity. Kudzu thrives in open disturbed areas and is typically seen on forest edges, abandoned fields, and roadsides (Munger 2002). Kudzu is susceptible to Asian Soybean Rust (Benedict 2009) and Tobacco Ringspot Virus (Khankhum

et al. 2013) making it a potential conduit for the

infection of valuable economic crops or native

Distribution from Thomas and Allen (1998)

legumes important to wildlife. In a study by Hickman

et al. (2012), Kudzu was discovered to reduce air quality by increasing nitrogen cycling in soils, causing soils to increase emissions of nitric oxide.

Distribution: Widely distributed throughout the state.

Communities/Species Impacted: Natural communities impacted include: Southern Mesophytic Hardwood Forest, Bottomland Hardwood Forest, and Batture. This species requires disturbance, such as a canopy gap, to gain a foothold. In Louisiana, it typically dominates disturbed waste areas such as roadsides or eroded slopes.

- Support control of this species using a variety of techniques (e.g., herbicide application, mechanical control, prescribed burning, and grazing) as appropriate for the affected habitat.
- Document habitat responses following control efforts.

26. McCartney Rose (Rosa bracteata):

McCartney Rose is a densely prickly evergreen shrub that grows in clumps, and produces arching and climbing stems or canes. If left uncontrolled, this plant can reach up to 11.5 feet in height (Global Invasive Species Database 2005). McCartney Rose was introduced in the U.S. as an ornamental. Now a problematic weed, it has become nearly impossible to eradicate from the landscape (Enloe et al. 2013). McCartney Rose thrives in open sun in frequently disturbed areas and is drought and fire tolerant. This species is often very conspicuous on excessively grazed rangelands and pastures and persists when cultivated



Distribution from Thomas and Allen (1998)

and

then abandoned. McCartney Rose forms dense thickets that suppress native, desirable vegetation. Wildlife and cattle readily consume the rose hips (fruits) and subsequently spread seeds. McCartney Rose also spreads vegetatively through canes rooting at the nodes (Enloe et.al. 2013).

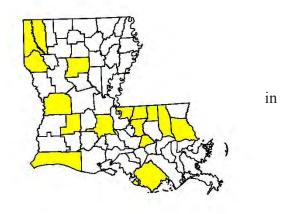
Distribution: Widely distributed.

Communities/Species Impacted: Natural communities impacted include: Coastal Prairie, Eastern and Western Longleaf Pine Flatwoods Savanna, and Eastern and Western Upland Longleaf Pine Woodland. McCartney Rose requires disturbance for establishment and does not readily invade high quality habitat.

- Conduct research to determine the combined effects of herbicide application and prescribed fire on McCartney Rose.
- Encourage grazing schemes that sustainably utilize native grass forage and limit invasion of McCartney Rose and other weeds.

27. Cherokee Rose (Rosa laevigata):

Cherokee Rose is native to China, and like many non-native plants, was brought to the U.S. as an ornamental. Cherokee Rose is a prickly evergreen sprawling shrub or high climbing vine. Cherokee Rose can be found sunny disturbed areas along edges of forests, savannas, rangelands, and pastures, along streams, and in utility rights-of-way. Since it thrives on edges, it is reasonable to expect Cherokee Rose to colonize canopy gaps in forests and possibly hinder forest regeneration.



Distribution from Thomas and Allen (1998)

Distribution: Widely scattered; well established and frequent in West Feliciana Parish in Tunica Hills.

Communities/Species Impacted: Natural communities impacted include: Southern Mesophytic Forest, Small Stream Forest, and Eastern and Western Longleaf Pine Flatwoods Savannas.

Research Needs & Management Actions:

• Conduct research on control methods of this species and document habitat response following control of large infestations.

28. Chinese Tallow Tree (*Triadica sebifera*):

Chinese Tallow (a.k.a. Chicken Tree or Popcorn Tree) is one of our most serious invasive species of mesic and wet forests and grasslands. Native to East Asia, it has been present in the southeastern U.S. since the late 1700s, when it was introduced as an ornamental. The persistent seeds account for the common name Popcorn Tree. Chinese Tallow Tree is an invader of disturbed areas but can also appear in undisturbed forests. This species utilizes disturbed areas such as utility corridors to penetrate forest interiors. In the historical range of Coastal Prairie, it is a major weed of old fields,



Distribution from Thomas and Allen (1996) and additional field observations.

pastures, and rangeland. Neglected fields can be dominated by Chinese Tallow Tree. Shallow wetlands such as Flatwoods Ponds, especially in the absence of frequent prescribed fire, can also become tallow thickets.

Distribution: Statewide.

Communities/Species Impacted: Natural communities impacted include: Bottomland Hardwood Forest, Coastal Prairie, Cypress-Tupelo-Blackgum Swamp, Ephemeral Pond, Live Oak Natural Levee Forest, Eastern and Western Longleaf Pine Flatwoods Savanna, and Small Stream Forest.

Research Needs & Management Actions:

• Encourage use of prescribed fire in rangeland and pasture management to limit recruitment of Chinese Tallow Tree in these grasslands.

29. Smut Grass (Sporobolus indicus):

Godfrey and Wooten (1979) report Smut Grass to be native to tropical Asia, although it may be native to tropical regions worldwide (Peterson et al. 2003). Smut Grass grows to nearly three feet tall and typically occupies disturbed or compacted soils. This species is often infected by *Curvularia ravenelii*, a black fungus which causes False Smut Disease (hence the common name Smut Grass). Smut Grass forms dense clumps, excluding native vegetation and decreasing diversity. The presence of Smut Grass on pasture and rangeland indicates excessive grazing, as this exposes bare soil,



Distribution from Allen et al. (2004)

creating ideal conditions for Smut Grass seed germination. One individual can produce up to 45,000 seeds per year that easily attach to animals and are carried by wind and water. Smut Grass seeds can survive in soil for more than 2 years (Davy et. al. 2012). Its prolific seed production, seed size, and lifespan contribute to its success as an invasive.

Distribution: Nearly statewide; particularly common in excessively grazed pasture and rangelands.

Communities/Species Impacted: Natural communities impacted include: Coastal Prairie, Saline Prairie, and Calcareous Prairie. This species indicates disturbance, and does not readily invade high quality grasslands.

- Work with landowners to establish grazing schemes that avoid overgrazing high quality native grasses, precluding the establishment of vigorous stands of Smut Grass.
- Conduct research examining the effects of resting grazing lands and employing prescribed fire on the abundance and persistence of Smut Grass.

30. Tungoil Tree (*Vernicia fordii*): Tungoil Tree is a small deciduous tree native to China that has been cultivated for tung oil, a component in lacquers, varnishes, polishes, and other products. Dense Tungoil Tree stands may represent abandoned plantations. A distinctive feature is the presence of two red glands located on the petiole (leaf stalk) at the junction with the leaf blade. All parts of the plant are toxic, especially the fruits and seeds.

Distribution: Widely distributed. Tungoil Tree occurs in mesic soils and is most prevalent in the Florida Parishes.



Distribution from Thomas and Allen (1996)

Communities/Species Impacted: Natural communities impacted include: Eastern Upland Longleaf Pine Woodland, Mixed Hardwood-Loblolly Pine Forest, Shortleaf Pine-Oak-Hickory Woodland, Southern Mesophytic Hardwood Forest, and Small Stream Forest.

- Support site-level control of Tungoil Tree and document habitat responses following control efforts.
- Educate the public regarding the negative impacts of using this species as an ornamental.

31. Elephant Ear (Colocasia esculenta):

Elephant Ear, also called Wild Taro, is a Southeast Asian native that is cultivated in many areas for its edible corms. It is very frequent in southern Louisiana where it often forms dense stands along shorelines and in Cypress-Tupelo-Blackgum Swamps, displacing native vegetation. In some areas of southern Louisiana, this species has become abundant that control is no longer practical.



Distribution: Scattered statewide, but most abundant in the southern half of the state.

Communities/Species Impacted: Natural communities impacted include: all freshwater wetland habitats, including Cypress-Tupelo-Blackgum Swamp. Elephant Ear can also be found along the shorelines of sluggish waterways throughout the state.

- Discourage use of this species as an ornamental.
- Control local infestations with a combination of digging corms from soil and application of glyphosate plus surfactant (MacDonald et al. 2008).
- Conduct research to determine habitat responses following implementation of control efforts.

32. Brazilian Waterweed (*Egeria densa***):** This species is also known as Common Waterweed or Brazilian Elodea and prefers slow-moving waters

of sluggish streams, ponds, and lakes.

Establishment in natural ecosystems is likely due to dumping from aquaria. However, this species has also been intentionally introduced, as it was once thought to aid in the control of mosquito larvae due to its oxygenating properties. Brazilian Waterweed has the ability to spread vegetatively, which can happen via currents, boats, and trailers. This plant forms dense mats near the surface of the water, smothering native vegetation and degrading water quality and fish habitat. Although some states have



Distribution from field observations by LDWF Fisheries Staff.

placed restrictions on the sale and transport of this plant, it remains one of the most widely distributed and utilized aquarium oxygenator plants.

Distribution: Found in scattered areas around the state.

Communities/Species Impacted: Cypress-Tupelo-Blackgum Swamp, other lentic water bodies, and slow-moving waterways throughout the state.

- Control with herbicides that are known to be effective against Brazilian Waterweed.
- Support research into temperature and salinity tolerance of this species.
- Conduct research to determine more cost effective methods of control, including alternative herbicides and the use of additional biological controls.

33. Water Hyacinth (Pontederia crassipes):

Native to South America, Water Hyacinth was first introduced into the U.S. as an ornamental plant at the World's Industrial and Cotton Centennial Exposition in New Orleans in 1884-1885. Because of its attractive purple flowers, Water Hyacinth quickly became popular among gardeners and landscapers. Water Hyacinth frequently clogs bayous and canals, impedes boat traffic, slows water currents, and blocks sunlight to native submersed aquatic vegetation (SAV) which degrades water quality and harms wildlife. Decomposition of Water Hyacinth lowers dissolved oxygen levels, thus negatively affecting aquatic wildlife.



Distribution from field observations by LDWF Fisheries Staff.

Distribution: Statewide.

Communities/Species Impacted: Native fauna and all native freshwater communities are negatively impacted. Additionally, those species that require a substantial open water habitat component are negatively impacted by the dense mats formed by this species.

- Water Hyacinth infestations can be controlled with herbicides, as well as drawdowns. Water Hyacinth Weevils (*Neochetina eichhorniae* and *Neochetina bruchi*) are established throughout the state and do reduce the reproductive capacity and growth rate of this plant.
- Fund research to investigate Water Hyacinth as a potential component of biofuels.
- Conduct research on new herbicides to determine the efficacy and cost effectiveness versus current options.
- Conduct research into the long term effectiveness of biological control agents, and promote the use of such control when appropriate.
- Continue efforts to educate the public regarding the threats this species poses.

34. Hydrilla (*Hydrilla verticillata*): A native of Asia, Hydrilla is a rooted aquatic weed found in a variety of aquatic habitats, including both shallow and deep areas. In areas, Hydrilla can form extremely dense mats. Hydrilla can adversely affect water quality by shading out native vegetation and lowering dissolved oxygen concentrations, which may lead to fish kills. Hydrilla was likely introduced via dumping from aquaria or intentional planting. This species spreads easily between water bodies via boats and trailers.



Distribution from field observations by LDWF Fisheries Staff.

Distribution: Nearly statewide.

Communities/Species Impacted: All freshwater habitats, particularly those with slow-moving water, such as Oxbows and Cypress-Tupelo-Blackgum Swamps. Hydrilla can exclude native aquatic plants, and lead to low levels of dissolved oxygen, causing negative impacts to native invertebrates and fishes.

- Control using herbicides, drawdowns, and other known effective methods.
- Conduct research to identify new herbicides which would be more cost effective than current options.
- Conduct research into the long term effectiveness of biological controls.
- Continue efforts to educate the public about the threats this species poses.

35. Yellow Flag Iris (*Iris pseudacorus*): Yellow Flag Iris is an exotic invasive mainly found in wetland habitats, typically growing on edges of lakes, ponds, and streams, or in swamps. Drought tolerance and its ability to withstand extended periods of anoxia make it a fierce competitor against native plants. Some possible negative effects of a Yellow Flag Iris infestation include reduced waterfowl habitat (Stone 2009) and displacement of native irises occurring in the same habitats. Yellow Flag Iris spreads mainly via rhizomes which allow it to quickly form large stands. Introduction to new areas may occur if rhizome fragments or seed are carried downstream or by a storm event (Ramey and Peichel 2001).



Distribution from Thomas and Allen (1993)

Distribution: Infrequent and scattered.

Communities/Species Impacted: Natural communities impacted include: Cypress-Tupelo-Blackgum Swamp and Freshwater Marsh.

Research Needs & Management Actions:

• Increase awareness of the potential negative effects of this species when used as an ornamental, and promote the use of native irises as an alternative.

36. Torpedo Grass (*Panicum repens*): Torpedo Grass superficially resembles a much larger version of Bermuda Grass (*Cynodon dactlyon*). Torpedo Grass is invasive due to its rapid growth by torpedo-like rhizomes. This species can form dense stands in a variety of habitats, from sandy Gulf beaches to river, lake, and pond shorelines. In the latter settings, Torpedo Grass can dominate and actually grow out into the water. Torpedo Grass can rapidly invade and dominate disturbed sandy soils, including dredge spoil islands.



Distribution from Allen et al. (2004) and specimens housed at LSU Herbarium.

Distribution: Primarily the southern part of Louisiana, with scattered records elsewhere.

Communities/Species Impacted: Natural communities impacted include: Barrier Island, Coastal Dune Grassland, Lakes, Ponds, Louisiana Beach, Vegetated Pioneer Emerging Delta, and Sandbars.

Research Needs & Management Actions:

• Conduct research to determine alternative herbicides that may be effective in controlling this species with minimal impact to non-target species.

37. Common Salvinia (Salvinia minima): A floating fern, Common Salvinia is also known as Water Spangles or Water Fern. Common Salvinia forms dense mats that exclude native plants, and has negative impacts on wildlife. This Central and South American native has been cultivated in the U.S. since the 1880s for water gardens, and how it was likely accidentally introduced into the wild. This species is often spread via boats and trailers. Common Salvinia was first documented near Bayou Teche in 1980, and has since become a statewide problem.



Distribution from field observations by LDWF Fisheries Staff.

Distribution: Nearly statewide.

Communities/Species Impacted: Common Salvinia impacts all aquatic systems, including Lakes and Ponds, Cypress-Tupelo-Blackgum Swamps, and Freshwater Marsh.

- Continue efforts in conjunction with LSU Agricultural Center, U.S. Army Corps of Engineers Research and Development Center, and other partners to establish the Florida Salvinia Weevil (*Cyrtobagous salviniae*) as a form of biological control.
- Common Salvinia can be controlled with foliar applications of herbicide and surfactant mixtures. Water level fluctuation has also proven to be an effective and cost efficient control method for this species.
- Conduct research to identify more cost-effective methods of control, including alternative herbicides and additional biological control agents.

38. Giant Salvinia (*Salvinia molesta*): Giant Salvinia was likely brought to the U.S. as an aquarium plant, and subsequently introduced into the wild via dumping or intentional release. Giant Salvinia is spread via vegetative growth, by wind and currents, and by inadvertent

Giant Salvinia is spread via vegetative growth, by wind and currents, and by inadvertent transport by boats and trailer. This is a free-floating species that can double in biomass every three to five days under ideal conditions. Giant Salvinia can quickly take over canals, lakes, and bayous, displacing native vegetation. This species does particularly well in slow-moving water, such as that found in many Louisiana bayous, Cypress-Tupelo-Blackgum Swamps, and



Distribution from field observations by LDWF

marshes. Giant Salvinia was first documented in Louisiana at Toledo Bend Reservoir around 1998, and has since expanded throughout the state.

Distribution: Nearly statewide.

Communities/Species Impacted: Giant Salvinia impacts all aquatic systems, including Cypress-Tupelo-Blackgum Swamp, Lakes and Ponds, and Freshwater Marsh.

- Continue efforts in conjunction with LSU Agricultural Center, U.S. Army Corps of Engineers Research and Development Center, and other partners to establish the Florida Salvinia Weevil (*Cyrtobagous salviniae*) as a form of biological control.
- Continue research to develop a cold tolerant weevil biotype that may be able to survive in north Louisiana.
- Giant Salvinia is controlled with foliar applications of a mixture of herbicide and surfactants. Water level fluctuations have also proven to be an effective and cost efficient control method for this species.
- Conduct research to identify more cost-effective and sustainable control methods.

This Page Intentionally Left Blank

APPENDIX I. SGCN LIST

Mollusks				
Common Name	Scientific Name	G-Rank	S-Rank	Federal Status
Mucket	Actinonaias ligamentina	G5	S1	
Rayed Creekshell	Anodontoides radiatus	G3	S2	
Western Fanshell	Cyprogenia aberti	G2G3Q	SH	
Butterfly	Ellipsaria lineolata	G4G5	S1	
Elephant-ear	Elliptio crassidens	G5	S3	
Spike	Elliptio dilatata	G5	S2S3	
Texas Pigtoe	Fusconaia askewi	G2G3	S3	
Ebonyshell	Fusconaia ebena	G4G5	S3	
Round Pearlshell	Glebula rotundata	G4G5	S4	
Pink Mucket	Lampsilis abrupta	G2	S1	Endangered
Plain Pocketbook	Lampsilis cardium	G5	S1	
Southern Pocketbook	Lampsilis ornata	G5	S3	
Sandbank Pocketbook	Lampsilis satura	G2	S2	
Fatmucket	Lampsilis siliquoidea	G5	S2	
White Heelsplitter	Lasmigona complanata	G5	S1	
Black Sandshell	Ligumia recta	G4G5	S1	
Louisiana Pearlshell	Margaritifera hembeli	G1	S1	Threatened
Southern Hickorynut	Obovaria jacksoniana	G2	S1S2	
Hickorynut	Obovaria olivaria	G4	S1	
Alabama Hickorynut	Obovaria unicolor	G3	S1	
Mississippi Pigtoe	Pleurobema beadleianum	G3	S2	
Louisiana Pigtoe	Pleurobema riddellii	G1G2	S1S2	
Pyramid Pigtoe	Pleurobema rubrum	G2G3	S2	
Texas Heelsplitter	Potamilus amphichaenus	G1G2	SH	
Fat Pocketbook	Potamilus capax	G2	S1	Endangered
Inflated Heelsplitter	Potamilus inflatus	G1G2Q	S1	Threatened
Ouachita Kidneyshell	Ptychobranchus occidentalis	G3G4	S1	
Rabbitsfoot	Quadrula cylindrica	G3G4	S1	Threatened
Monkeyface	Quadrula metanevra	G4	S1	
Southern Creekmussel	Strophitus subvexus	G3	S1	
Creeper	Strophitus undulatus	G5	S2	
Fawnsfoot	Truncilla donaciformis	G5	S3	
Southern Rainbow	Villosa vibex	G5Q	S2	
Silty Hornsnail	Pleurocera canaliculata	G5	S2	

Flamed Tigersnail	Anguispira alternata	G5	S1
Bay Scallop	Argopecten irradians	G5	S1
Sawtooth Penshell	Atrina serrata	G5	S1
Half-Naked Penshell	Atrina seminude	GNR	S1
Channeled Whelk	Busycotypus canaliculatus	GNR	S1
Lightning Whelk	Busycon sinistrum	GNR	S1
Crustaceans			
Common Name	Scientific Name	G-Rank	S-Rank
Teche Painted Crawfish	Orconectes hathawayi	G3	S3
Calcasieu Painted Crawfish	Orconectes blacki	G2	S1
Pontchartrain Painted Crawfish	Orconectes hobbsi	G4Q	S3
Kisatchie Painted Crawfish	Orconectes maletae	G2	S2
Sabine Fencing Crawfish	Faxonella beyeri	G4	S2
Ouachita Fencing Crawfish	Faxonella creaseri	G2	S2
Caddo Chimney Crawfish	Procambarus machardyi	G1G2	S1
Gulf Crawfish	Procambarus shermani	G4	S2
Ribbon Crawfish	Procambarus bivittatus	G5	S2
Twin Crawfish	Procambarus geminus	G3G4	S2
Javelin Crawfish	Procambarus jaculus	G4	S1
Flatnose Crawfish	Procambarus planirostris	G4	S3
Vernal Crawfish	Procambarus viaeviridis	G5	S1
Southwestern Creek Crawfish	Procambarus dupratzi	G5	S2
Elegant Creek Crawfish	Procambarus elegans	G4	S2
Pearl Blackwater Crawfish	Procambarus penni	G3	S3
Calcasieu Creek Crawfish	Procambarus pentastylus	G3	S3
Flatwoods Digger	Fallicambarus oryktes	G4	S2
Pine Hills Digger	Fallicambarus dissitus	G4	S2
Old Prairie Digger	Fallicambarus macneesei	G3	S2
Beach Ghost Shrimp	Callichirus islagrande	GNR	SU
Carolinian Ghost Shrimp	Callichirus major	GNR	SU
Peppermint Shrimp	Lysmata wurdemanni	GNR	SU
Estuarine Ghost Shrimp	Lepidophthalmus louisianensis	GNR	SU
Non-crustacean Arthropods			
Common Name	Scientific Name	G-Rank	S-Rank
Texas Brown Tarantula	Aphonopelma hentzi	GNR	S3
Southern Unstriped Scorpion	Vaejovis carolinianus	G5	S1
Yellow Brachycercus Mayfly	Sparbarus flavus	G4Q	S2
Hodges' Clubtail	Gomphus hodgesi	G3	S1
Southern Snaketail	Ophiogomphus australis	G1G2	S1
Pitcher Plant Spiketail	Cordulegaster sarracenia	Gl	S1

Texas Emerald	Somatochlora margarita	G2	S2
Texas Forestfly	Amphinemura texana	G3	S3
Masked Springfly	Helopicus bogaloosa	G3	S2
Louisiana Needlefly	Leuctra szczytkoi	G2	S1
Eastern Beach Tiger Beetle	Habroscelimorpha dorsalis venusta	G3G4T3T4	S2
White Sand Tiger Beetle	Ellipsoptera wapleri	G3G4	S2S3
Sandbar Tiger Beetle	Ellipsoptera blanda	G3G4	S3
Cajun Tiger Beetle	Dromochorus pilatei	G4	S3
Saline Prairie Scarab Beetle	Ataenius robustus	GNR	S1
Little Dubiraphian Riffle Beetle	Dubiraphia parva	G1G3	S1
Six-banded Longhorn Beetle	Dryobius sexnotatus	GNR	S1
Florida Harvester Ant	Pogonomyrmex badius	G5	S1
Comanche Harvester Ant	Pogonomyrmex comanche	G2G3	S2
American Bumble Bee	Bombus pensylvanicus	G3G4	S3S4
Schoolhouse Springs Net-spinning Caddisfly	Diplectrona rossi	G1	S1
Morse's Net-spinning Caddisfly	Cheumatopsyche morsei	G1G3	S1
Holzenthal's Philopotamid Caddisfly	Chimarra holzenthali	G1G2	S1
Ceraclean Caddisfly	Ceraclea spongillovorax	G3G4	S2
Spring-loving Psiloneuran Caddisfly	Agarodes libalis	G3	S1
Molson's Microcaddisfly	Hydroptila molsonae	G2G3	S1
Schoolhouse Springs Purse Casemaker Caddisfly	Hydroptila ouachita	G1G2	S1
Hydroptilad Caddisfly	Hydroptila poirrieri	G2	S2
Frosted Elfin	Callophrys irus	G3	S2S3
Little Metalmark	Calephelis virginiensis	G4	S4
Creole Pearly-eye	Lethe creola	G3G4	S3
Georgia Satyr	Neonympha areolatus	G3G4	S3
Mottled Duskywing	Erynnis martialis	G3	S3
Wild Indigo Duskywing	Erynnis baptisiae	G5	S2S3
Lace-winged Roadside-Skipper	Amblyscirtes aesculapius	G3G4	S3
Dusky Roadside-Skipper	Amblyscirtes alternata	G2G3	S2S3
Celia's Roadside-Skipper	Amblyscirtes celia	G4	SU
Pepper and Salt Skipper	Amblyscirtes hegon	G5	SU
Arogos Skipper	Atrytone arogos	G3	S1
Dusted Skipper	Atrytonopsis hianna	G4G5	S3
Bay Skipper	Euphyes bayensis	G2G3	S1
Palatka Skipper	Euphyes pilatka	G3G4	S1
Dion Skipper	Euphyes dion	G4	SU
Cobweb Skipper	Hesperia metea	G4	SU
Obscure Skipper	Panoquina panoquinoides	G5	S1

Meske's Skipper	Hesperia meskei	G3G4	S1	
Yucca Giant-Skipper	Megathymus yuccae	G5	S1	
Strecker's Giant-Skipper	Megathymus streckeri	G5	S1	
Falcate Orangetip	Anthocharis midea	G4G5	S4?	
Monarch	Danaus plexippus	G4	S4	
Western Pygmy Blue	Brephidium exilis	G5	S1S2	
Eastern Pygmy Blue	Brephidium pseudofea	G5	S1S2	
Seminole Texan Crescent	Anthanassa texana seminole	G5T3T4	S3	
King's Hairstreak	Satyrium kingi	G3G4	SU	
Appalachian Brown	Lethe appalachia	G4	SU	
Gulf Pine Sphinx	Lapara phaeobrachycerous	G3G4	S3	
Louisiana Eyed Silkmoth	Automeris louisiana	G1G3	S1	
Brou's Mallow Moth	Bagisara brouana	G3	S3	
Nutmeg Underwing	Catocala atocala	G3G4	S1S2	
Inland Fishes		,		
Common Name	Scientific Name	G-Rank	S-Rank	
Gulf Sturgeon	Acipenser oxyrinchus desotoi	G3T2	S1	Threatened
Pallid Sturgeon	Scaphirhynchus albus	G2	S1	Endangered
Shovelnose Sturgeon	Scaphirhynchus platorynchus	G4	S4	Threatened (S/A)
Paddlefish	Polyodon spathula	G4	S4	
American Eel	Anguilla rostrata	G4	S4	
Alabama Shad	Alosa alabamae	G2G3	S1	
Central Stoneroller	Campostoma anomalum	G5	S2	
Bluntface Shiner	Cyprinella camura	G5	S2	
Steelcolor Shiner	Cyprinella whipplei	G5	S2	
Clear Chub	Hybopsis winchelli	G5	S3	
Sturgeon Chub	Macrhybopsis gelida	G3	SU	
Shoal Chub	Macrhybopsis hyostoma	G5	S3	
Sicklefin Chub	Macrhybopsis meeki	G3	SU	
Longjaw Minnow	Notropis amplamala	G5	S3	
Bigeye Shiner	Notropis boops	G5	S3	
Ironcolor Shiner	Notropis chalybaeus	G4	S3	
Chub Shiner	Notropis potteri	G4	S3	
Suckermouth Minnow	Phenacobius mirabilis	G5	S1	
Bluehead Shiner	Pteronotropis hubbsi	G3	S2	
Flagfin Shiner	Pteronotropis signipinnis	G5	S2	
Bluenose Shiner	Pteronotropis welaka	G3G4	S2	
Blue Sucker	Cycleptus elongatus	G3G4	S3	
Southeastern Blue Sucker	Cycleptus meridionalis	G3G4	S1	
	Moxostoma carinatum	G4	S1	1

Frecklebelly Madtom	Noturus munitus	G3	S1	
Broadstripe Topminnow	Fundulus euryzonus	G3	S2	
Gulf Pipefish	Syngnathus scovelli	G5	S4	
Western Sand Darter	Ammocrypta clara	G3	S2	
Crystal Darter	Crystallaria asprella	G3	S2	
Redspot Darter	Etheostoma artesiae	G5	S3	
Rainbow Darter	Etheostoma caeruleum	G5	S2	
Gumbo Darter	Etheostoma thompsoni	GNR	S2	
Pearl Darter	Percina aurora	G1	SH	Proposed Threatened
Channel Darter	Percina copelandi	G4	S2	
Freckled Darter	Percina lenticula	G3	S1	
Bigscale Logperch	Percina macrolepida	G5	S2	
Gulf Logperch	Percina suttkusi	G5	S2	
Stargazing Darter	Percina uranidea	G3	SU	
Saddleback Darter	Percina vigil	G5	S3	
Marine Fishes				
Common Name	Scientific Name	G-Rank	S-Rank	
Lemon Shark	Negaprion brevirostris	GNR	S3	
Smalltooth Sawfish	Pristis pectinata	G1G3	S1	Endangered
Tarpon	Megalops atlanticus	G5	S3	
Gold Brotula	Gunterichthys lonigpenis	GQ	SU	
Diamond Killifish	Adinia xenica	G5	S4	
Saltmarsh Topminnow	Fundulus jenkinsi	G3	S3	
Bayou Killifish	Fundulus pulvereus	G5	S4	
Dwarf Seahorse	Hippocampus zosterae	GNR	SNR	
Opossum Pipefish	Microphis brachyurus	G4G5	SU	
Chain Pipefish	Syngnathus louisianae	GNR	S4	
Texas Pipefish	Syngnathus texanus	G1	SU	
Goliath Grouper	Epinephelus itajara	G2	S1	
Large-scaled Spinycheek Sleeper	Eleotris amblyopsis	G5	S4	
Emerald Sleeper	Erotelis smaragdus	GNR	SU	
Frillfin Goby	Bathygobius soporator	GNR	S4	
Violet Goby	Gobioides broussonnetii	G5	S4	
Broad Flounder	Paralichthys squamilentus	GNR	SU	
Southern Puffer	Sphoeroides nephelus	G5	S5	
Amphibians and Reptiles	1		_	
Common Name	Scientific Name	G-Rank	S-Rank	
Eastern Tiger Salamander	Ambystoma tigrinum	G5	S1	
Four-toed Salamander	Hemidactylium scutatum	G5	S1	
Holbrook's Southern Dusky Salamand	er Desmognathus auriculatus	G5	S1	

Southern Red-backed Salamander	Plethodon serratus	G5	S1	
Webster's Salamander	Plethodon websteri	G3G4	S1	
Louisiana Slimy Salamander	Plethodon kisatchie	G3G4	S1	
Gulf Coast Mud Salamander	Pseudotriton montanus flavissimus	G5T4	S1	
Southern Red Salamander	Pseudotriton ruber vioscai	G5T4T5	S2	
Small-mouthed Salamander	Ambystoma texanum	G5	S3	
Gulf Coast Waterdog	Necturus beyeri	G4	S3	
Red River Mudpuppy	Necturus maculosus louisianensis	G5T4	S3	
Spotted Dusky Salamander	Desmognathus conanti	G5	S4	
Southern Two-lined Salamander	Eurycea cirrigera	G5	S4	
Three-lined Salamander	Eurycea guttolineata	G5	S4	
Ornate Chorus Frog	Pseudacris ornata	G5	SH	
Strecker's Chorus Frog	Pseudacris streckeri	G5	S1	
Eastern Spadefoot	Scaphiopus holbrookii	G5	S3	
Hurter's Spadefoot	Scaphiopus hurterii	G5	S3	
Southern Toad	Anaxyrus terrestris	G5	S3	
Gray Treefrog	Hyla versicolor	G5	S4	
Dusky Gopher Frog	Lithobates sevosus	G1	SH	Endangered
Southern Crawfish Frog	Lithobates areolatus areolatus	G4	S1	
Loggerhead Sea Turtle	Caretta caretta	G3	S1B, S3N	Threatened
Green Sea Turtle	Chelonia mydas	G3	SIN	Threatened
Atlantic Hawksbill Sea Turtle	Eretmochelys imbricata imbricata	G3T3Q	SZ	Endangered
Kemp's Ridley Sea Turtle	Lepidochelys kempii	G1	S1B, S3N	Endangered
Alligator Snapping Turtle	Macrochelys temminckii	G3G4	S3	
Smooth Softshell	Apalone mutica	G5	S3	
Southern Painted Turtle	Chrysemys dorsalis	G5	S4	
Leatherback Sea Turtle	Dermochelys coriacea	G2	SZ	Endangered
Ringed Map Turtle	Graptemys oculifera	G2	S2	Threatened
Ouachita Map Turtle	Graptemys ouachitensis	G5	S3	
Sabine Map Turtle	Graptemys sabinensis	G5T5	S3	
Pearl River Map Turtle	Graptemys pearlensis	G2G3	S3	
Western Chicken Turtle	Deirochelys reticularia miaria	G5	S2	
Mississippi Diamond-backed Terrapin	Malaclemys terrapin pileata	G4T3Q	S3	
Ornate Box Turtle	Terrapene ornata	G5	S1	
Gulf Coast Box Turtle	Terrapene carolina major	G5	S4	
Stripe-necked Musk Turtle	Sternotherus minor peltifer	G5	S1	
Razor-backed Musk Turtle	Sternotherus carinatus	G5	S4	
Gopher Tortoise	Gopherus polyphemus	G3	S1	Threatened
Six-lined Racerunner	Aspidoscelis sexlineata	G5	S5	
Western Slender Glass Lizard	Ophisaurus attenuatus attenuatus	G5T5	S3	

Eastern Glass Lizard	Ophisaurus ventralis	G5	S3	
Southern Prairie Skink	Plestiodon septentrionalis obtusirostris	G5T5	S1	
Coal Skink	Plestiodon anthracinus	G5	S3	
Texas Horned Lizard	Phrynosoma cornutum	G4G5	SX	
Eastern Wormsnake	Carphophis amoenus amoenus	G5	S5	
Western Wormsnake	Carphophis vermis	G5	S1	
Common Rainbow Snake	Farancia erytrogramma erytrogramma	G4	S2	
Eastern Hog-nosed Snake	Heterodon platirhinos	G5	S3	
Scarlet Kingsnake	Lampropeltis elapsoides	G5	S4	
Northern Mole Kingsnake	Lampropeltis rhombomaculata	G5T5	S1S2	
Eastern Milksnake	Lampropeltis triangulum	G5	S3	
Gulf Saltmarsh Snake	Nerodia clarkii clarkii	G4	S3S4	
Common Watersnake	Nerodia sipedon	G5	S4	
Black Pinesnake	Pituophis melanoleucus lodingi	G4T2T3	S1	Threatened
Louisiana Pinesnake	Pituophis ruthveni	G2	S2	Threatened
Pine Woods Littersnake	Rhadinaea flavilata	G4	S1	
Southeastern Crowned Snake	Tantilla coronata	G5	S1	
Flat-headed Snake	Tantilla gracilis	G5	S4	
Harlequin Coralsnake	Micrurus fulvius	G5	S2	
Eastern Diamond-backed Rattlesnake	Crotalus adamanteus	G4	S1	
Timber Rattlesnake	Crotalus horridus	G4	S3S4	
Pygmy Rattlesnake	Sistrurus miliarius	G5	S2	
Eastern Ribbonsnake	Thamnophis saurita	G5	S4	
Eastern Coachwhip	Coluber flagellum flagellum	G5	S4	
Scarletsnake	Cemophora coccinea	G5	S3	
Birds				
Common Name	Scientific Name	G-Rank	S-Rank	
Mottled Duck	Anas fulvigula	G4	S4	
Northern Pintail	Anas acuta	G5	S5N	
Canvasback	Aythya valisineria	G5	S4N	
Redhead	Aythya americana	G5	S4N	
Lesser Scaup	Aythya affinis	G5	S5N	
Northern Bobwhite	Colinus virginianus	G5	S3	
Wood Stork	Mycteria americana	G4	S3N	
Brown Pelican	Pelecanus occidentalis	G4	S3	
American Bittern	Botaurus lentiginosus	G4	S4N	
Least Bittern	Ixobrychus exilis	G5	S5B	
Little Blue Heron	Egretta caerulea	G5	S3N, S4B	
Reddish Egret	Egretta rufescens	G4	S1	
Glossy Ibis	Plegadis falcinellus	G5	S2	

Roseate Spoonbill	Platalea ajaja	G5	S3	
Osprey	Pandion haliaetus	G5	S3	
Swallow-tailed Kite	Elanoides forficatus	G5	S1S2B	
White-tailed Kite	Elanus leucurus	G5	S1B, S1S2N	
Bald Eagle	Haliaeetus leucocephalus	G5	S3	
Yellow Rail	Coturnicops noveboracensis	G4	S3S4N	
Black Rail	Laterallus jamaicensis	G3G4	S2N, S1B	
Clapper Rail	Rallus crepitans	G5	S5	
King Rail	Rallus elegans	G4	S3B, S4N	
Sandhill Crane	Antigone canadensis	G5	S2N	
Whooping Crane	Grus americana	G1	SXN	Endangered
Snowy Plover	Charadrius nivosus	G3	S1B,S2N	
Wilson's Plover	Charadrius wilsonia	G5	S2B, S1N	
Piping Plover	Charadrius melodus	G3	S2N	Threatened
American Oystercatcher	Haematopus palliatus	G5	S1	
Upland Sandpiper	Bartramia longicauda	G5	S4N	
Long-billed Curlew	Numenius americanus	G5	S5N	
Hudsonian Godwit	Limosa haemastica	G4	S3N	
Marbled Godwit	Limosa fedoa	G5	S4N	
Red Knot	Calidris canutus	G4	S2N	Threatened
Dunlin	Calidris alpina	G5	S5N	
Buff-breasted Sandpiper	Calidris subruficollis	G4	S3N	
Short-billed Dowitcher	Limnodromus griseus	G5	S5N	
American Woodcock	Scolopax minor	G5	S1B, S5N	
Sooty Tern	Onychoprion fuscatus	G5	S1B	
Interior Least Tern	Sternula antillarum athalassos	G4T2Q	S1B	Endangered
Coastal Least Tern	Sternula antillarum	G4	S4B	
Gull-billed Tern	Gelochelidon nilotica	G5	S2	
Caspian Tern	Hydroprogne caspia	G5	S1S2B,S3N	
Common Tern	Sterna hirundo	G5	S1B,S3N	
Forster's Tern	Sterna forsteri	G5	S5	
Royal Tern	Thalasseus maximus	G5	S5	
Sandwich Tern	Thalasseus sandvicensis	G5	S4B	
Black Skimmer	Rynchops niger	G5	S3	
Common Ground-Dove	Columbina passerina	G5	S1B,S2N	
Greater Roadrunner	Geococcyx californianus	G5	S3	
Short-eared Owl	Asio flammeus	G5	S3N	
Chuck-will's-widow	Antrostomus carolinensis	G5	S4B	
Chimney Swift	Chaetura pelagica	G5	S5B	
Red-headed Woodpecker	Melanerpes erythrocephalus	G5	S4	

Red-cockaded Woodpecker	Picoides borealis	G3	S2	Endangered
Crested Caracara	Caracara cheriway	G5	S1	
Southeastern American Kestrel	Falco sparverius paulus	G5T4	S2	
Peregrine Falcon	Falco peregrinus	G4	S3N	
Loggerhead Shrike	Lanius ludovicianus	G4	S4	
Bell's Vireo	Vireo bellii	G5	S1B	
Yellow-throated Vireo	Vireo flavifrons	G5	S4B	
Warbling Vireo	Vireo gilvus	G5	S1B	
White-breasted Nuthatch	Sitta carolinensis	G5	S3	
Brown-headed Nuthatch	Sitta pusilla	G5	S5	
Sedge Wren	Cistothorus platensis	G5	S4N	
Marsh Wren	Cistothorus palustris	G5	S4	
Wood Thrush	Hylocichla mustelina	G5	S4B	
Sprague's Pipit	Anthus spragueii	G4	S2N	
Smith's Longspur	Calcarius pictus	G5	S1N	
Worm-eating Warbler	Helmitheros vermivorum	G5	S3B	
Louisiana Waterthrush	Parkesia motacilla	G5	S3B	
Golden-winged Warbler	Vermivora chrysoptera	G4	S2N	
Prothonotary Warbler	Protonotaria citrea	G5	S5B	
Swainson's Warbler	Limnothlypis swainsonii	G4	S4B	
Kentucky Warbler	Geothlypis formosa	G5	S4B	
American Redstart	Setophaga ruticilla	G5	S3B	
Hooded Warbler	Setophaga citrina	G5	S5B	
Cerulean Warbler	Setophaga cerulea	G4	S2N	
Prairie Warbler	Setophaga discolor	G5	S4B	
Yellow-throated Warbler	Setophaga dominica	G5	S4B	
Bachman's Sparrow	Peucaea aestivalis	G3	S3	
Field Sparrow	Spizella pusilla	G5	S4B,S5N	
Lark Sparrow	Chondestes grammacus	G5	S3	
Grasshopper Sparrow	Ammodramus savannarum	G5	S1B,S3N	
Henslow's Sparrow	Ammodramus henslowii	G4	S3N	
Le Conte's Sparrow	Ammodramus leconteii	G4	S4N	
Nelson's Sparrow	Ammodramus nelsoni	G5	S5N	
Seaside Sparrow	Ammodramus maritimus	G4	S4	
Painted Bunting	Passerina ciris	G5	S5B	
Dickcissel	Spiza americana	G5	S4B	
Eastern Meadowlark	Sturnella magna	G5	S4	
Rusty Blackbird	Euphagus carolinus	G4	S3N	
Mammals				
Common Name	Scientific Name	G-Rank	S-Rank	

West Indian Manatee	Trichechus manatus	G2	SIN	Endangered
Bachman's Fox Squirrel	Sciurus niger bachmani	G5	S5T3	
Eastern Chipmunk	Tamias striatus	G5	S3	
Northern Pygmy Mouse	Baiomys taylori	G4G5	SU	
Hispid Pocket Mouse	Chaetodipus hispidus	G5	S2	
Oak Ridge Pocket Gopher	Geomys breviceps breviceps	G5	S4T1	
Baird's Pocket Gopher	Geomys breviceps sagittalis	G5	S4	
Prairie Vole	Microtus ochrogaster	G5TX	SH	
Golden Mouse	Ochrotomys nuttalli	G5	S4	
Eastern Harvest Mouse	Reithrodontomys humulis	G5	S3	
Southeastern Shrew	Sorex longirostris	G5	S2	
Big Brown Bat	Eptesicus fuscus	G5	S2	
Eastern Pipistrelle	Perimyotis subflavus	G3G4	S4	
Rafinesque's Big-eared Bat	Corynorhinus rafinesquii	G3G4	S4	
Silver-haired Bat	Lasionycteris noctivagans	G4	SZ	
Southeastern Myotis	Myotis austroriparius	G3G4	S4	
Northern Long-eared Bat	Myotis septentrionalis	G1G2	S1	Threatened
Louisiana Black Bear	Ursus americanus luteolus	G5T2	S3	
Long-tailed Weasel	Mustela frenata	G5	S3	
Eastern Spotted Skunk	Spilogale putorius	G4	S1	
Ringtail	Bassariscus astutus	G5	S1	
Bottlenose Dolphin	Tursiops truncatus	G5	S5	
Sperm Whale	Physeter macrocephalus	G3G4	SZ	Endangered
Plants				
Common Name	Scientific Name	G-Rank	S-Rank	
Abbeville Red Iris	Iris X nelsonii	GNA	S1	
Acid-swamp Yellow-eyed-grass	Xyris serotina	G3G4	S1	
Alabama Grape Fern	Botrychium jenmanii	G3G4	S2	
Allegheny-spurge	Pachysandra procumbens	G4G5	S2	
American Alumroot	Heuchera americana	G5	S2	
American Bird's-foot-trefoil	Lotus unifoliolatus	G5	S2	
American Bladdernut	Staphylea trifolia	G5	SH	
American Chaffseed	Schwalbea americana	G2G3	S1	Endangered
American Ginseng	Panax quinquefolius	G3G4	S1	
American Hazelnut	Corylus americana	G5	S1	
American Jointweed	Polygonella americana	G5	S2	
American Pinesap	Monotropa hypopithys	G5	S2	
Apalachicola Doll's-daisy	Boltonia apalachicolensis	G2Q	S1	
Arkansas Caric Sedge	Carex arkansana	G4	S1	
Arkansas Leastdaisy	Chaetopappa asteroides	G5	S1	+

Arkansas Oak	Quercus arkansana	G3	S2	
Arrow-grass	Triglochin striata	G5	S1	
Atlantic Camas	Camassia scilloides	G4G5	S3	
Autumn Coralroot	Corallorhiza odontorhiza	G5	S1	
Awl-shaped Scurfpea	Pediomelum hypogaeum var. subulatum	G5T4	S2	
Barbara's Buttons	Marshallia caespitosa var. signata	G4T4	S1	
Barbed Rattlesnake-root	Prenanthes barbata	G3	S2	
Bay Starvine	Schisandra glabra	G3	S3	
Baygall Caric Sedge	Carex venusta	G4	S1	
Bearded Grass-pink	Calopogon barbatus	G4?	S1	
Berg's Panic Grass	Panicum bergii	GNR	S1	
Big Sandbur	Cenchrus myosuroides	G4	S1	
Bindweed Heliotrope	Heliotropium convolvulaceum	G5	S1	
Birdbill Spike Grass	Chasmanthium ornithorhynchum	G4	S2	
Black Snakeroot	Zigadenus densus	G5	S2	
Black Titi	Cliftonia monophylla	G4G5	S1	
Black-fruited Spike Sedge	Eleocharis melanocarpa	G4	S1	
Bloodroot	Sanguinaria canadensis	G5	S2	
Blue Water-lily	Nymphaea elegans	G4?	S2S4	
Bog Flame Flower	Macranthera flammea	G3	S2	
Bog Moss	Mayaca fluviatilis	G5	S2	
Bog Spicebush	Lindera subcoriacea	G2G3	S1	
Boykin's Milkwort	Polygala boykinii	G4	S1	
Branched Hedge-hyssop	Gratiola ramosa	G4G5	S1S2	
Broadleaf Barbaras-buttons	Marshallia trinervia	G3	S1	
Broad-leaved Spiderwort	Tradescantia subaspera	G5	S2	
Brown-hair Comb Fern	Ctenitis submarginalis	G5	S1	
Bur Oak	Quercus macrocarpa	G5	S1	
Canada Enchanter's-nightshade	Circaea lutetiana ssp. canadensis	G5T5	S2	
Canada Horse-balm	Collinsonia canadensis	G5	S2?	
Canada Spike Sedge	Eleocharis geniculata	G5	S1?	
Canada Wild Ginger	Asarum canadense	G5	S1	
Canby's Bulrush	Schoenoplectus etuberculatus	G3G4	S1	
Carolina Fluff Grass	Tridens carolinianus	G3G4	S2	
Carolina Gentian	Frasera caroliniensis	G5	SH	
Carpenter's Ground-cherry	Physalis carpenteri	G3	S1	
Chapman's Beak Sedge	Rhynchospora chapmanii	G4	S3	
Chapman's Milkwort	Polygala chapmanii	G3G5	S1	
Ciliate Beak Sedge	Rhynchospora ciliaris	G4	S3	
Claspingleaf Pondweed	Potamogeton perfoliatus	G5	SH	

Climbing Bittersweet	Celastrus scandens	G5	S1	
Coast Indigo	Indigofera miniata	G5	S1	
Coastal False Asphodel	Triantha racemosa	G5	S2S3	
Coastal Ground-cherry	Physalis angustifolia	G3G4	S1?	
Coastal Plain Beak Sedge	Rhynchospora stenophylla	G4	S1	
Coastal Plain False Foxglove	Agalinis aphylla	G3G4	S1	
Coastal Plain Lobelia	Lobelia flaccidifolia	G5	S3	
Common Shootingstar	Dodecatheon meadia	G5	S2	
Compact Prairie-clover	Dalea compacta var. pubescens	G5T5	S1	
Cotton-rose	Evax verna	G5	S1	
Cottony Goldenaster	Chrysopsis gossypina ssp. hyssopifolia	G5T3T5	S1	
Crested Coralroot	Hexalectris spicata	G5	S2	
Croomia	Croomia pauciflora	G3	SH	
Cryptic Flat Sedge	Cyperus cephalanthus	G3?Q	S2	
Culver's-root	Veronicastrum virginicum	G4	SH	
Cupleaf Beardtongue	Penstemon murrayanus	G4	S1	
Cypress-knee Sedge	Carex decomposita	G3G4	S3	
Death Camas	Zigadenus leimanthoides	G4Q	S1	
Devil's-bit	Chamaelirium luteum	G5	S2S3	
Dixie Stitchwort	Minuartia muscorum	G4	S3	
Dotted Gayfeather	Liatris punctata	G5	S1	
Downy Prairie-clover	Dalea lanata	G5	S1	
Downy Yellow Violet	Viola pubescens	G5	S1	
Drummond's Nailwort	Paronychia drummondii	G4G5	S2	
Drummond's Sandwort	Minuartia drummondii	G5	S2	
Drummond's Yellow-eyed-grass	Xyris drummondii	G3	S3	
Dune Sandbur	Cenchrus tribuloides	G5	S2	
Durand Oak	Quercus sinuata var. sinuata	G4G5T4	S1	
Dwarf Bulrush	Lipocarpha micrantha	G5	S1	
Dwarf Burhead	Echinodorus tenellus	G5?	SH	
Dwarf Filmy Fern	Trichomanes petersii	G4G5	S2	
Dwarf Gray Willow	Salix humilis var. tristis	G5T4T5	S2	
Earleaf Greenbrier	Smilax auriculata	G4?	S2	
Early Goldenrod	Solidago juncea	G5	S1	
Earth-fruit	Geocarpon minimum	G2	S2	Threatened
East Texas Greenthread	Thelesperma flavodiscum	G4	S1	
Eastern Leatherwood	Dirca palustris	G4	S1	
Elliott's Sida	Sida elliottii	G4G5	SH	
Engelmann's Sea-grass	Halophila engelmannii	G3G5	S1	
Evening Rainlily	Cooperia drummondii	G5	S2	

Fire Pink	Silene virginica	G5	S2	
Flame Hedgehyssop	Gratiola flava	G4	S1	
Flat-fruit Beak Sedge	Rhynchospora compressa	G4	S3	
Flax-leaf False-foxglove	Agalinis linifolia	G4?	S2	
Floating Antler Fern	Ceratopteris pteridoides	G5?	S2	
Floating Manna Grass	Glyceria septentrionalis	G5	S1	
Florida Hedge-hyssop	Gratiola floridana	G4	SH	
Fly-poison	Amianthium muscitoxicum	G4G5	SH	
Four-point Evening Primrose	Oenothera rhombipetala	G4G5	S1?	
Fowl Manna Grass	Glyceria striata	G5	S1	
Fringed Poppy-mallow	Callirhoe digitata	G4	S1	
Georgia Tickseed	Coreopsis nudata	G3?	S2	
Glade Fern	Diplazium pycnocarpon	G5	S2	
Golden Canna	Canna flaccida	G4?	S4?	
Goldencrest	Lophiola aurea	G4	S2S3	
Golden-wave Tickseed	Coreopsis intermedia	G3	S2	
Gopher-apple	Licania michauxii	G4G5	SH	
Granite Gooseberry	Ribes curvatum	G4	S2	
Grapefruit Primrose-willow	Ludwigia sphaerocarpa	G5	S2	
Great Plains Ladies'-tresses	Spiranthes magnicamporum	G4	S2	
Green-fringe Orchid	Platanthera lacera	G5	S1	
Gregg's Amaranth	Amaranthus greggii	G4?	S3	
Grooved Yellow Flax	Linum sulcatum	G5	S1	
Ground-plum	Astragalus crassicarpus var. trichocalyx	G5T5?	S1	
Gulf Bluestem	Schizachyrium maritimum	G3G4Q	S1	
Gulf Spikemoss	Selaginella ludoviciana	G3G4	S1	
Hairy Lipfern	Cheilanthes lanosa	G5	S1	
Hall's Panic Grass	Panicum hallii var. filipes	G5T5	S1	
Hall's Pocket Moss	Fissidens hallii	G2	SH	
Harper's Yellow-eyed-grass	Xyris scabrifolia	G3	S2	
Heartleaf Skullcap	Scutellaria cardiophylla	G4?	S2	
Hemlock Water-parsnip	Sium suave	G5	S1S2	
Hooker's Milkwort	Polygala hookeri	G3	S1	
Illinois Flat Sedge	Cyperus grayoides	G3	S3	
Illinois Pinweed	Lechea racemulosa	G5	SU	
Incised Groovebur	Agrimonia incisa	G3	S1	
Indian Cucumber-root	Medeola virginiana	G5	S1	
Inkberry	Scaevola plumieri	G5	SH	
June Grass	Koeleria macrantha	G5	S1	
Key Grass	Monanthochloe littoralis	G4G5	S1	

Lady Lupine	Lupinus villosus	G5	S2	
Lanceleaved Buckthorn	Rhamnus lanceolata	G5	SH	
Lanceleaved Glade Fern	Diplazium lonchophyllum	G3G5	S1	
Large Beak Sedge	Rhynchospora macra	G3	S3	
Large Clammyweed	Polanisia erosa	G5	S2	
Large White Fringed Orchid	Platanthera blephariglottis var.	G4G5T3T4	S1	
Large-leaved Grass-of-Parnassus	Parnassia grandifolia	G3	S1	
Le Conte's Thistle	Cirsium lecontei	G2G3	S2	
Leggett's Pinweed	Lechea pulchella	G5	S1S2	
Limewater Brookweed	Samolus ebracteatus	G4G5	S1	
Lindheimer's Beebalm	Monarda lindheimeri	G4	S1	
Little Floatingheart	Nymphoides cordata	G5	SH	
Littleleaf Milkwort	Polygala brevifolia	G4G5	S1	
Log Fern	Dryopteris celsa	G4	S1	
Long-horned Habenaria	Habenaria quinqueseta	G4G5	S1	
Longleaved Wild-buckwheat	Eriogonum longifolium	G4	S2	
Long-sepaled False Dragon Head	Physostegia longisepala	G2G3	S2S3	
Loose-flowered Water-milfoil	Myriophyllum laxum	G3	S1	
Louisiana Bluestar	Amsonia ludoviciana	G3	S3	
Louisiana Quillwort	Isoetes louisianensis	G2G3	S2	Endangered
Louisiana Squarehead	Tetragonotheca ludoviciana	G4	S3	
Low Erythrodes	Platythelys querceticola	G3G5	S1	
Low Nut Sedge	Scleria verticillata	G5	S1	
Manatee-grass	Syringodium filiforme	G4	SU	
Many-flowered Grass-pink	Calopogon multiflorus	G2G3	S1	
Many-flowered Wild-buckwheat	Eriogonum multiflorum	G5	S3	
Meadowparsnip	Thaspium chapmanii	GNR	S1	
Mead's Sedge	Carex meadii	G4G5	S3	
Mexican Hat	Ratibida peduncularis	G4G5	S2S3	
Michaux's Milkweed	Asclepias michauxii	G4G5	S2	
Millet Beak Sedge	Rhynchospora miliacea	G5	S2	
Missouri Coneflower	Rudbeckia missouriensis	G4G5	S2	
Mountain Laurel	Kalmia latifolia	G5	S3	
Mullein Foxglove	Dasistoma macrophylla	G4	SH	
Myrtle Holly	Ilex myrtifolia	G5?	S2	
Narrow-fruit Horned Beak Sedge	Rhynchospora inundata	G4?	S1	
Narrowleaf Gumweed	Grindelia lanceolata var. lanceolata	G3G5T3T5	S1	
Narrowleaf Whitetop Aster	Sericocarpus linifolius	G5	S2	
Narrow-leaved Milkweed	Asclepias stenophylla	G4G5	S1	
Narrowleaved Puccoon	Lithospermum incisum	G5	S1	

New York Fern	Thelypteris noveboracensis	G5	S1	
Night-flowering Wild Petunia	Ruellia noctiflora	G2	S1	
Nodding Pogonia	Triphora trianthophora	G3G4	S2	
Northern Burmannia	Burmannia biflora	G4G5	S3	
Northern Prickly-ash	Zanthoxylum americanum	G5	S1	
Northern Red Oak	Quercus rubra	G5	S1S3	
Nuttall's Deathcamas	Zigadenus nuttallii	G5	S1	
Nuttall's Milkvetch	Astragalus nuttallianus	G5	S2S3	
Nuttall's Pondweed	Potamogeton epihydrus	G5	SH	
October-flower	Polygonella polygama	G4	S2	
Odorless Bayberry	Morella inodora	G4	S2	
Oglethorpe's Oak	Quercus oglethorpensis	G3	S1	
Oklahoma Grass-pink	Calopogon oklahomensis	G3	S1	
Oklahoma Plum	Prunus gracilis	G4G5	S2	
One-flowered Broomrape	Orobanche uniflora	G5	S1	
Ozark Chinquapin	Castanea pumila var. ozarkensis	G5T3	S1	
Pale False Foxglove	Agalinis skinneriana	G3G4	S1S2	
Pale Grass-pink	Calopogon pallidus	G4G5	S2	
Pale Umbrella-wort	Mirabilis albida	G5	S2	
Palm-leaf Scurfpea	Pediomelum digitatum	G5	S1	
Panicled Indigobush	Amorpha paniculata	G2G3	S2	
Parrot Pitcher Plant	Sarracenia psittacina	G4	S3	
Perennial Sand Grass	Triplasis americana	G5	S1	
Perfoliate Tinker's-weed	Triosteum perfoliatum	G5	SH	
Pineland Bogbutton	Lachnocaulon digynum	G3	S3	
Pineland Scaly-pink	Stipulicida setacea	G4G5	S1	
Pineland Yellow-eyed-grass	Xyris stricta var. stricta	G4	S2	
Pinewoods Milkweed	Asclepias humistrata	G4G5	SH	
Pink Bog Button	Sclerolepis uniflora	G4	S1	
Pondberry	Lindera melissifolia	G2G3	SH	
Pondspice	Litsea aestivalis	G3?	SR	
Prairie Cord Grass	Spartina pectinata	S2	G5	
Prairie Evening Primrose	Oenothera pilosella ssp. sessilis	G5T2	S1?	
Prairie Fameflower	Phemeranthus rugospermus	G3G4	S1	
Prairie Milkvine	Matelea cynanchoides	G4G5	S1	
Prairie Pleatleaf	Nemastylis geminiflora	G4	S2S3	
Prairie Redroot	Ceanothus herbaceus	G5	S1	
Purple Bluet	Houstonia purpurea var. calycosa	G5T5	S2	
Purple Boneset	Eupatorium purpureum	G5	S1	
Purple Coneflower	Echinacea purpurea	G4	S2	

Purple Milkweed	Asclepias purpurascens	G5?	S1
Purple Pitcher Plant	Sarracenia purpurea	G5	SH
Purple Poppy-mallow	Callirhoe involucrata	G5	SH
Pyramid Magnolia	Magnolia pyramidata	G4	S2
Red Milkweed	Asclepias rubra	G4G5	S3
Reflexed Trillium	Trillium recurvatum	G5	S2
Riverweed	Podostemum ceratophyllum	G5	S1
Rooted Spike Sedge	Eleocharis radicans	G5	S1?
Rosemary Rockrose	Helianthemum rosmarinifolium	G4	S2
Rosinweed Sunflower	Helianthus silphioides	G4	S3S4
Rough-hair Witch Grass	Dichanthelium strigosum var. leucoblepharis	G5T3T5	SH
Rough-hair Witchgrass	Dichanthelium strigosum var. glabrescens	G5T4T5	S1
Roundleaf Scurfpea	Pediomelum rhombifolium	G5	S2S3
Sabine Coneflower	Rudbeckia scabrifolia	G3G4	S3
San Saba Pinweed	Lechea san-sabeana	G4	S1
Sand Dune Spurge	Chamaesyce bombensis	G4G5	S1
Sand Hickory	Carya pallida	G5	S2
Sand Rose-gentian	Sabatia arenicola	G3G5	S1
Sand Spikemoss	Selaginella arenicola ssp. riddellii	G4T4	S3
Sandhills Scorpionweed	Phacelia strictiflora	G5	S2
Sarvis Holly	Ilex amelanchier	G4	S2
Savanna Beak Sedge	Rhynchospora debilis	G4?	S3
Saw Palmetto	Serenoa repens	G4G5	S1
Scalloped Milkwort	Polygala crenata	G4?	S2
Scarlet Catchfly	Silene subciliata	G3	S2
Scarlet Indian -paintbrush	Castilleja coccinea	G5	SH
Scarlet Oak	Quercus coccinea	G5	S2S3
Sea Oats	Uniola paniculata	G5	S2
Sessile-leaf Bellwort	Uvularia sessilifolia	G5	S2
Shadow-witch Orchid	Ponthieva racemosa	G4G5	S2
Shoal-grass	Halodule wrightii	G5	S1S2
Short-beard Plumegrass	Saccharum brevibarbe var. brevibarbe	G3G5	S1
Shortleaf Sneezeweed	Helenium brevifolium	G4	S1
Southern Shield Woodfern	Dryopteris ludoviciana	G4	S2
Sicklepod	Arabis canadensis	G5	S1
Sideoats Grama	Bouteloua curtipendula	G5	S1
Silky Camellia	Stewartia malacodendron	G4	S2S3
Silky Prairie-clover	Dalea villosa var. grisea	G5T4	S2
Silver Croton	Croton argyranthemus	G5	S2

Silver False Spleenwort	Deparia acrostichoides	G5	S2
Silveus Dropseed	Sporobolus silveanus	G4	S2
Single-head Pussytoes	Antennaria solitaria	G5	S2
Sink-hole Fern	Blechnum occidentale	G5	SH
Slender Gayfeather	Liatris tenuis	G3	S1
Slender Heliotrope	Heliotropium tenellum	G5	S2
Slim Spikerush	Eleocharis elongata	G5?	S3
Slimspike Prairie-clover	Dalea phleoides	G4	S1
Small Palafoxia	Palafoxia callosa	G4G5	SH
Small-flower Flameflower	Phemeranthus parviflorus	G5	S3
Small-fruit Seedbox	Ludwigia microcarpa	G5	S1
Small's Beak Sedge	Rhynchospora globularis var. pinetorum	G5?T3?	S1
Small's Yellow-eyed-grass	Xyris smalliana	G5	S1
Small-toothed Caric Sedge	Carex microdonta	G4	S3
Smooth Twistflower	Streptanthus hyacinthoides	G4	S2
Smooth Scorpionweed	Phacelia glabra	G4	S2
Snow Melanthera	Melanthera nivea	G5	S2
Solomon's-plume	Maianthemum racemosum ssp.	G5T5	SH
Southern Hairgrass	racemosum Muhlenbergia capillaris var. filipes	G5T5?	S1
Southern Hairy Woodrush	Luzula acuminata var. carolinae	G5T4T5	S1
Southern Horse-balm	Collinsonia serotina	G3G4	S1
Southern Lady's-slipper	Cypripedium kentuckiense	G3	S1
Southern Red Lily	Lilium catesbaei	G4	S1
Southern Thimbleweed	Anemone berlandieri	G4?	S2
Southwestern Bedstraw	Galium virgatum	G4G5	S2
Soxman's Milkvetch	Astragalus soxmaniorum	G3	S2
Spoonleaf Sundew	Drosera intermedia	G5	S2
Sprawling Hoary-pea	Tephrosia hispidula	G4G5	S2?
Spreading Beak Sedge	Rhynchospora divergens	G4	S1
Spreading Bladderpod	Lesquerella gracilis	G5	SH
Spreading Pogonia	Cleistes bifaria	G4?	S1
Spreading Pygmyleaf	Loeflingia squarrosa	G5	S1
Spring Hill Flax	Linum macrocarpum	G2	S1
Square-stem Monkeyflower	Mimulus ringens	G5	S2
Staggerbush	Lyonia mariana	G5	S1
Staghorn Clubmoss	Lycopodiella cernua var. cernua	G5T5	S2
Starry Campion	Silene stellata	G5	S2
Stiff Tickseed	Coreopsis palmata	G5	S2
Summer Farewell	Dalea pinnata	G5	S1
Swamp Milkweed	Asclepias incarnata	G5	S2

Swamp Thistle	Cirsium muticum	G5	SU
Swamp-forest Beak Sedge	Rhynchospora decurrens	G3G4	SH
Tall Bellflower	Campanulastrum americanum	G5	S1
Texas Grama	Bouteloua rigidiseta	G5	S1
Texas Palafoxia	Palafoxia texana var. ambigua	G3G5TNR	S1
Texas Ragwort	Senecio ampullaceus	G4	S1S2
Texas Saxifrage	Saxifraga texana	G4	S1
Texas Screwstem	Bartonia texana	G2	S1
Texas Sunnybell	Schoenolirion wrightii	G3	S2
Texas Trillium	Trillium texanum	G2	S1
Texas Yellowstar	Lindheimera texana	G5	S1
Thread-stem False Foxglove	Agalinis filicaulis	G3G4	S2
Three-flowered Hawthorn	Crataegus triflora	G2G3	S1
Three-lobed Coneflower	Rudbeckia triloba	G5	S3
Threeway Sedge	Dulichium arundinaceum	G5	S2
Thymeleaf Pinweed	Lechea minor	G5	S2
Tracy's Beak Sedge	Rhynchospora tracyi	G4	S1
Tracy's Sundew	Drosera tracyi	G3G4	SH
Tumble Grass	Schedonnardus paniculatus	G5	S1
Turkey Oak	Quercus laevis	G5	S1
Turk's-Cap Lily	Lilium superbum	G5	S1
Turtle-grass	Thalassia testudinum	G4G5	S2?
Tussock Sedge	Carex stricta	G5	SH
Upland Swamp Privet	Forestiera ligustrina	G4G5	S3
Viperina	Zornia bracteata	G5?	S2
Virginia Anemone	Anemone virginiana	G5	S1
Virginia saxifrage	Saxifraga virginiensis	G5	SH
Virginia Strawberry	Fragaria virginiana	G5	S1
Wahoo	Euonymus atropurpureus	G5	S1
Wand Blackroot	Pterocaulon virgatum	G5	S3
Water-purslane	Didiplis diandra	G5	S2?
Waxyleaf Meadowrue	Thalictrum revolutum	G5	S1
Wedgeleaf Prairie-clover	Dalea emarginata	G5	S2
Wedgeleaf Whitlow-grass	Draba cuneifolia	G5	S1
Western Horse-nettle	Solanum dimidiatum	G5	S2S3
Western Umbrella Sedge	Fuirena simplex var. aristulata	G5T4	S1
White Baneberry	Actaea pachypoda	G5	S2
White Trout-lily	Erythronium albidum	G5	S2
Whiteleaf Leatherflower	Clematis glaucophylla	G4?	S1
Wild Coco Orchid	Pteroglossaspis ecristata	G2G3	S2

Wild Crane's-bill G5 S1Geranium maculatum Willdenow's Maiden Fern G5? S1 Thelypteris interrupta Winged Seedbox Ludwigia alata G3G5 S1 Wiry Witch Grass G5 S2 Panicum flexile Wolf's Spike Sedge G3G5 S3 Eleocharis wolfii Woodland Bluegrass G5 S1 Poa sylvestris Woolly Honeysweet Tidestromia lanuginosa G5 S1 G5 S2 Woolly Plantain Plantago patagonica Yellow Butterwort Pinguicula lutea G4G5 S2 Yellow Fringeless Orchid G3G4 S3 Platanthera integra Yellow Pimpernel G5 S2 Taenidia integerrima Yellow Water-crowfoot G5 S1 Ranunculus flabellaris Yellowleaf Tinker's-weed G5 S2 Triosteum angustifolium Yellowroot Xanthorhiza simplicissima G5 S1 Yellow-wood Cladrastis kentukea G4 S1 Zigzag Goldenrod Solidago flexicaulis G5 S1